

---

**gnssrefl**

**Kristine M. Larson and GNSS-IR community**

**Aug 28, 2023**



## CONTENTS:

<b>1</b>	<b>Installation</b>	<b>3</b>
<b>2</b>	<b>Understanding</b>	<b>7</b>
<b>3</b>	<b>Files, Formats, Frequencies</b>	<b>27</b>
<b>4</b>	<b>Quick Links to the Code</b>	<b>39</b>
<b>5</b>	<b>Use Cases</b>	<b>41</b>
<b>6</b>	<b>Community</b>	<b>43</b>
<b>7</b>	<b>2023 GNSS-IR Short Course</b>	<b>45</b>
<b>8</b>	<b>What is a good GNSS Reflections Site?</b>	<b>47</b>
<b>9</b>	<b>API documentation</b>	<b>51</b>
	<b>Python Module Index</b>	<b>185</b>
	<b>Index</b>	<b>187</b>



**Date:** Aug 28, 2023

**gnssrefl** is an open source python-based software package for GNSS interferometric reflectometry (GNSS-IR).



## INSTALLATION

You can access this package via Jupyter notebooks, Docker containers, or traditional github/pypi package installation.

### 1.1 Jupyter Notebooks

[Install Instructions](#)

### 1.2 Docker Container

[Install Instructions](#)

### 1.3 Local Python Install

**YOU MUST BE RUNNING python version 3.9 or lower.**

For installation with github/pypi, the setup requires a few system dependencies: gcc and gfortran. **If you are using linux** then simply type

```
apt-get install -y gcc
```

and

```
apt-get install -y gfortran
```

in your terminal (or yum install -y gcc-gfortran).

**If you are using a MacOS** then you will need to install xcode. First, in your terminal, check first to see if you already have it:

```
xcode-select -p
```

If it is installed, it should return a path. If it is not installed then run

```
xcode-select --install
```

This should install gcc. You can check if you have gcc by typing

```
gcc --version
```

You can check to see if you have gfortran by typing

```
gfortran --version
```

If you do not have gfortran, then you can use homebrew to install (brew install gfortran).

### 1.3.1 Environment Variables

You should define three environment variables:

- EXE = where various executables will live. These are mostly related to manipulating RINEX files.
- REFL\_CODE = where the reflection code inputs (SNR files and instructions) and outputs (RH) will be stored (see below). Both snr files and results will be saved here in year subdirectories.
- ORBITS = where the GPS/GNSS orbits will be stored. They will be listed under directories by year and sp3 or nav depending on the orbit format. If you prefer, ORBITS and REFL\_CODE can be pointing to the same directory.

If you are running in a bash environment, you should save these environment variables in the .bashrc file that is run whenever you log on.

If you don't define these environment variables, the code *should* assume your local working directory (where you installed the code) is where you want everything to be (to be honest, I have not tested this in a while). The orbits, SNR files, and periodogram results are stored in directories in year, followed by type, i.e. snr, results, sp3, nav, and then by station name.

### 1.3.2 Direct Python Install

If you are using the version from gitHub:

- You may want to install the python3-venv package apt-get install python3-venv
- apt-get install git
- git clone <https://github.com/kristinemlarson/gnssrefl>
- cd into that directory, set up a virtual environment, a la python3 -m venv env
- activate your virtual environment source env/bin/activate
- pip install wheel (we are working to remove this step)
- pip install .
- from what I understand, you should be able to use pip3 instead of pip
- so please read below or type install.exe -h

### 1.3.3 PyPi Install

- make a directory, cd into that directory, set up a virtual environment, a la python3 -m venv env
- activate the virtual environment, source env/bin/activate
- pip install wheel (we are working to remove this step)
- pip install gnssrefl
- from what I understand, you should be able to use pip3 instead of pip
- Please read below or type install.exe -h



### 1.3.4 Non-Python Code

installexe should download and install two key utilities used in the GNSS community: CRX2RNX and gfzrnrx. It currently works for linux, macos and mac-newchip options. If you are using docker or Jupyter notebooks **you do not need to run this**.

We no longer encourage people to use **teqc** as it is not supported by EarthScope/UNAVCO. We try to install it in case you would like to use it on old files.

### 1.3.5 Homework 0: Test installation.

For some of the shortcourses, we compiled a **Homework 0** that walks a new user through a few simple tests for validating successful gnssrefl installation.



## UNDERSTANDING

### 2.1 Overview

**gnssrefl** is an open source/python version of my GNSS interferometric reflectometry (GNSS-IR) code.

*If you would like to try out reflectometry without installing the code*

I recommend you use [the GNSS-IR web app](#). It can show you representative results in less than 10 seconds. There are also some [examples](#).

### 2.2 Goals

The goal of the **gnssrefl** python repository is to help you compute (and evaluate) GNSS-based reflectometry parameters using geodetic data. This method is often called GNSS-IR, or GNSS Interferometric Reflectometry. There are three main modules:

- **rinex2snr** translates RINEX files into SNR files needed for analysis.
- **quickLook** gives you a quick (visual) assessment of SNR file without dealing with the details associated with **gnssir**. It is not meant to be used for routine analysis. It also helps you pick an appropriate azimuth mask and quality control settings.
- **gnssir** computes reflector heights (RH) from SNR files.

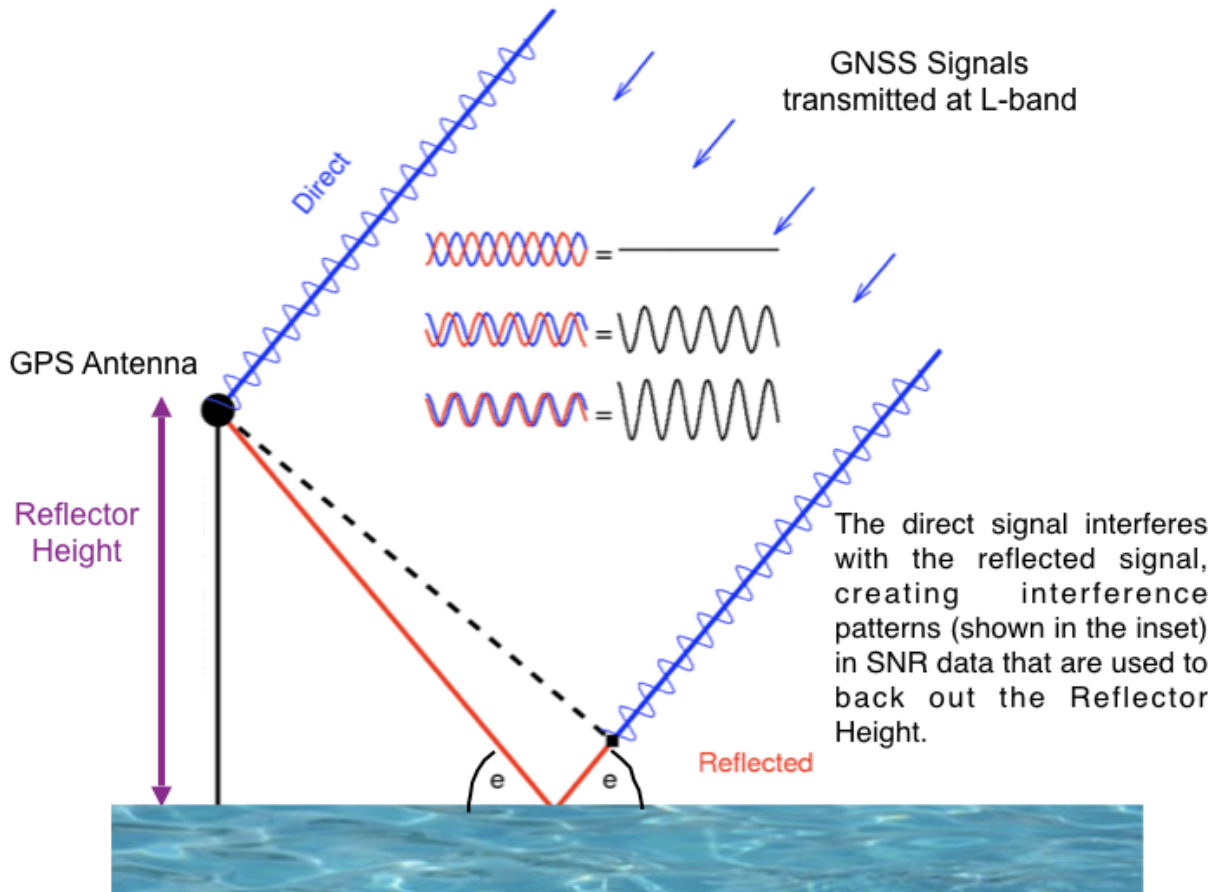
There are also various [utilities](#) you might find to be useful. If you are unsure about why various restrictions are being applied, it is really useful to read [Roesler and Larson \(2018\)](#) or similar. You can also watch some background videos on GNSS-IR at [youtube](#).

### 2.3 Philosophy

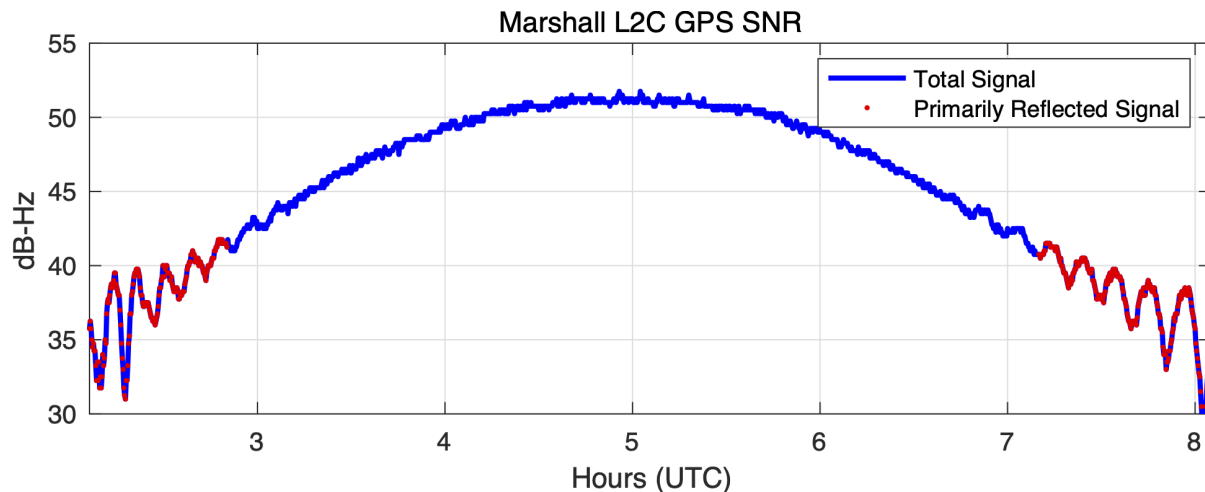
In geodesy, you don't really need to know much about what you are doing to calculate a reasonably precise position from GPS data. That's just the way it is. (Note: that is also thanks to the hard work of the geodesists that wrote the computer codes). For GPS/GNSS reflections, you need to know a little bit more - like what are you trying to do? Are you trying to measure water levels? Then you need to know where the water is! (with respect to your antenna, i.e. which azimuths are good and which are bad). Another application of this code is to measure snow accumulation. If you have a bunch of obstructions near your antenna, you are responsible for knowing not to use that region. If your antenna is 10 meters above the reflection area, and the software default only computes answers up to 6 meters, the code will not tell you anything useful. It is up to you to know what is best for the site and modify the inputs accordingly. I encourage you to get to know your site. If it belongs to you, look at photographs. If you can't find photographs, use Google Earth. You can also try using my [google maps web app interface](#).

## 2.4 Reflected Signal Geometry

To summarize, direct (blue) and reflected (red) GNSS signals interfere and create an interference pattern that can be observed in GNSS Signal to Noise Ratio (SNR) data as a satellite rises or sets. The frequency of this interference pattern is directly related to the height of the GNSS antenna phase center above the reflecting surface, or reflector height RH (purple). *The primary goal of this software is to measure RH.* This parameter is directly related to changes in snow height and water levels below a GNSS antenna. This is why GNSS-IR can be used as a snow sensor and tide gauge. GNSS-IR can also be used to measure soil moisture, but the code to estimate soil moisture is not as strongly related to RH as snow and water. We will be posting the code you need to measure soil moisture later in the year.

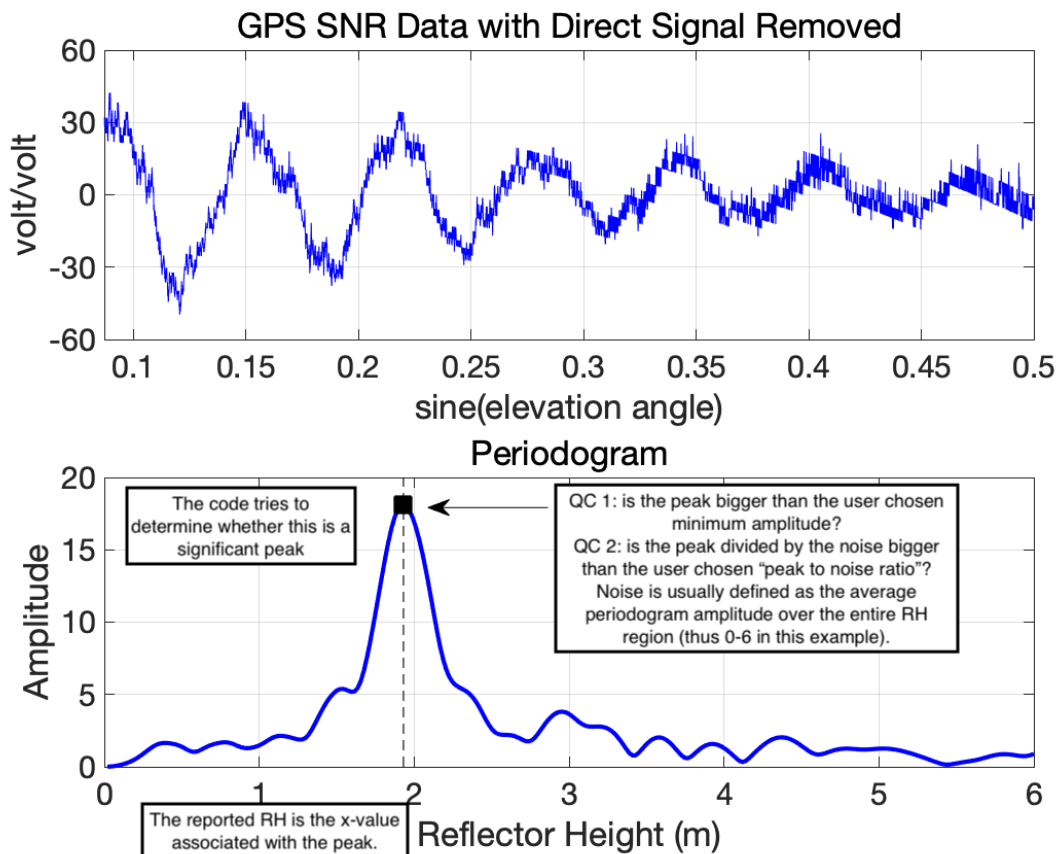


This code is meant to be used with Signal to Noise Ratio (SNR) data. This is a SNR sample for a site in the northern hemisphere (Colorado) and a single GPS satellite. The SNR data are plotted with respect to time - however, we have also highlighted in red the data where elevation angles are less than 25 degrees. These are the data used in GNSS Interferometric Reflectometry GNSS-IR. You can also see that there is an overall smooth polynomial signature in the SNR data. This represents the dual effects of the satellite power transmission level and the antenna gain pattern. We aren't interested in that so we will be removing it with a low order polynomial (and we will convert to linear units on y-axis). After the direct signal polynomial is removed, we will concentrate on the *rising* and *setting* satellite arcs. These are shown in red.



For a more dynamic example, look at these SNR data from Kachemak Bay

Once the direct signal is removed (and units changed), you will have a dataset as shown below. The x-axis is now in sine(elevation angle) instead of time, as this is the easiest way to analyze the spectral characteristics of the data. Below the SNR data is the periodogram associated with it. This periodogram is what allows us to estimate the reflector height of the antenna.



In a nutshell, that is what this code does - it tries to find the rising and setting arcs for all GNSS satellites in a datafile, computes periodograms to find the dominant frequencies which can be related to reflector heights, and ultimately defines environmental characteristics from them.

There are three big issues :

1. You need to make sure that dominant frequency is meaningful (**Quality Control**).
2. You need to make sure that the reflected signals are actually coming from where you want them (**Reflection Zones**)
3. Your receiver must be collecting data at sufficient rate so that your GNSS-IR results are not violating the Nyquist frequency (**Nyquist**).

## 2.5 Quality Control

This code uses a Lomb Scargle periodogram. This type of periodogram allows the input data to be sampled at uneven periods. The primary inputs are

- how precise (in reflector height units) do you want the periodogram calculated at?
- how far (in reflector height units) do you want the periodogram calculated for?

In other words, how densely sampled on the x-axis will your periodogram be and how far along the x-axis will it be? The first parameter should not set to something that makes no sense (i.e. so small the code takes forever to run). In this code the second parameter is the max reflector height (h2). The minimum reflector height is always zero, and then the values lower than the minimum reflector height (h1) are thrown out.

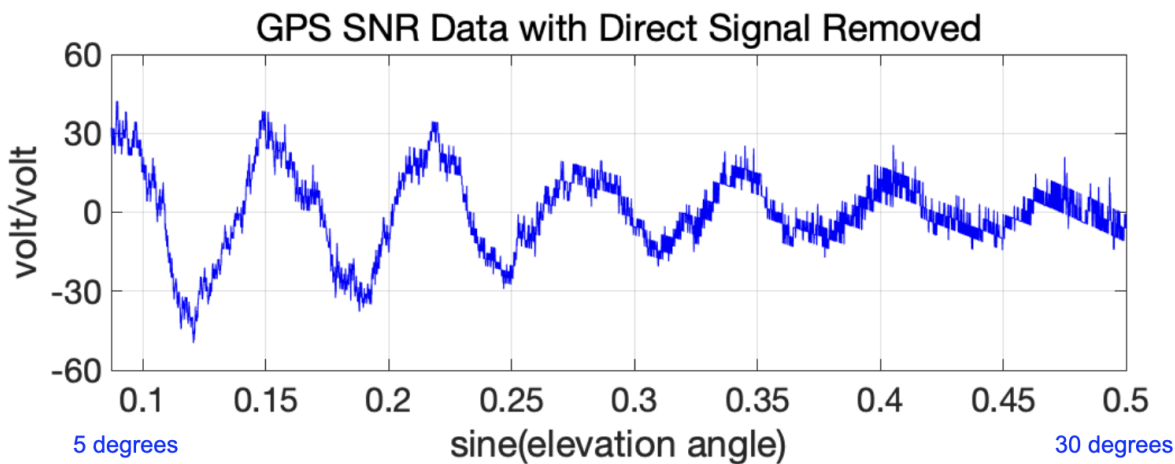
It is easy to compute a periodogram and pick the maximum value so as to find the reflector height. It is more difficult to determine whether it is one you should trust.



- is the peak larger than a user-defined value (amplitude of the dominant peak in your periodogram)
- is the peak divided by a “noise” metric larger than a user-defined value. This noise metric is defined over a user defined reflector height region. (peak2noise).
- is the data arc sufficiently “long” (ediff)

The amplitude and peak2noise ratio are influenced by choices you make, i.e. the elevation angle limits and the noise region used to compute peak2 noise. And they are also influenced by the kind of experiment you do and receiver you use.

Some examples follow:

Here we show a SNR series - outlining two different elevation angle regions in colors.



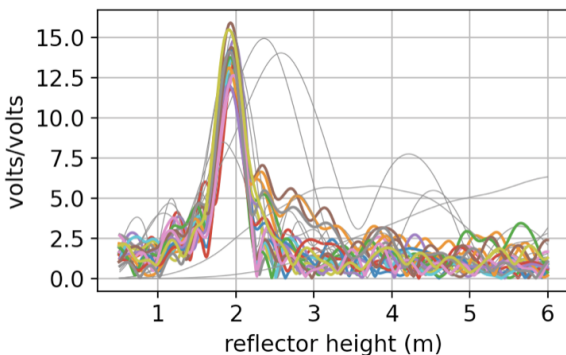
A spectral peak computed for  
 this region will be smaller  
 than the spectral peak using  
 this region

Kristine M. Larson, 2023 GNSS-IR Short Course

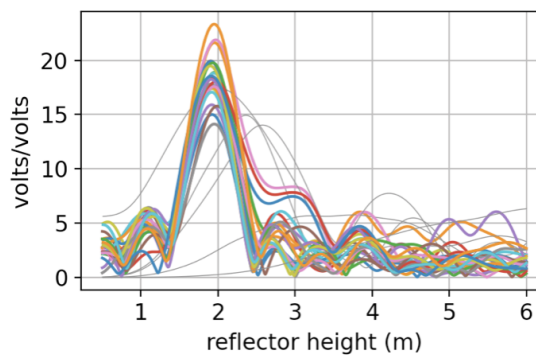
We should expect that the periodograms will look different for these two regions and they are. The peak amplitudes are larger when you only use the lower elevation angle data. But the periodograms are wider (why?).

## Example periodograms for SNR data

Using elevation angles 5-25 degrees

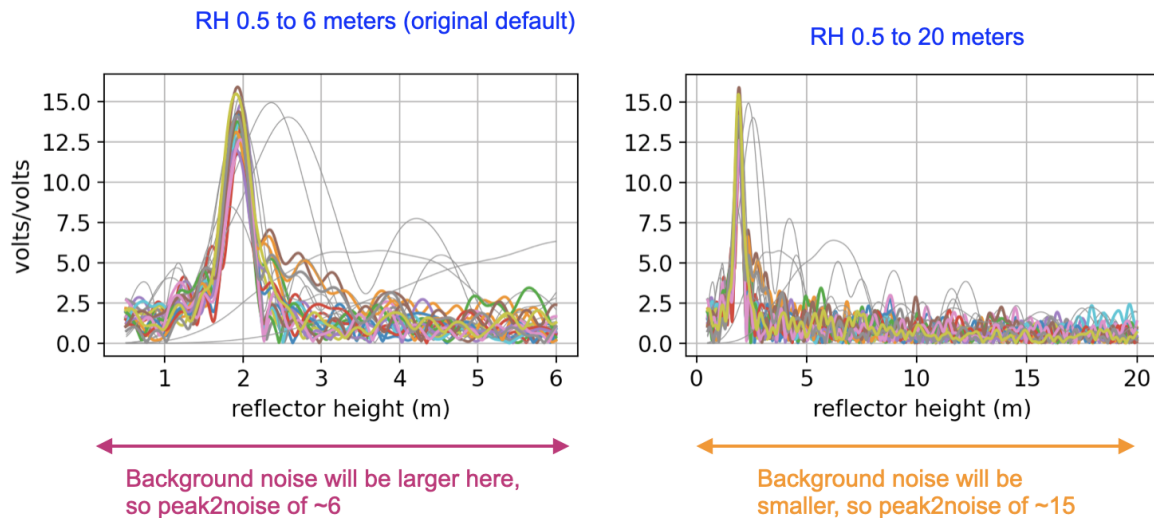


Using elevation angles 5-15 degrees



Peak2noise depends on the noise region. In quickLook it uses the same RH limits for noise as for computing the periodogram. You can easily see that if you said you wanted all H values below 20 meters, the noise region is much much larger, which means the peak value divided by the noise values will be much much bigger.

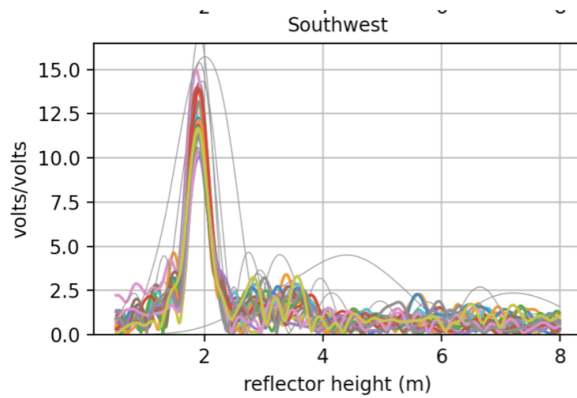
## Peak to Noise Ratio



This is an example where two different stations with different surfaces are shown. The peak amplitudes of the periodograms are different. This simply means that the ice has a different dielectric constant than soil. You can verify this using the Nievinski simulator.

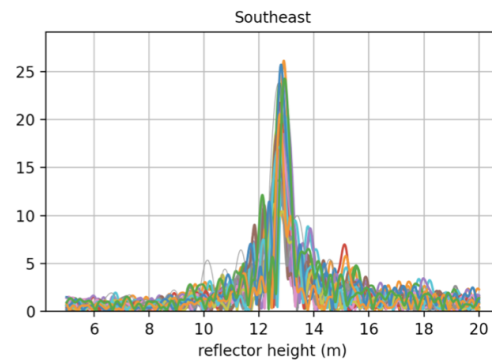


## Peak amplitudes depend on the surface



here the x-axis tells you the reflector height value is ~1.9 meters.  
The different colors are different satellites

PBO H2O site - bare soil

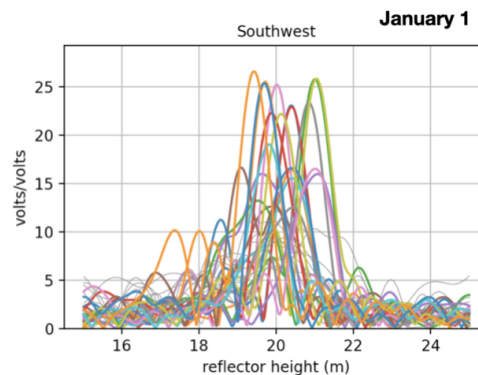
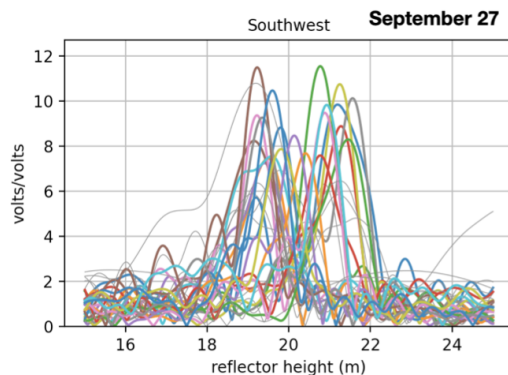


in this case the antenna is 13 meters  
above the Greenland ice sheet

ice sheet

Here is an example where the same station is used in both periodograms - but the surface itself changed.

## How is September in northern Greenland different than January?



These are for a site that measures water reflections in Thule Greenland. Why are the peaks at different x-axis values?

In addition to amplitude and peak2noise, the code uses a quality control parameter called **ediff**. to test whether the data arc is sufficiently “long” in an elevation angle sense. **ediff** has units of degrees. If you set your desired elevation angle limits to 5 and 20 degrees, and **ediff** was 2, which is the default, then the code will require all arcs to track from at least 7 degrees and go up to 18 degrees. If you had a very short elevation angle range, i.e. 5-10 degrees, you might want to make that a little stricter, minimum of 6 and at least go up to 9 degrees, so an **ediff** of 1. If you don’t want to enforce this, just set it to something big. But you can’t turn off all quality control. Since the amplitude can be influenced by the kind of receiver you are using, if you aren’t sure what a good value would be, you can set that to zero. And you can use **quickLook** to get an idea of what it should be.

One more warning: if you tell the code that you want to use elevation angles of 5 to 25 degrees and it turns out that your receiver was using an elevation mask of 10 degrees, you will almost certainly end up with no useful results. Why? Because the best you will do is have a min elevation angle of 10 degrees, and the code will expect them to start at 7 degrees (i.e.  $5 + 2$ ). Some cryosphere community members use 7 degree masks on their receivers for no reason that I can understand - so that situation would also end up with a lot of arcs thrown out.

Another way of thinking about how long an arc is measured in time units. The parameter is called `delTmax` in the code and is defined in minutes. The default is very long - 75 minutes - as this code is meant to be useable for soil moisture, snow, and tides. This will get you into trouble if you are measuring tides and the tide rates of change are large. In those cases, you might wish to reduce `delTmax`. See [Grauerort](#) for an example of this problem.

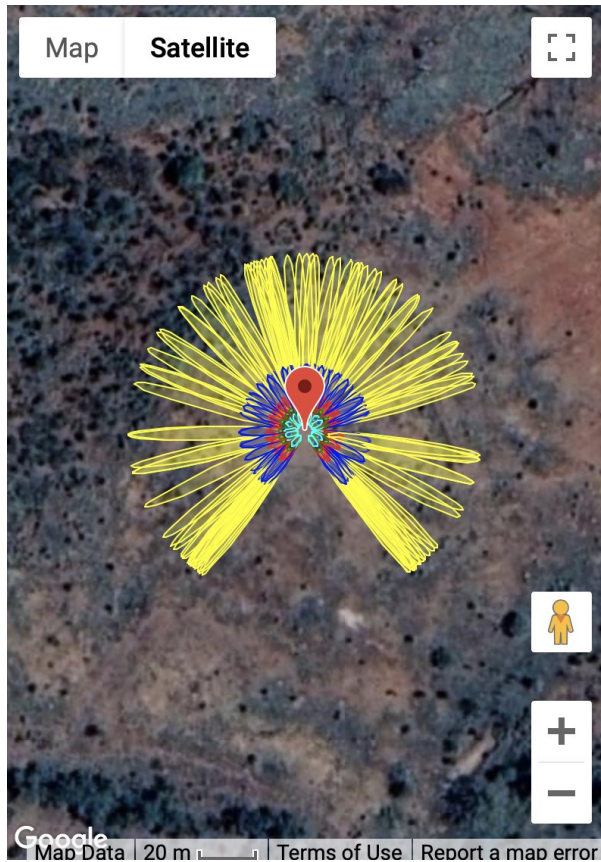
Even though we analyze the data as a function of sine of elevation angle, each satellite arc is associated with a specific time period. The code keeps track of that and reports it in the final answers. Each track is associated with an azimuth. In the initial versions of the code this was the average azimuth for all the data in your track. From version 1.4.5 and on, it is the azimuth of the lowest elevation angle in your arc.

## 2.6 Reflection Zones

What do these satellite reflection zones look like? Below are photographs and [reflection zone maps](#) for two standard GNSS-IR sites, one in the northern hemisphere and one in the southern hemisphere.

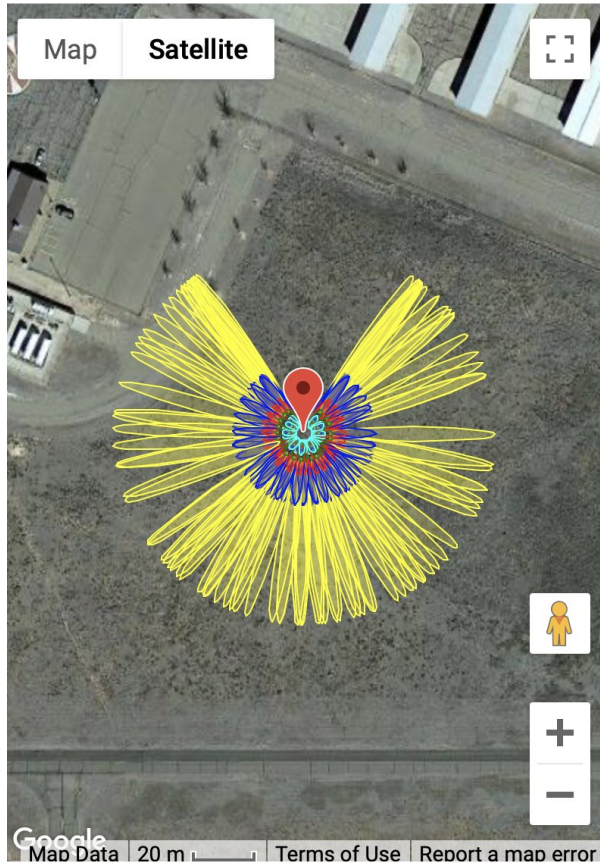
### Mitchell, Queensland, Australia





**Portales, New Mexico, USA**

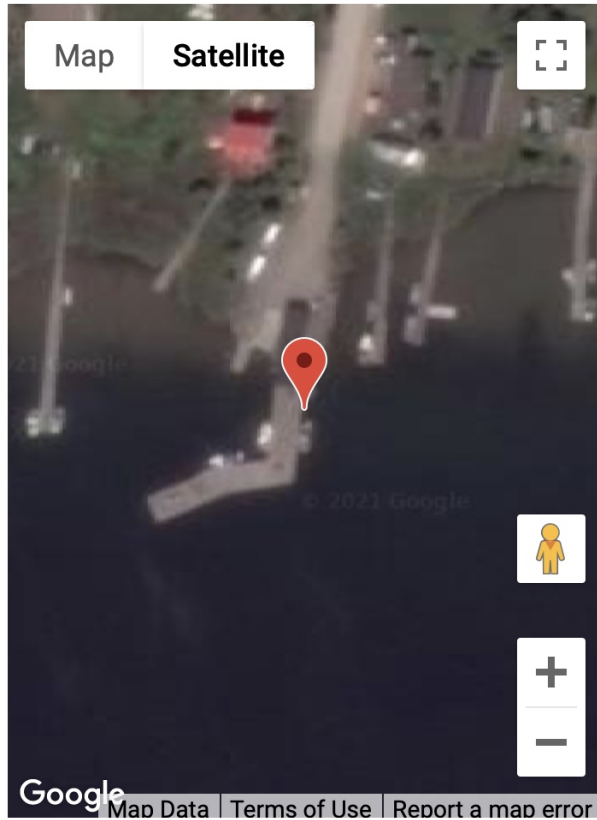




Each one of the yellow/blue/red/green/cyan clusters represents the reflection zone for a single rising or setting GPS satellite arc. The colors represent different elevation angles - so yellow is lowest (5 degrees), blue (10 degrees) and so on. The missing satellite signals in the north (for Portales New Mexico) and south (for Mitchell, Australia) are the result of the GPS satellite inclination angle and the station latitudes. The length of the ellipses depends on the height of the antenna above the surface - so a height of 2 meters gives an ellipse that is smaller than one that is 10 meters. In this case we used 2 meters for both sites - and these are pretty simple GNSS-IR sites. The surfaces below the GPS antennas are fairly smooth soil and that will generate coherent reflections. In general, you can use all azimuths at these sites.

Now let's look at a more complex case, station ross on Lake Superior. Here the goal is to measure water level. The map image (panel A) makes it clear that unlike Mitchell and Portales, we cannot use all azimuths to measure the lake. To understand our reflection zones, we need to know the approximate lake level. That is a bit tricky to know, but the photograph (panel B) suggests it is more than the 2 meters we used at Portales - but not too tall. We will try 4 meters and then check later to make sure that was a good assumption.





A. Google Map of station ROSS



B. Photograph of station ROSS



C. Reflection zones for GPS satellites at elevation angles of 5-25 degrees for a reflector height of 4 meters.



D. Reflection zones for GPS satellites at elevation angles of 5-15 degrees for a reflector height of 4 meters.

Again using the reflection zone web app, we can plot up the appropriate reflection zones for various options. Since

ross has been around a long time, <http://gnss-reflections.org> has its coordinates in a database. You can just plug in ross for the station name and leave latitude/longitude/height blank. You *do* need to plug in a RH of 4 since mean sea level would not be an appropriate reflector height value for this case.

Start out with an azimuth range of 90 to 180 degrees. Using 5-25 degree elevation angles (panel C) looks like it won't quite work - and going all the way to 180 degrees in azimuth also looks it will be problematic. Panel D shows a smaller elevation angle range (5-15) and cuts off azimuths at 160. These choices appear to be better than those from Panel C. It is also worth noting that the GPS antenna has been attached to a pier - and *boats dock at piers*. You might very well see outliers at this site when a boat is docked at the pier.

Note: we now have a [refl\\_zones](#) tool in the gnssrefl package.

Once you have the code set up, it is important that you check the quality of data. This will also allow you to check on your assumptions, such as the appropriate azimuth and elevation angle mask and reflector height range. This is the main reason quickLook was developed.

## 2.7 Nyquist

Please see the [Roesler and Larson paper](#) for a discussion of Nyquist. I have ported the Matlab code provided in that paper to gnssrefl

## 2.8 quickLook

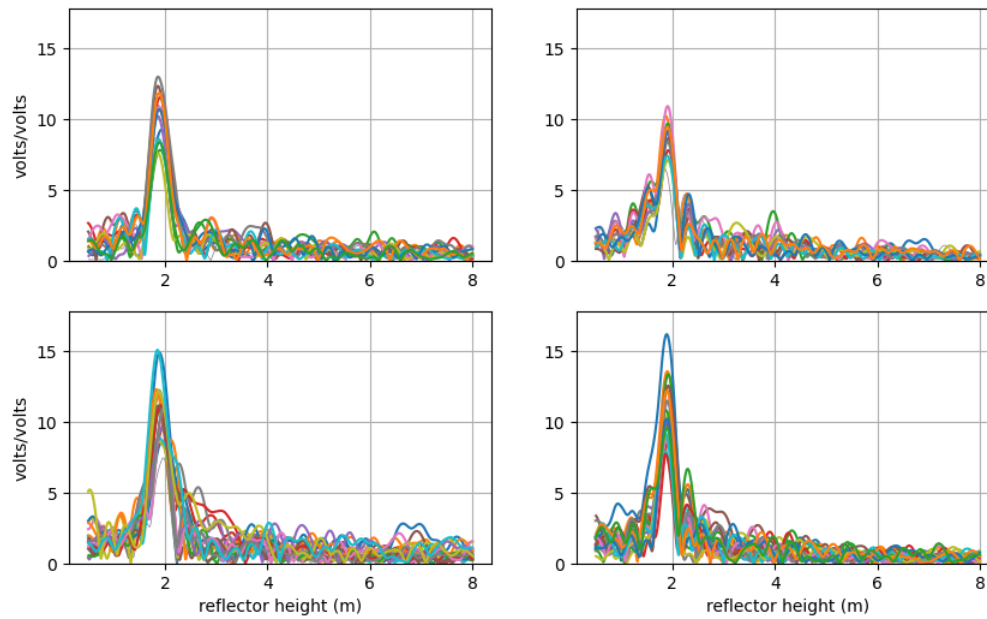
quickLook is meant to provide the user with a visual sense of the data at a given site. It has stored defaults that work for stations with reflectors that are lower than 8 meters. [You can change those defaults on the command line.](#)

### Example from Boulder

quickLook p041 2020 132

That command will produce this periodogram summary :

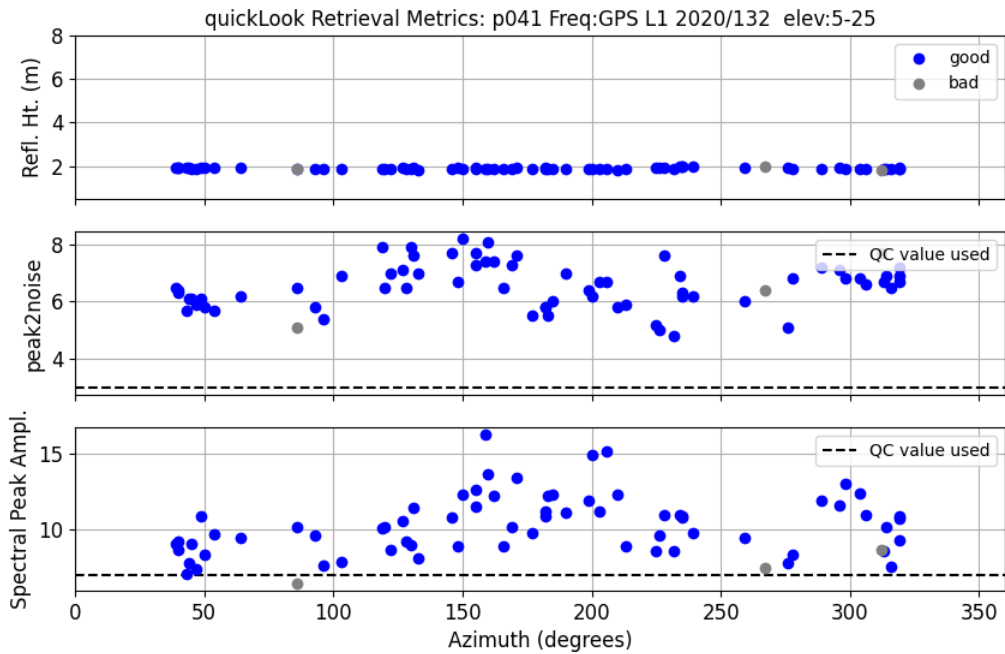
GNSS-IR: P041 Freq:GPS L1 Year/DOY:2020,132 elev: 5-25



By default, these are L1 data only. Note that the x-axis does not go beyond 6 meters. This is because you have used the defaults. Furthermore, note that results on the x-axis begin at 0.5 meters. Since you are not able to resolve very small reflector heights with this method, this region is not allowed. These periodograms give you a sense of whether there is a planar reflector below your antenna. The fact that the peaks in the periodograms bunch up around 2 meters means that at this site the antenna phase center is ~ 2 meters above the ground. The colors change as you try different satellites. If the data are plotted in gray that means you have a failed reflection. The quadrants are Northwest, Northeast and so on.

quickLook also provides a summary of various quality control metrics:

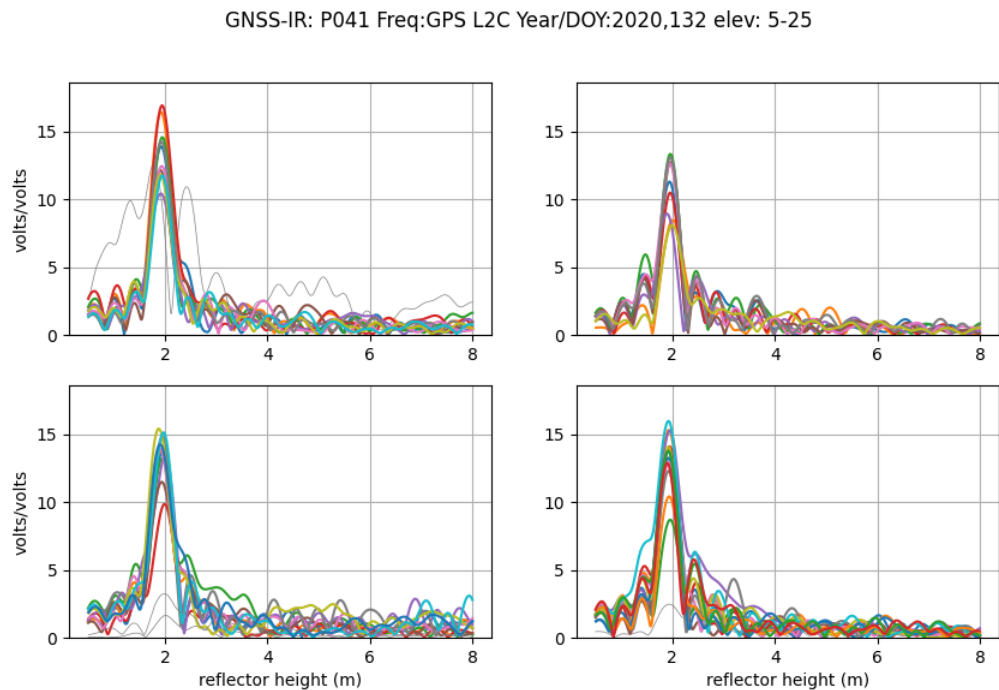




The top plot shows the successful RH retrievals in blue and unsuccessful RH retrievals in gray. In the center panel are the peak to noise ratios. The last plot is the amplitude of the spectral peak. The dashed lines show you what QC metrics quickLook was using. You can control/change these on the command line.

If you want to look at L2C data you just change the frequency on the command line. L2C is designated by frequency 20:

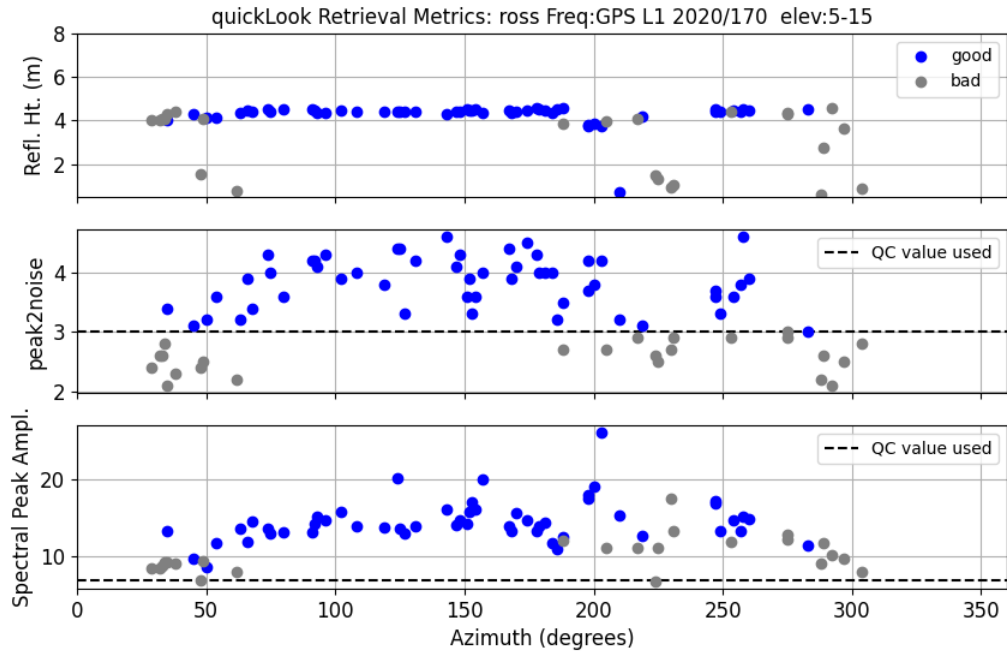
quickLook p041 2020 132 -fr 20



**L2C results are always superior to L1 results. They are also superior to L2P data.** If you have any influence over a GNSS site, please ask the station operators to track modern GPS signals such as L2C and L5 **and** to include it in the archived RINEX file.

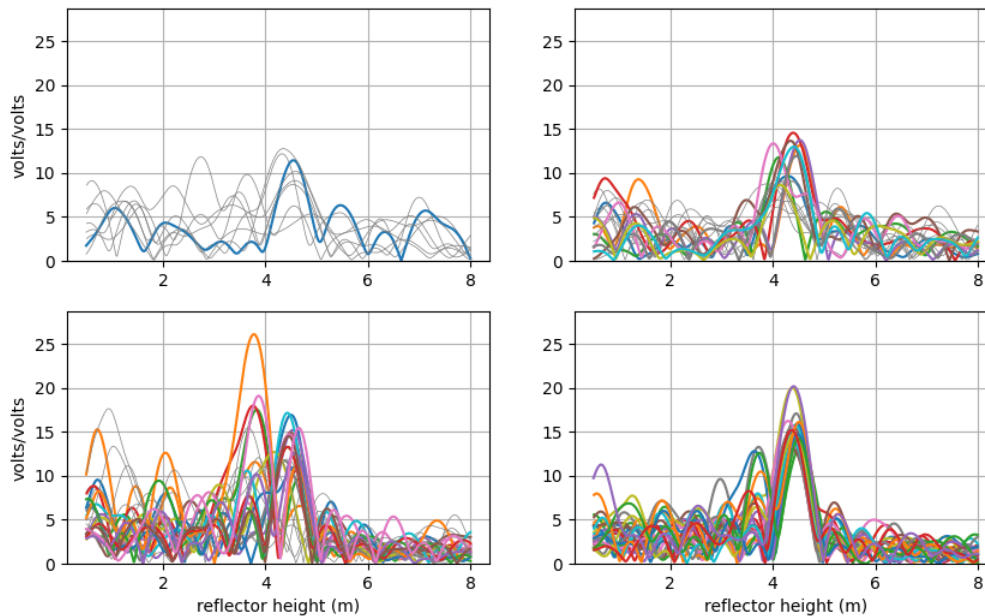
### Example for Lake Superior

quickLook ross 2020 170 -e1 5 -e2 15



The good RH estimates (in blue in the top panel) are telling us that we were right when we assessed reflection zones using 4 meters. We can also see that the best retrievals are in the southeast quadrant (azimuths 90-180 degrees). This is further emphasized in the next panel, that shows the actual periodograms.

GNSS-IR: ROSS Freq:GPS L1 Year/DOY:2020,170 elev: 5-15



Example for a site on an ice sheet

Example for a tall site

Warning: quickLook calculates the minimum observed elevation angle in your file and prints that to the screen so you know what it is. It also uses that as your `emin` value (`e1`) if the default is smaller. It does this so you don't see all arcs as rejected. Let's say your file had a receiver-imposed elevation cutoff of 10 degrees. The default minimum elevation angle in quickLook is 5 degrees. With the default `ediff` value of 2, not a single arc would reach the minimum required value of 7 ( $5 + 2$ ); everything would be rejected. quickLook instead sees that you have a receiver-imposed minimum of 10 and would substitute that for the default `emin`. gnssir does not do this because at that point you are supposed to have chosen a strategy, which is stored in the json file.

`quickLook -screenstats True` provides more information to the screen about why arcs have been rejected.

## 2.9 gnssir

### gnssir\_input

A full listing of the possible inputs and examples for `gnssir_input` can be found [here](#).

Your first task is to define your analysis strategy. We use station p101 as an example. If the station location is in our database:

```
gnssir_input p101
```

If you have your own site, you should use `-lat`, `-lon`, `-height` as inputs.

If you happen to have the Cartesian coordinates (in meters), you can set `-xyz True` and input those instead.

The json file of instructions will be stored in `$REFL_CODE/input/p101.json`.

The default azimuth inputs are from 0 to 360 degrees. You can set your preferred azimuth regions using `-azlist2`. Previously you were required to use multiple azimuth regions, none of which could be larger than 100 degrees. That is no longer required. However, if you do need multiple distinct regions, that is allowed, e.g.

```
gnssir_input p101 -azlist2 0 90 180 270
```

If you wanted all southern quadrants, since these are contiguous, you just need to give the starting and ending azimuth.

```
gnssir_input p101 -azlist2 90 270
```

You should also set the preferred reflector height region (h1 and h2) and elevation angle mask (e1 and e2). Note: the reflector height region should not be too small, as it is also used to set the region for your periodogram. If you use tiny RH constraints, your periodogram will not make any sense and your work will fail the quality control metrics.

### gnssir

gnssir estimates reflector heights. It assumes you have made SNR files and defined an analysis strategy. The minimum inputs are the station name, year, and doy.

```
gnssir p041 2020 150
```

### Additional inputs

Where would the code store the files for this example?

- analysis instructions are stored in \$REFL\_CODE/input/p041.json
- SNR files are stored in \$REFL\_CODE/2020/snr/p041
- Reflector Height (RH) results are stored in \$REFL\_CODE/2020/results/p041/150.txt

For more information about the decisions made in gnssir, set **-screenstats T**

To have plots come to the screen, set **-plt** to T or True.

If you want to try different strategies, make multiple json files with the **-extension** input. Then use the same **-extension** command in gnssir.

This is a snippet of what the result file would look like

```
% gnssrefl, https://github.com/kristinenlarsen
% Phase Center corrections have NOT been applied
% year, doy, RH, sat, UTctime, Azim, Amp, emin0, emax0, Numbof, freq, rise, EdotF, PkNoise, DelT, MJD, refr-appl
% (1) (2) (3) (4) (5) (6) (7) (8) (9) (10) (11) (12) (13) (14) (15) (16) (17)
% m hrs deg v/v deg deg values hrs min 1 is yes
2020 151 1.925 1 14.952 120.40 7.90 5.14 24.95 260 1 1 0.84517 5.59 64.75 58999.622998 1
2020 151 1.995 1 9.410 225.31 6.51 5.18 24.93 236 1 -1 -0.75974 3.91 58.75 58999.392095 1
2020 151 1.930 1 5.717 319.30 7.74 5.16 24.91 207 1 1 0.67554 5.15 51.50 58999.238194 1
2020 151 1.880 2 18.277 199.81 10.58 5.22 24.94 182 1 1 0.58884 5.58 45.25 58999.761539 1
2020 151 1.920 3 12.002 190.39 7.44 5.16 24.94 198 1 -1 -0.63144 4.68 49.25 58999.500081 1
2020 151 1.910 3 7.115 306.63 7.21 5.19 24.97 216 1 1 0.69272 4.59 53.75 58999.296435 1
2020 151 1.892 4 14.154 160.30 10.03 5.14 24.99 187 1 -1 -0.59952 6.32 46.50 58999.589757 1
2020 151 1.970 5 1.456 54.56 7.63 5.21 24.94 218 1 -1 -0.70039 4.20 54.25 58999.060671 1
2020 151 1.950 5 20.506 171.31 10.14 5.17 24.97 198 1 1 0.63146 5.63 49.25 58999.854421 1
2020 151 1.940 6 22.623 62.47 7.28 5.18 24.91 238 1 -1 -0.76263 4.88 59.25 58999.942616 1
2020 151 1.900 6 17.331 181.76 8.14 5.15 24.96 186 1 1 0.59437 4.77 46.25 58999.722130 1
2020 151 1.925 7 17.185 148.30 6.95 5.16 24.93 186 1 -1 -0.60020 4.53 46.25 58999.716053 1
2020 151 1.977 8 15.860 44.52 8.07 5.19 24.96 208 1 -1 -0.67217 4.96 51.75 58999.660845 1
2020 151 1.880 8 11.648 150.39 8.53 5.16 24.94 214 1 1 0.68352 5.86 53.25 58999.485324 1
2020 151 1.897 9 15.227 178.16 7.34 5.22 24.89 190 1 -1 -0.61098 4.09 47.25 58999.634456 1
```

Note that the names of the columns (and units) are provided (this may be out of date):

- *Amp* is the amplitude of the most significant peak in the periodogram (i.e. the amplitude for the RH you estimated).
- *DelT* is how long a given rising or setting satellite arc was, in minutes.
- *emin0* and *emax0* are the min and max observed elevation angles in the arc.
- *rise/set* tells you whether the satellite arc was rising (1) or setting (-1)
- *Azim* is the average azimuth angle of the satellite arc
- *sat* and *freq* are as defined in this document

- MJD is modified julian date
- PkNoise is the peak to noise ratio of the periodogram values
- last column is currently set to tell you whether the refraction correction has been applied
- EdotF is used in the RHdot correction needed for dynamic sea level sites. The units are hours/rad. When multiplied by RHdot (meters/hour), you will get a correction in units of meters. For further information, see the subdaily code.
- ediff QC metric



## FILES, FORMATS, FREQUENCIES

### 3.1 Environment Variables

You need three environment variables to run this code: REFL\_CODE, ORBITS, and EXE. If you are using the jupyter notebooks or the docker, they are defined for you. If you are working with pypi or github install, you must define them EVERY TIME YOU USE THE CODE. This is most easily done by setting them in your setup script, which on my machine is called .bashrc.

### 3.2 GPS/GNSS Data Formats

Input observation formats: the code only recognizes RINEX 2.11, RINEX 3 and NMEA input files.

#### RINEX 2.11

*We strongly prefer that you use lower case filenames.* This is the standard at global archives. They must have SNR data in them (S1, S2, etc) and have the receiver coordinates in the header. The files should follow these naming rules:

- all lowercase
- station name (4 characters) followed by day of year (3 characters) then 0.yyo where yy is the two character year.
- Example: algo0500.21o where station name is algo on day of year 50 from the year 2021

Example filename : onsa0500.22o

#### RINEX 3

While we support RINEX 3 files, we do not read the RINEX 3 file itself - we rely on the gfzrnrx utility developed by Thomas Nischan at GFZ to translate from RINEX 3+ to RINEX 2.11 If you have RINEX 3 files, they should be all upper case (except for the extension rnx or crx).

Example filename: ONSA00SWE\_R\_20213050000\_01D\_30S\_MO.rnx

- station name (9 characters where the last 3 characters are the country), underscore
- capital R or capital S , with underscore on either side
- four character year
- three character day of year
- four zeroes, underscore,
- 01D, underscore
- ssS, underscore, M0.
- followed by rnx (crx if it is Hatanaka format).

01D means it is one day. Some of the other parts of the very long station file name are no doubt useful, but they are not recognized by this code. By convention, these files may be gzipped but not unix compressed. If you want a generic translation program, you can try `rinex3_rinex2`. It has the requirement that you input the input and output file names.

For a few archives, we allow 1 sample per second files (which are all 15 minutes long). Please see the `rinex2snr` documentation page.

## NMEA

NMEA formats can be translated to SNR using `nmea2snr`. Inputs are similar to `rinex2snr`: 4char station name, year, and day of year NMEA files are assumed to be stored as:

`$REFL_CODE + /nmea/ABCD/2021/ABCD0030.21.A`

for station ABCD in year 2021 and day of year 3.

NMEA files may be gzipped.

Additional information about `nmea2snr` is [in the code](#).

## ORBITS

We have tried our best to make the orbit files relatively invisible to users. But for the sake of completeness, we are either using broadcast navigation files in the RINEX 2.11 format or precise orbits in the sp3 format.

## EXECUTABLES

There are two key executables: `CRX2RNX` and `gfzrnrx`. For notebook and docker users, these are installed for you. pypi/github users must install them. The utility `installexe` should take care of this. They are stored in the directory defined by the EXE environment variable.

## 3.3 Where Files are Stored

File structure for station abcd in the year YYYY (last two characters YY), doy DDD:

- `REFL_CODE/input/abcd.json` - instructions for gnssir analysis, refraction files
- `REFL_CODE/YYYY/snr/abcd/abcdDDD0.YY.snr66` - SNR files
- `REFL_CODE/YYYY/rinex/abcd/` - RINEX files can be stored here
- `REFL_CODE/YYYY/results/abcd/DDD.txt` Lomb Scargle analysis goes here
- `REFL_CODE/YYYY/phase/abcd/DDD.txt` phase analysis
- `REFL_CODE/Files/` - various output files and plots will be placed here
- `ORBITS/YYYY/nav/autoDDD0.YYn` - GPS broadcast orbit file
- `ORBITS/YYYY/sp3/` - sp3 files of orbits - these use names from the archives.

RINEX files downloaded from archives are not stored by this code. In fact, quite the opposite. If they are being translated, they are deleted. Do not keep your only copy of RINEX files in your default directory.

You do not need precise orbits to do GNSS-IR. We only use them as a convenience. Generally we use multi-GNSS sp3 files. See the `rinex2snr` documentation for more details on the orbits you can use.

Some of the utilities and environmental products code store files in `REFL_CODE/Files` The locations of these files are always provided in the screen output.

The inputs to `gnssir` are generally stored in the `REFL_CODE/input` folder. This primarily means the Lomb Scargle data analysis inputs, i.e. the “json” files, e.g. `p041.json` for station p041. It also includes the refraction file (`p041_refr.txt`) that is created automatically. This calculation requires a set of parameters stored in a “pickle” format, `gpt_1wA.pickle`. This file should be automatically stored for you.



## 3.4 The SNR data format

The snr options are mostly based on the need to remove the “direct” signal. This is not related to a specific site mask and that is why the most frequently used options (99 and 66) have a maximum elevation angle of 30 degrees. The azimuth-specific mask is decided later when you run **gnssir**. The SNR choices are:

- 66 is elevation angles less than 30 degrees (**this is the default**)
- 99 is elevation angles of 5-30 degrees
- 88 is all data
- 50 is elevation angles less than 10 degrees (good for very tall sites, high-rate applications)

66,99, etc are not good names for files. And for this I apologize. It is too late to change them now.

The columns in the SNR data are defined as:

- Satellite number (remember 100 is added for Glonass, 200 for Galileo etc)
- Elevation angle, degrees
- Azimuth angle, degrees
- Seconds of the day, GPS time
- elevation angle rate of change, degrees/sec.
- S6 SNR on L6
- S1 SNR on L1
- S2 SNR on L2
- S5 SNR on L5
- S7 SNR on L7
- S8 SNR on L8

The unit for all SNR data is dB-Hz.

## 3.5 GNSS frequencies

- 1,2,20, and 5 are GPS L1, L2, L2C, and L5
- 101,102 are Glonass L1 and L2
- 201, 205, 206, 207, 208: Galileo frequencies, which are set as 1575.420, 1176.450, 1278.70, 1207.140, 1191.795 MHz
- 302, 306, 307 : Beidou frequencies, defined as 1561.098, 1207.14, 1268.52 MHz

## 3.6 Additional files

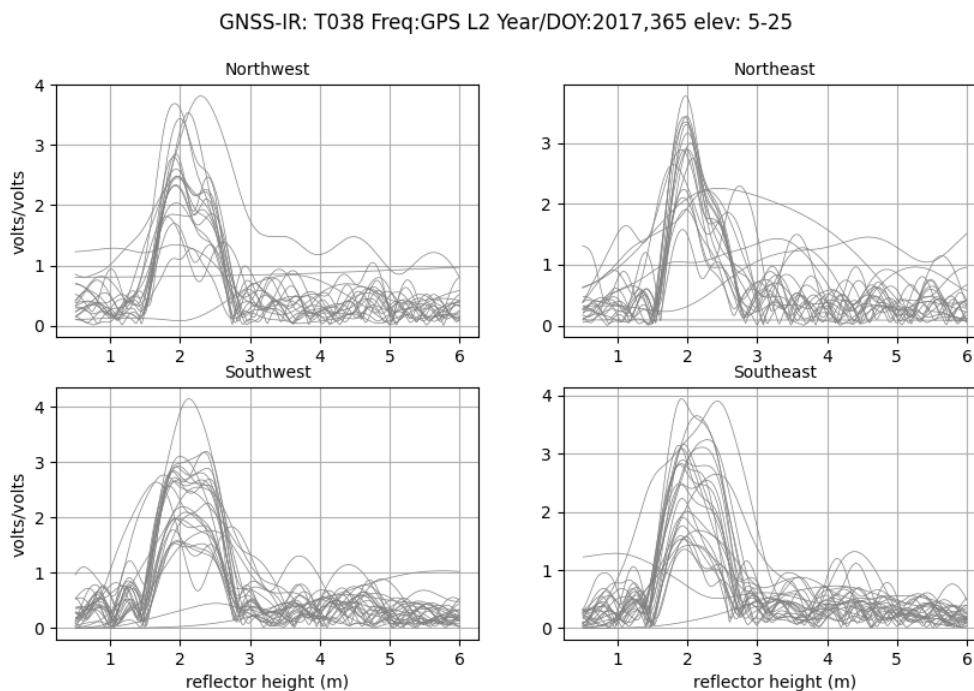
- EGM96geoidDATA.mat is stored in REFL\_CODE/Files
- station\_pos.db is stored in REFL\_CODE/Files. This is a compilation of station coordinates from Nevada Reno.
- gpt\_1wA.pickle is stored in REFL\_CODE/input. This file is used in the refraction correction.

## 3.7 Some comments about signals

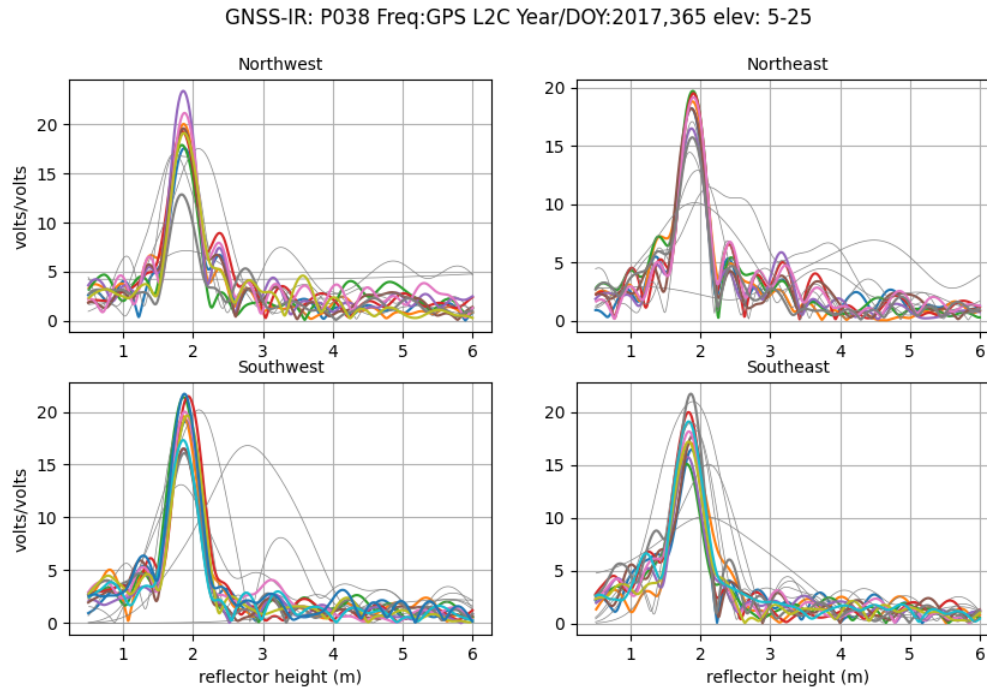
### 3.7.1 GPS L2C

Why do I like L2C? What's not to like? It is a modern **civilian** code without high chipping rate. That civilian part matters because it means the receiver knows the code and thus retrievals are far better than a receiver having to do extra processing to extract the signal. Here is an example of a receiver that is tracking **both** L2P and L2C. Originally installed for the Plate Boundary Observatory, it is a Trimble. The archive (unavco) chose to provide only L2P in the 15 second default RINEX file. However, it does have the L2C data in the 1 second files. So that is how I am able to make this comparison. P038 is a very very very flat site.

Here are the L2P retrievals:



Now look at the L2C retrievals.



If you were trying to find a periodic signal, which one would you want to use?

To further confuse things, when the receiver was updated to a Septentrio, unavco began providing L2C data in the default 15 second files. This is a good thing - but it is confusing to people that won't know why the signal quality improved over night.

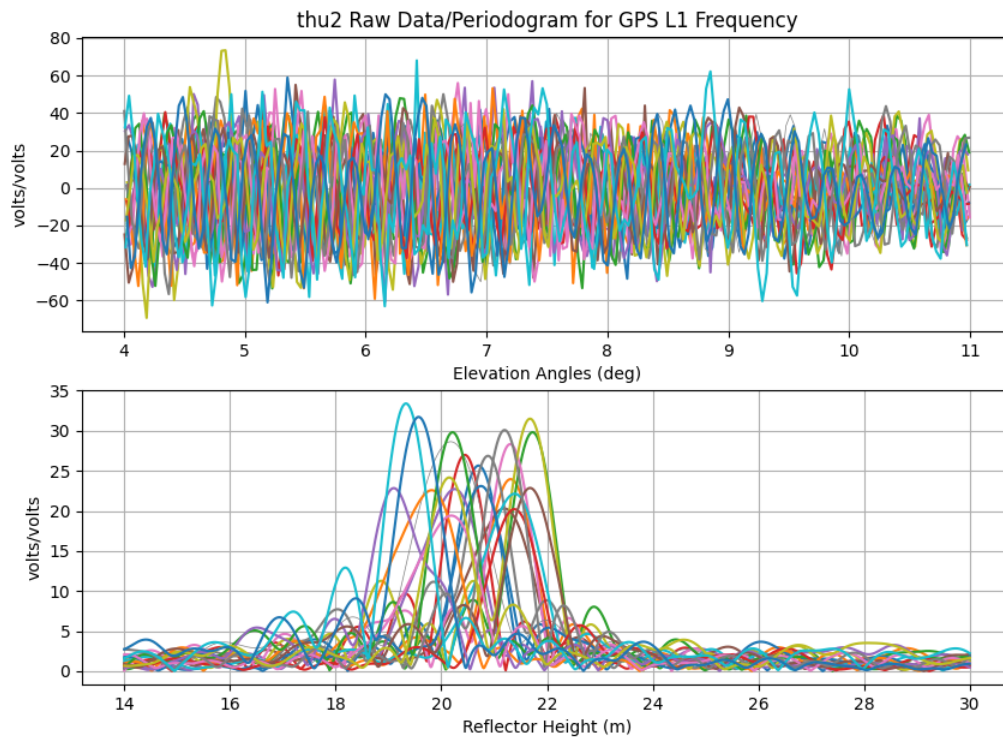
### 3.7.2 GPS L5

Another great signal. I love it. It does have a high chipping rate, which is relevant (i.e. bad) for reflectometry from very tall sites.

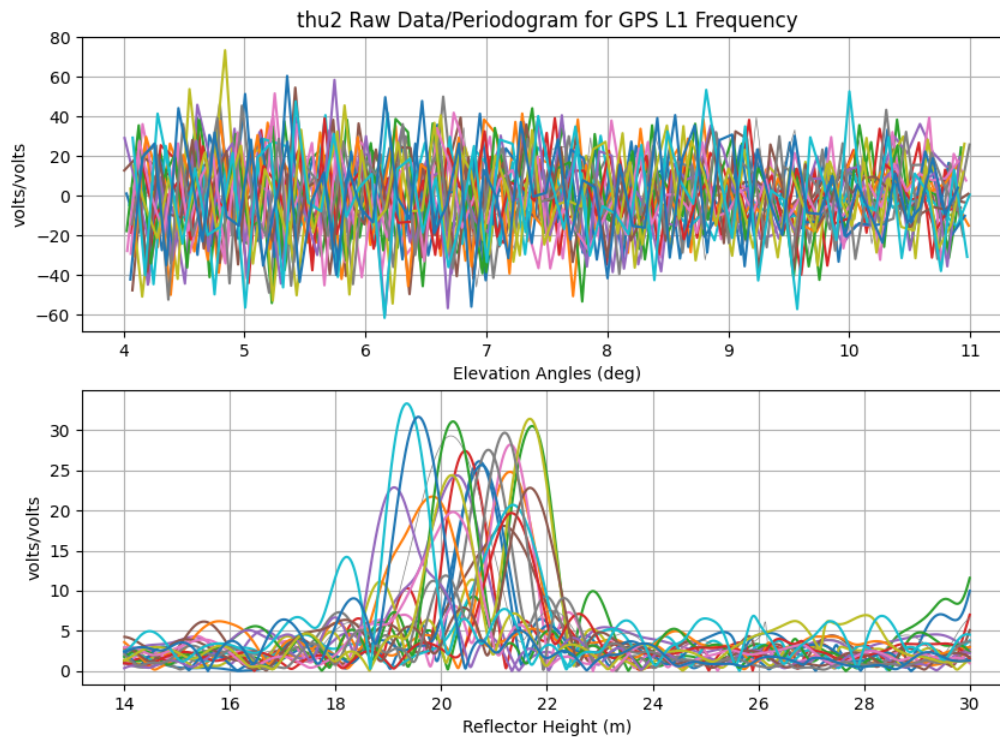
### 3.7.3 Aliasing

While it will show up in GPS results too - there seems to be a particularly bad problem with Glonass L1. I used an example from Thule. The RH is significant - ~20 meters. So you absolutely have to have at least 15 sec at the site or you violate the Nyquist. Personally I prefer to use 5 sec - which means I have to download 1 sec and decimate. This is extremely annoying because of how long it takes to ftp those files to my local machine. Let's look at L1 solutions using a 5 second file - but where I invoke the -dec option for gnssir. That way I can see the impact of the sampling. I also using the -plt T option.

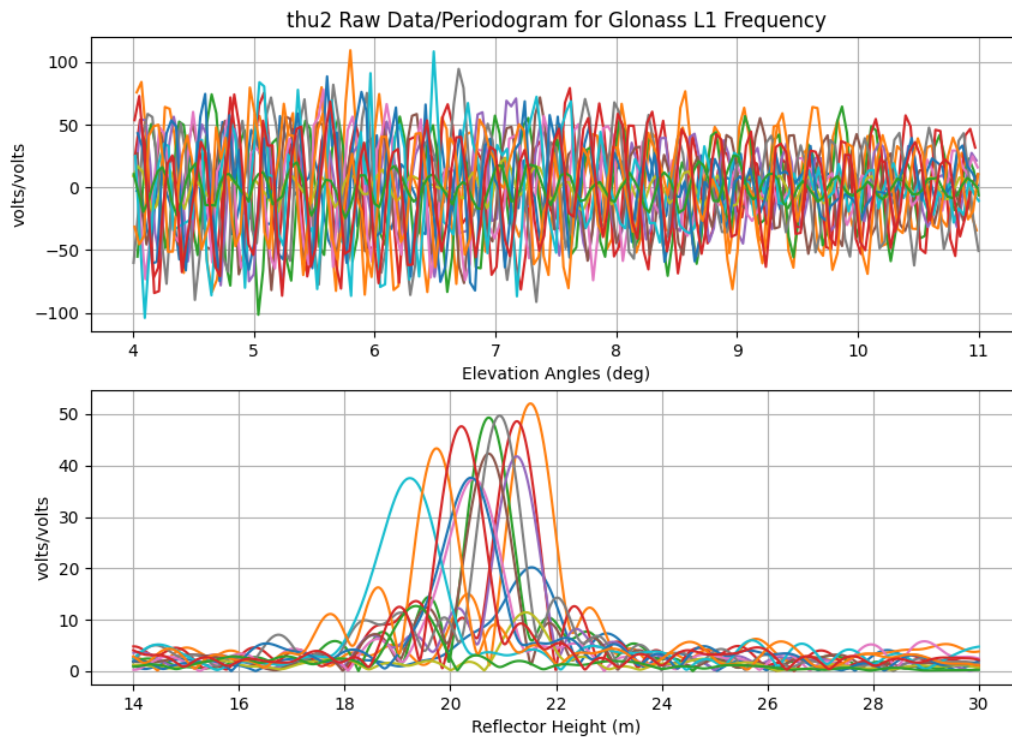
This is 5 second GPS L1.



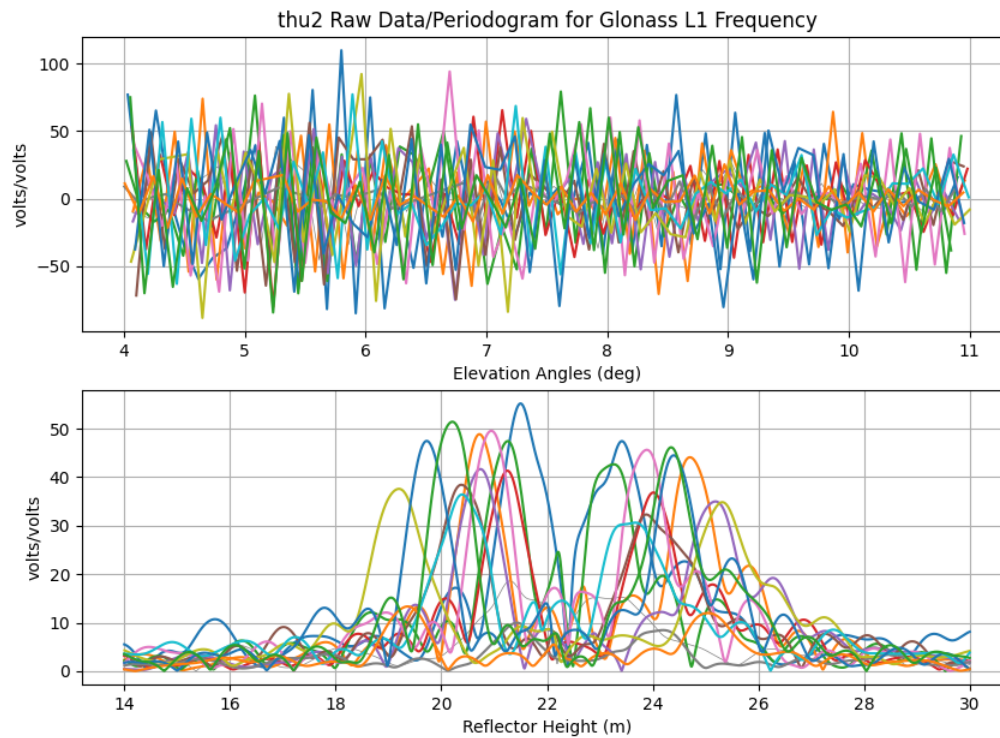
This is 15 second GPS L1. You see some funny stuff at 30 meters, and yes, the periodograms are noisier. But nothing insane.



Now do 5 second Glonass L1

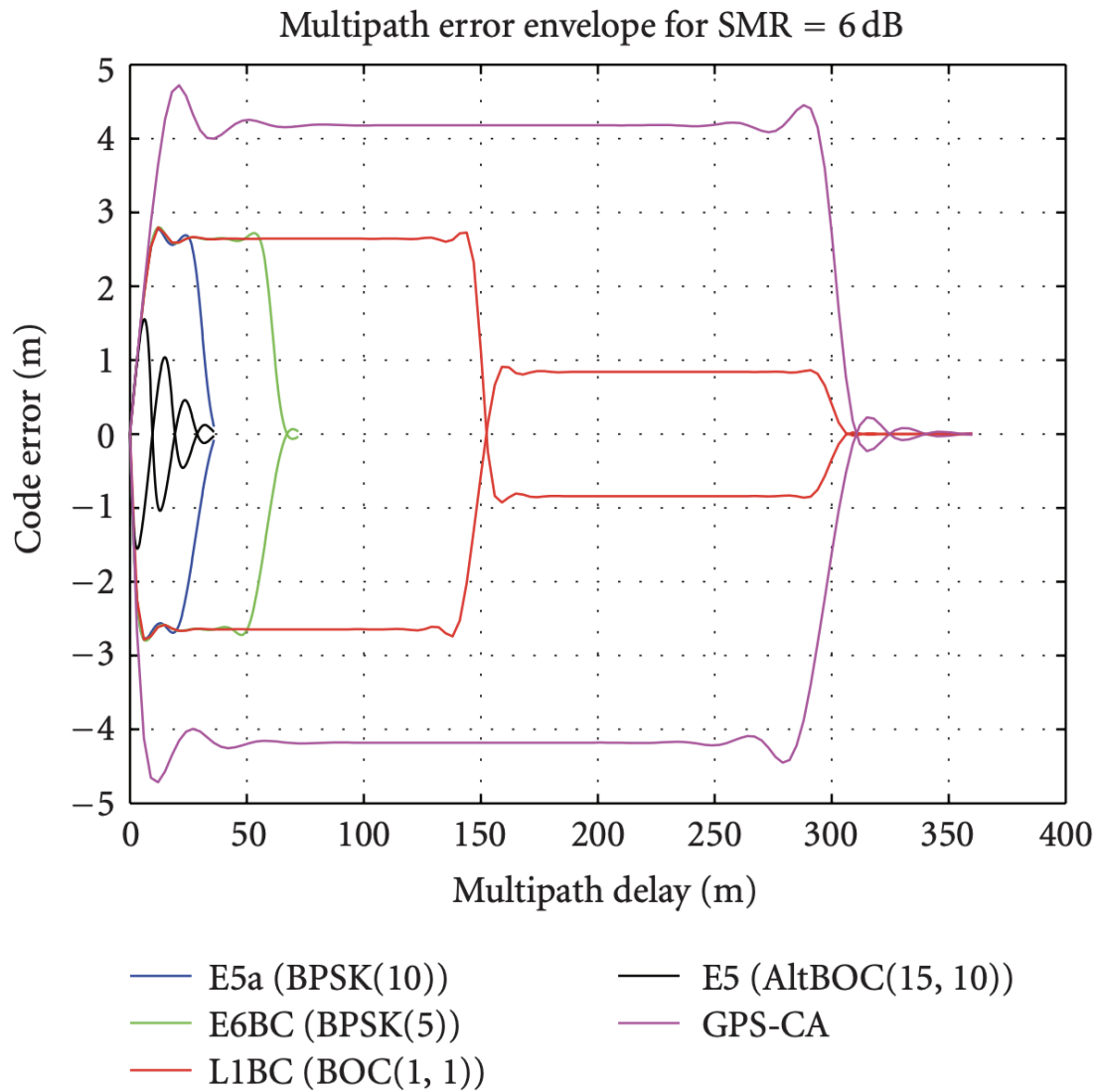


Contrast with the Glonass L1 results using 15 sec decimation! So yeah, aliasing is a problem.



### 3.7.4 E5

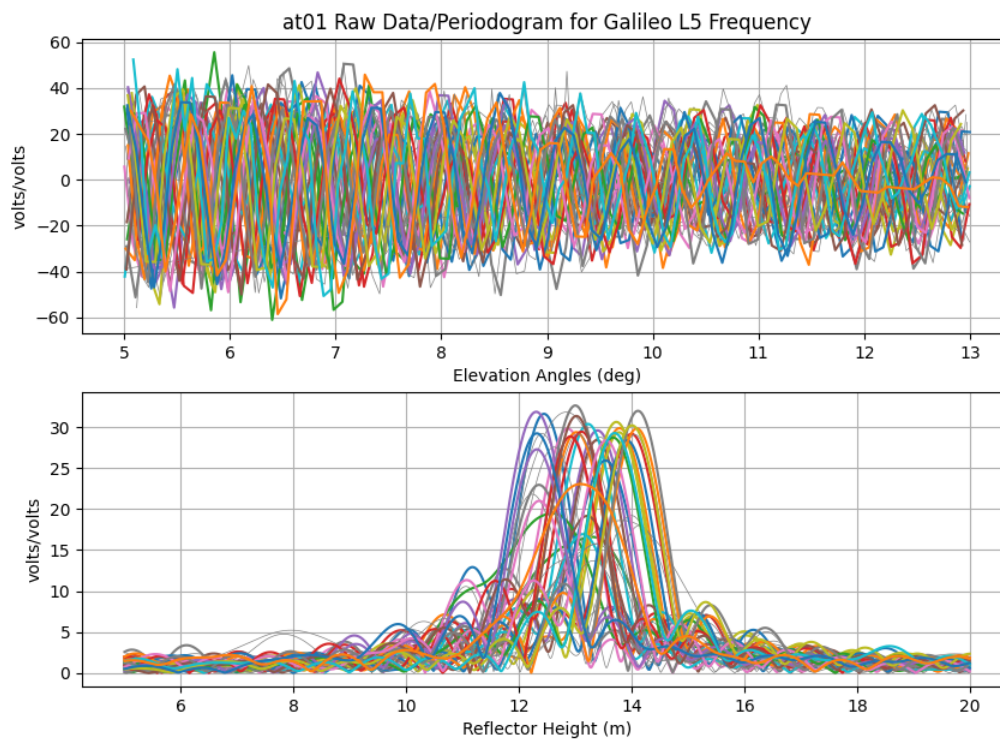
Now about RINEX L8 ... also known as E5. This is one of the new Galileo signals. Despite the fact that it is near the frequencies of the other L5 signals, it is **not** the same. You can see that it in the multipath envelope work of Simsky et al. shown below.



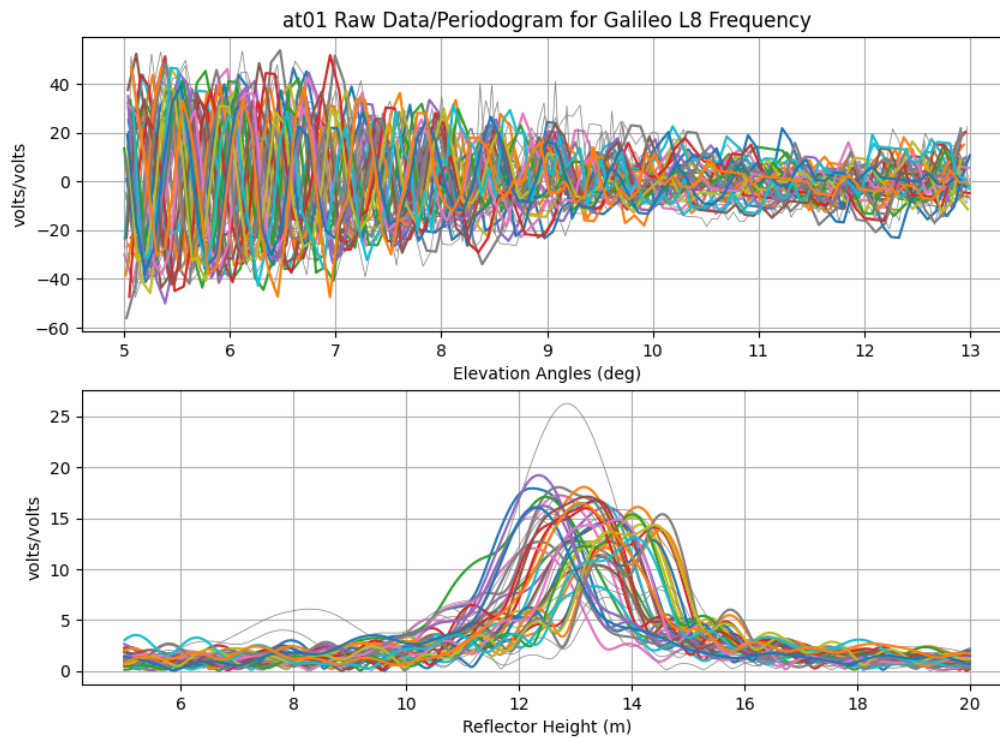
Most of you will not be familiar with multipath envelopes - but for our purposes, we want those envelopes to be big - cause more multipath, better GNSS-IR. First thing, multipath delay shown on the x-axis is NOT the reflector height (RH). it is  $2RH\sin(\text{elevation angle})$ . So even a pretty tall RH will not be obstructed by the new Galileo codes except for E5.

This is E5a





This is E5. Note that instead of nice clean peaks, it is spread out. You can also see that the E5 retrievals degrades as elevation angle increases, which is exactly what you would expect with the multipath delay increasing with elevation angle. I would just recommend only using this signal for RH < 5 meters. And even then, if you are tracking L8, you probably also have L5, L6, and L7, so there is not a ton gained by also using L8.



### 3.7.5 What about L1C?

I would be happy to host some results from L1C - please submit a pull request with the needed figures and a description of what you are comparing. I imagine this would require making two snr files - one with L1C and one with L1 C/A. And using only the small subset of satellites that transmit L1C. From what I have seen, it is not much better than L1 C/A - which surprises me. But I have to imagine it is receiver dependent (some receivers have terrible C/A SNR).

The multipath envelope figure is taken from:

Title: Experimental Results for the Multipath Performance of Galileo Signals Transmitted by GIOVE-A Satellite

Authors: Andrew Simsky, David Mertens, Jean-Marie Sleewaegen, Martin Hollreiser, and Massimo Crisci

International Journal of Navigation and Observation Volume 2008, DOI 10.1155/2008/416380

## QUICK LINKS TO THE CODE

### 4.1 Main Functions

- rinex2snr code, discussion
- quickLook code
- gnssir code, gnssir inputs

### 4.2 Additional Utilities

- nmea2snr
- daily\_avg code, discussion
- invsnr code, discussion, invsnr\_input
- refl\_zones code, discussion

### 4.3 Environmental Products

- snowdepth code, discussion
- tides code, discussion
- vwc code, discussion, vwc\_input, phasecode, TBD

### 4.4 Download Scripts

- download\_orbits
- download\_rinex
- download\_tides
- download\_unr

## 4.5 Utilities

- `check_rinex_file`
- `gpsweek`
- `installexe`
- `llh2xyz`
- `nyquist`
- `query_unr`
- `quickplt`
- `rinex3_rinex2`
- `rinex3_snr`
- `smoosh`
- `smoosh_snr`
- `xyz2llh`
- `ymd`
- `yday`

## USE CASES

About 75% of these use cases use access to the Earthscope/UNAVCO archive. In some cases, `sopac` can be used as an alternate archive. If at all possible, you should [sign up for an EarthScope account](#).

Some of these use cases were created with an earlier version of the `gnscrefl` software. The plots might look slightly different and the defaults we used in the analysis might have changed.

### 5.1 Ice Sheets

- Lorne, Antarctica
- Dye2, Greenland
- Thwaites Glacier, Antarctica
- Summit Camp, Greenland
- Phoenix, Antarctica

### 5.2 Lakes, Reservoirs, and Rivers

- Michipicoten, Canada
- Lake Taupo, New Zealand
- Steenbras, South Africa
- St Lawrence River, Canada
- Lake Mathews, Riverside, USA
- Lake Malawi, Tanzania
- Lake Yellowstone, USA
- Wesel, Germany

## 5.3 Soil Moisture

- Portales, New Mexico USA
- Mitchell, Australia
- Victorville, California USA
- Boulder, Colorado USA
- San Diego, California USA

## 5.4 Seasonal Snow Accumulation

- Marshall, Colorado USA
- Niwot Ridge, Colorado USA
- Half Island Park, Idaho USA
- Utqiagvik, Alaska USA

## 5.5 Tides

- Friday Harbor, Washington USA
- St Michael, Alaska USA
- Vlissingen, the Netherlands
- Puerto Penasco, Mexico
- Elbe River, Germany

## 5.6 GPS Tool Box Demonstration

- MNIS

## 5.7 Homeworks from Previous Shortcourses:

- Homework 0: Make sure you have properly installed the software
- Homework 1: Practice setting your azimuth and elevation angle mask
- Homework 2: Learn how to measure snow surface variations
  - Homework 2 Solution
- Homework 3: Learn how to measure water levels
  - Homework 3 Solution

## COMMUNITY

### 6.1 Publications

- [One Receiver, Zenith Pointing](#)
- [Non-Zenith Pointing Antenna Examples](#)

### 6.2 Acknowledgements

- [Kristine M. Larson](#) Overall
- [Kelly Enloe](#) Jupyter Notebooks
- [Tim Dittmann](#) Access to Dockers
- [Radon Rosborough](#) helped with python/packaging questions, improved our docker distribution, and set up smoke tests.
- [Naoya Kadota](#) added the GSI data archive.
- [Joakim Strandberg](#) provided python RINEX translators and the EGM96 code.
- [Johannes Boehm](#) provided source code for the refraction correction.
- [Makan Karegar](#) added the NMEA capability.
- [Dave Purnell](#) provided his SNR inversion code.
- [Carolyn Roesler](#) helped with the original GNSS-IR Matlab codes.
- [Felipe Nievinski](#) and [Simon Williams](#) have provided significant advice for this project.
- [Clara Chew](#) and [Eric Small](#) developed the soil moisture algorithm; I ported it to python with Kelly's help.
- [Sree Ram Radha Krishnan](#) ported the rzones web app code.
- [Dan Nowacki](#) added Glonass to the NMEA reader
- [Taylor Smith](#) has worked on the NMEA reader and the refl\_zones utility.
- [Surui Xie](#) was instrumental in finding a bug in the newarcs version

## 6.3 How you can help improve this code

- Archives frequently change their file transfer protocols. If you find one in gnssrefl that doesn't work anymore, please fix it and let us know. Please test that it works for both older and newer data.
- If you would like to add an archive, please do so. Use the existing code as a starting point.
- Check the [issues section](#) of the repository and look for "help wanted."
- Write up a new [use case](#)
- Investigate surface related biases.

## 6.4 How to get help with your gnssrefl questions

If you are new to the software, you should consider watching the [videos about GNSS-IR](#)

Before you ask for help - you should check to see if you are running the current software. Please go to the install page for help on how to update your latest docker/jupyter installs. For github/pypi, we recommend doing a clean download and new install.

You are encouraged to submit your concerns as an issue to the [github repository](#). If you are unfamiliar with github, you can also email Kelly ([enloe@earthscope.org](mailto:enloe@earthscope.org)) about Jupyter NoteBooks or Tim ([dittmann@earthscope.org](mailto:dittmann@earthscope.org)) for commandline/docker issues. Please include

- the exact command or section of code you were running that prompted your question.
- details such as the error message or behavior you are getting. Please copy and paste (this is preferred over a screenshot) the error string. If the string is long - please post the error string in a thread response to your question.
- the operating system of your computer.

Would you like to join our gnssrefl users email list? This is currently operated by earthscope.org. To join, please send Kristine an email.

[Old news section from before we moved to readthedocs](#)

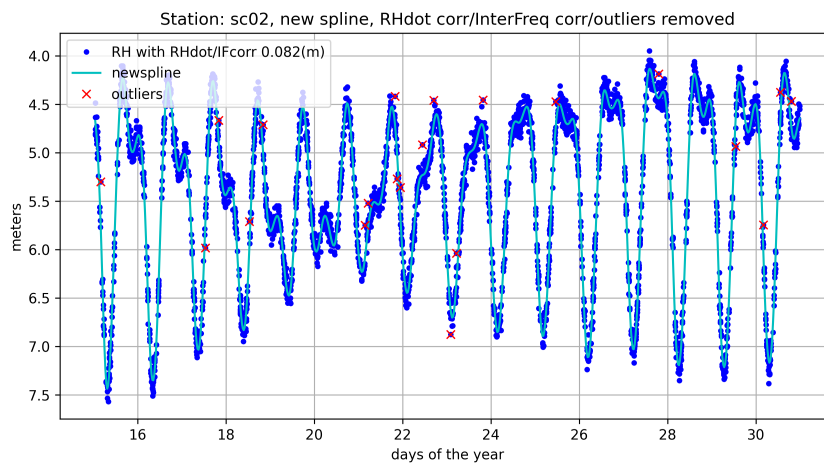
**Updated August 17, 2023**

Kristine M. Larson



## 2023 GNSS-IR SHORT COURSE

[Documentation](#) | [KL Videos](#) | [Course Materials](#) | [Installation](#) | [Earthscope](#) |



### 7.1 Agenda

**May 2.** Basic principles of GNSS-IR, How to run the gnsirefl software

**May 3.** Hydrologic Applications: snow accumulation and soil moisture

**May 4.** Water applications: lakes, rivers, tides

**May 5:** Optimizing site installations, GNSS-IR API, improving the software, low-cost sensors

The course meets each day from 09:00-11:00 MDT/17:00-19:00 CET. There will be a short break at the midpoint.

### 7.2 Before the Class Begins

Getting Started

## 7.3 Questions

For software installation questions, please use our Slack channel. [To join please use this link](#)

## 7.4 Videos

Some [older videos](#) about GNSS-IR are already available.

Welcome video posted April 19

[Links to the lectures materials and the videos](#)

## 7.5 Sponsors

[Collaborative Research Center 1502 DETECT, Bonn University](#)

[EarthScope](#)

## 7.6 Course Instructors

Kristine Larson, Bonn University, Germany

Simon Williams, Nat. Ocean Ctr.- United Kingdom

Felipe Nievinski, Uni. Federal do Rio Grande do Sul - Brazil

David Purnell, Laval University - Canada

Thomas Nylen, Danish Technical University, Denmark

Kelly Enloe, EarthScope - USA

Tim Dittmann, EarthScope - USA

## WHAT IS A GOOD GNSS REFLECTIONS SITE?

A good GNSS reflection site has:

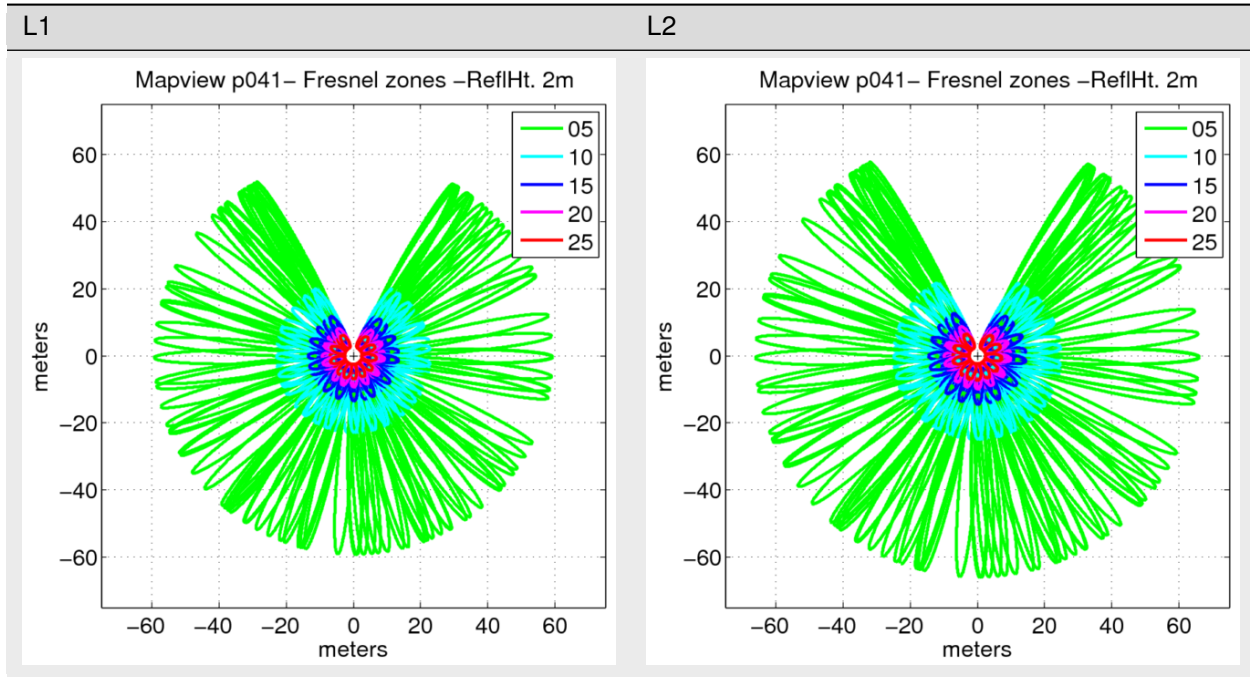
- a large reflection zone
- good receiver tracking multiple GNSS signals and modern (L2C,L5) GPS signals
- sampling rate that is commensurate with what you are trying to measure (i.e. 30 second sampling rate won't work for stations that are more than 8-9 meters above the reflecting surface).
- RINEX files with positions in the header and (preferably float) SNR data

### 8.1 Reflection Zones

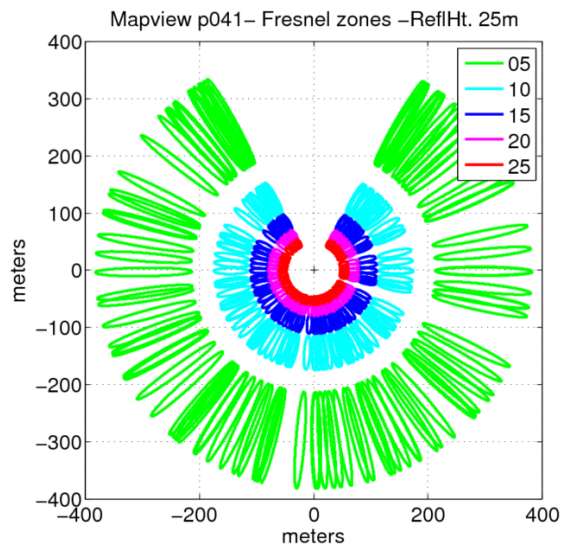
The only inputs needed to calculate your reflection zones are:

- the approximate position of the GNSS site
- the positions of the GNSS satellites
- the height of the antenna above the reflecting surface
- the GNSS signal wavelength ( $\sim 0.19$  or  $0.244$  meters for L1 vs. L2)

The equations you need for a Fresnel zone are given in the appendix for Larson and Nievinski (2013). Here are static examples for a 2 meter reflector height for L1 and L2.



Compare with a 25 meter reflector height:



*25m reflector height Fresnel zone*

Similarly, the sampling rate you need to use is not unknown – you just need to understand how the Nyquist frequency is defined for the SNR observations.

## 8.2 Designing a good GNSS Reflections Site:

- Sampling interval should be commensurate with your reflection target area. You can generally get away with 30 sec for surfaces that are < 10 meters below the antenna, but I urge you to use **15 sec**. For reflectors larger than 50 meters, I recommend 1 sec sampling. The bare minimum sampling rate numbers you need can be calculated using the code in [Roesler and Larson \(2018\)](#). This code can also be run from [the GNSS-IR web app](#)
- Make sure your antenna is surrounded by natural planar surfaces. No crashing waves. No outlet glaciers. No large ships coming and going.
- Use the [reflection zone app](#) or the python utility `refl_zones` to make sure that you can sense the surface you want to measure. This is extremely important for water levels, as many groups think seeing the water in a photo means you can measure it. All you need to check this is the position of your site. The app will calculate the geoid correction for the ellipsoidal height. If you are trying to measure an interior water body (where mean sea level is not relevant), there is a manual override.
- If you have flexibility, take into account that sites at mid-latitudes have holes in their sensing zone. In CONUS, don't face your GNSS receiver to the north. In southern Africa, South America, and Australia, don't try to use GNSS-IR to measure water levels to the south.
- If you are trying to measure snow accumulation in polar regions, you should ensure that your antenna is always at least 1 meters above the highest snow level. This may mean you need to revisit your site to reset the pole vertically.

## 8.3 Operating a good GNSS reflections site:

- Always remove the elevation mask on the receiver.
- Set the sampling interval by evaluating reflection surfaces. The standard GNSS sampling interval of thirty seconds was selected over thirty years ago before the internet existed! Collect (and archive) more data.
- Take photographs of your site.
- If you plan to put your GNSS antenna on a roof, pick the corner that gives you the best view of natural surfaces.
- Track all GPS signals! (L1 and L1C, L2P and L2C, L5). If you can track GLONASS, Galileo, Beidou without costing a lot of money, I strongly recommend it.
- It doesn't matter if you turn on multipath suppression algorithms or buy a fancy antenna. They don't stop multipath.
- Put SNR data in your RINEX file. RINEX 3 is generally preferred because it makes it easy to include all signals, but RINEX 2.11 is fine as long as you make sure the file has L2C and L5 in it.

## 8.4 Further reading

- [Site guidelines for multi-purpose GNSS reflectometry stations](#)



## API DOCUMENTATION

Information on specific functions, classes, and methods.

## 9.1 gnssrefl package

### 9.1.1 Submodules

#### gnssrefl.EGM96 module

**class** gnssrefl.EGM96.EGM96geoid

Bases: object

Class for EGM96 geoid corrections

#### Example

```
>>> egm = EGM96geoid()
>>> egm.heights(lat=10, lon=30)
-5.32
```

**height**(*lat: float, lon: float*)

#### gnssrefl.check\_rinex\_file module

gnssrefl.check\_rinex\_file.**check\_l2**(*i, savebase, nsat\_line1, lines, nlin, l2index, year, doy*)

#### Parameters

- **i** (*int*) – line number index in RINEX file
- **savebase** (*str*) – list of satellites at first epoch
- **nsat\_line1** (*int*) – number of satellites in first epoch
- **nlin** (*int*) – number of lines per satellite allocated in RINEX file
- **l2index** (*int*) – index of L1 observable
- **year** (*int*) – full year
- **doy** (*int*) – day of year

gnssrefl.check\_rinex\_file.**check\_rinex\_file**(*rinexfile*)

commandline tool to look at header information in a RINEX file tries to look for existence of L2C data

### Example

```
check_rinex_file p0311520.21o
```

#### Parameters

**rinexfile** (*str*) – name of the RINEX 2.11 file

```
gnssrefl.check_rinex_file.main()
```

### gnssrefl.computemp1mp2 module

```
gnssrefl.computemp1mp2.ReadRecAnt(teqclog)
```

prints out Receiver and Antenna name from a teqc log

#### Parameters

**teqclog** (*str*) – the name of a teqc log

```
gnssrefl.computemp1mp2.check_directories(station, year)
```

checks that directories exist for teqc logs

#### Parameters

- **station** (*str*) – 4 character station name
- **year** (*int*) – full year

```
gnssrefl.computemp1mp2.get_files(station, year, doy, look)
```

#### Parameters

- **station** (*str*) – 4 character station name
- **year** (*int*) – full year
- **doy** (*int*) – day of year
- **look** (*bool*) – whether you should try to get the file from unavco if it does not exist locally

#### Returns

- **navfile** (*str*) – navigation/orbit file
- **rinexfile** (*str*) – name of the obs file
- **foutname** (*str*) – full name of the teqc log output
- **mpdir** (*str*) – directory for MP results
- **goahead** (*boolean*) – whether you should go ahead and run teqc

```
gnssrefl.computemp1mp2.main()
```

computes MP1 MP2 stats using teqc or reads existing log

```
gnssrefl.computemp1mp2.readoutmp(teqcfile, rcvtype)
```

teqcfile input is the full name of a teqc log rcvtype is a string that includes the name of the receiver you are searching for. it does not have to be exact (so NETR would work for NETRS) returns MP1, MP2 (both in meters), and a boolean as to whether the values were found if rcvtype is set to NONE, it will return data without restriction

```
gnssrefl.computemp1mp2.run_teqc(teqc, navfile, rinexfile, foutname, mpdir)
```

run teqcs and stores the output

#### Parameters



- **teqc** (*str*) – location of the teqc executable
- **navfile** (*str*) – name of the RINEX nav file
- **rinexfile** (*string*) – name of the RINEX observation file
- **foutname** (*str*) – name of the output file
- **mpdir** (*str*) – location of the multipath directory on your system

`gnssrefl.computemp1mp2.sfilename(station, year, doy)`

Finds mp1 filename on your system

#### Parameters

- **station** (*string*) – 4 character station name
- **year** (*integer*) –
- **doy** (*integer*) – day of year

#### Returns

**xfile** – the full SNR filename on your local system

#### Return type

string

`gnssrefl.computemp1mp2.vegplt(station, tv, winter)`

makes a plot of MP1 multipath metric. Sends to the screen

#### Parameters

- **station** (*str*) – 4 ch station name
- **tv** (*np array*) – (year, doy, mp1, mp2)
- **winter** (*bool*) – whether to throw out ~jan-apr and ~oct-dec

### gnssrefl.daily\_avg module

`gnssrefl.daily_avg.daily_avg_stat_plots(obstimes, meanRH, meanAmp, station, txt_dir, tv, ngps, nglo, ngal, nbei, test)`

plots of results for the daily avg code

#### Parameters

- **obstimes** (*datetime object*) –
- **meanRH** (*numpy array*) – daily averaged Reflector Height values in meters
- **meanAmp** (*numpy array*) – daily average RH amplitude
- **station** (*str*) – 4 character station name
- **txt\_dir** (*str*) – directory for the results
- **tv** – is the variable of daily results
- **ngps** (*numpy array*) – number of gps satellites each day
- **nglo** (*numpy array*) – number of glonass satellites each day
- **ngal** (*numpy array*) – number of galileo satellites each day
- **nbei** (*numpy array*) – number of beidou satellites each day

- **test** (*bool*) –

`gnssrefl.daily_avg.fbias_daily_avg(station)`

reads QC-RH values and the daily averages computes residuals and estimate the frequency bias for all available frequencies which is printed to the screen

#### Parameters

**station** (*str*) – station name - 4char - lowercase

`gnssrefl.daily_avg.quick_raw(alldatafile2, xdir, station, subdir)`

quick plot of the raw RH data. No QC

#### Parameters

- **alldatafile2** (*str*) – name of the raw file to be read
- **xdir** (*str*) – code environ variable (I think)
- **station** (*str*) – 4 ch station name
- **subdir** (*str*) – subdirectory name for results in xdir/Files

`gnssrefl.daily_avg.readin_plot_daily(station, extension, year1, year2, fr, alldatafile, csvformat, howBig, ReqTracks, azim1, azim2, test, subdir, plot_limits)`

worker code for `daily_avg_cl.py`

It reads in RH files created by `gnssir`. Applies median filter and saves average results for further analysis

if there is only one RH on a given day - there is no median value and thus nothing will be saved for that day.

#### Parameters

- **station** (*str*) – station name, 4 ch, lowercase
- **extension** (*str*) – folder extension - usually empty string
- **year1** (*integer*) – first year
- **year2** (*integer*) – last year
- **fr** (*integer*) – 0 for all frequencies. otherwise, it must be a legal frequency (101 for Glonass L1)
- **alldatafile** (*str*) – name of the output filename
- **csvformat** (*boolean*) – whether you want output as csv format
- **howBig** (*float*) – criterion for the median filter, i.e. how far in meters can a RH be from the median for that day, in meters
- **ReqTracks** (*integer*) – is the number of retrievals required per day
- **azim1** (*integer*) – minimum azimuth, degrees
- **azim2** (*integer*) – maximum azimuth, degrees
- **test** (*bool*) –
- **subdir** (*boolean*) – subdirectory for output files
- **subdir** – whether plot limits for the median filter are shown

#### Returns

- **tv** (*numpy array*) – with these values [year, doy, meanRHtoday, len(rh), month, day, stdRH, averageAmplitude] len(rh) is the number of RH on a given day stdRH is the standard deviation of the RH values (meters) averageAmplitude is in volts/volts

- **obstimes** (*list of datetime objects*) – observation times

`gnssrefl.daily_avg.write_out_RH_file(obstimes, tv, outfile, csvformat)`

write out the daily average RH values

#### Parameters

- **obstimes** (*datetime object*) –
- **tv** (*numpy array*) – content of a LSP results file
- **outfile** (*string*) – full name of output file
- **csvformat** (*boolean*) – true if you want csv format output

`gnssrefl.daily_avg.write_out_all(allrh, csvformat, NG, yr, doy, d, good, gazim, gfreq, gsat, gamp, gpeak2noise, gutcTime, tvall)`

writing out all the RH retrievals to a single file: file ID is allrh) tvall had everything in it, but it was slowing everything down, so i do not do anything with it.

#### Parameters

- **allrh** (*fileID for writing*) –
- **csvformat** (*bool*) – whether you are writing to csv file
- **NG** (*int*) – number of lines of results
- **yr** (*int*) – year
- **doy** (*int*) – day of year
- **d** (*datetime object*) –
- **good** (*float*) – reflector height - I think
- **gazim** (*numpy array of floats*) – azimuths
- **gfreq** (*numpy array of int*) – frequencies
- **gsat** (*numpy array of int*) – satellite numbers
- **gamp** (*numpy array of floats*) – amplitudes of periodograms
- **gpeak2noise** (*numpy array of floats*) – peak 2 noise for periodograms
- **gutcTime** (*numpy array of floats*) – time of day in hours
- **tvall** –

#### Returns

**tvall**

#### Return type

??

## gnssrefl.daily\_avg\_cl module

`gnssrefl.daily_avg_cl.daily_avg(station: str, medfilter: float, ReqTracks: int, txtfile: str = None, plt: bool = True, extension: str = "", year1: int = 2005, year2: int = 2030, fr: int = 0, csv: bool = False, azim1: int = 0, azim2: int = 360, test: bool = False, subdir: str = None, plot_limits: bool = False)`

The goal of this code is to consolidate individual RH results into a single file consisting of daily averaged RH without outliers. These daily average values are nominally associated with the time of 12 hours UTC.

There are two required parameters - `medfilter` and `ReqTracks`. These are quality control parameters. They are applied in two steps. The code first calculates the median value each day - and keeps only the RH that are within `medfilter` (meters) of this median value. If there are at least “ReqTracks” number of RH left after that step, a daily average is computed for that day.

If you are unfamiliar with what a median filter does in this code, please see [https://gnssrefl.readthedocs.io/en/latest/pages/README\\_dailyavg.html](https://gnssrefl.readthedocs.io/en/latest/pages/README_dailyavg.html)

The outputs are stored in `$REFL_CODE/Files/station` by default. If you want to specify a new subdirectory, I believe that is an allowed option. You can also specify specific years to analyze and apply fairly simple azimuth constraints.

In summary, three text files are created

1. individual RH values with no QC applied
2. individual RH values with QC applied
3. daily average RH

## Examples

### **daily\_avg p041 0.25 10**

consolidates results for p041 with median filter of 0.25 meters and at least 10 solutions per day

### **daily\_avg p041 0.25 10 -plot\_limits T**

the same as above but with `plot_limits` to help you see where the median filter is applied

### **daily\_avg p041 0.25 10 -year1 2015 -year2 2020**

consolidates results for p041 with median filter of 0.25 meters and at least 10 solutions per day and restricts it to years between 2015 and 2020

### **daily\_avg p041 0.25 10 -year1 2015 -year2 2020 -azim1 0 -azim2 180**

consolidates results for p041 with median filter of 0.25 meters and at least 10 solutions per day and restricts it to years between 2015 and 2020 and azimuths between 0 and 180 degrees

### **daily\_avg p041 0.25 10 -extension NV**

consolidates results which were created using the extension NV when you ran `gnssir`.

## Parameters

- **station** (*str*) – 4 ch station name, generally lowercase
- **medfilter** (*float*) – Median filter for daily reflector height (m). Start with 0.25 for surfaces where you expect no significant subdaily change (snow/lakes).
- **ReqTracks** (*int*) – Required number of daily satellite tracks to save the daily average value.
- **txtfile** (*str*, *optional*) – Use this parameter to set your own output filename. default is to let the code choose.
- **plt** (*bool*, *optional*) – whether to print plots to screen or not. default is True.

- **extension** (*str*, *optional*) – extension for solution names. default is ‘’. (empty string)
- **year1** (*int*, *optional*) – restrict to years starting with. default is 2005.
- **year2** (*int*, *optional*) – restrict to years ending with. default is 2030.
- **fr** (*int*, *optional*) – GNSS frequency. If none input, all are used. Value options:
  - 1 : GPS L1
  - 2 : GPS L2
  - 20 : GPS L2C
  - 5 : GPS L5
  - 101 : GLONASS L1
  - 102 : GLONASS L2
  - 201 : GALILEO E1
  - 205 : GALILEO E5a
  - 206 : GALILEO E6
  - 207 : GALILEO E5b
  - 208 : GALILEO E5
  - 302 : BEIDOU B1
  - 306 : BEIDOU B3
  - 307 : BEIDOU B2
- **csv** (*boolean*, *optional*) – Whether you want csv instead of a plain text file. default is False.
- **azim1** (*int*, *optional*) – minimum azimuth, degrees note: should be modified to allow negative azimuth
- **azim2** (*int*, *optional*) – maximum azimuth, degrees
- **test** (*bool*, *optional*) – not sure what this does
- **subdir** (*str*, *optional*) – non-default subdirectory for Files output
- **plot\_limits** (*bool*, *optional*) – adds the median value and median filter limits to the plot. default is False

```
gnssrefl.daily_avg_cl.main()
```

```
gnssrefl.daily_avg_cl.parse_arguments()
```

### gnssrefl.decipher\_argt module

`gnssrefl.decipher_argt.decipher_argt(station, filename, idec, snrname, orbfile, recx, csnr, year, month, day)`

This is an attempt to properly model the satellite orbits. It uses GNSS orbits from the GFZ and Fortran to compute azimuth and elevation angle. Right now it is L1 only, but does allow Galileo, GPS, and Glonass. It does require that someone send a proper station location.

This code was written specifically for a dataset collected in Argentina. It is not in NMEA format but was parsed from it.

#### Parameters

- **station** (*str*) – 4 char id
- **filename** (*str*) – NMEA output from Argentina
- **idec** (*int*) – decimation interval, sec
- **snrname** (*str*) – ultimaet output file
- **orbfile** (*str*) – sp3 filename
- **recx** (*list of floats*) – Cartesian station coordinates in meters
- **csnr** (*str*) – 2 ch snr file choice, i.e. ‘66’ or ‘99’
- **year** (*int*) – full yaer
- **month** (*int*) – calendar month
- **day** (*int*) – calendar day

`gnssrefl.decipher_argt.new_azel(station, tmpfile, snrname, orbfile, csnr)`

This is an attempt to properly model the satellite orbits. It uses GNSS orbits from the GFZ and Fortran to compute azimuth and elevation angle. Right now it is L1 only, but does allow Galileo, GPS, and Glonass. It does require that someone send a proper station location.

#### Parameters

- **tmpfile** (*str*) – NMEA output from Argentina
- **snrname** (*str*) – ultimaet output file
- **orbfile** (*str*) – sp3 filename
- **csnr** (*str*) – 2 ch snr file choice, i.e. ‘66’ or ‘99’

### gnssrefl.download\_ioc module

`gnssrefl.download_ioc.download_ioc(station: str, date1: str, date2: str, output: str = None, plt: bool = False, outliers: bool = False, sensor=None, subdir: str = None)`

Downloads and saves IOC tide gauge files

#### Parameters

- **station** (*str*) – IOC station name
- **date1** (*str*) – begin date in yyyyymmdd. Example value: 20150101
- **date2** (*str*) – end date in yyyyymmdd. Example value: 20150101
- **output** (*str*) – Optional output filename default is None The file will be written to REFL\_CODE/Files

- **plt** (*bool*, *optional*) – plot comes to the screen default is None
- **outliers** (*bool*, *optional*) – tried to remove outliers, but it doesn't work as yet default is No
- **sensor** (*str*, *optional*) – type of sensor, prs(for pressure), rad (for radar), flt (for float) default is None, which means it will print out what is there. if there is more than one sensor you should specifically ask for the one you want

`gnssrefl.download_ioc.find_start_stop(year, m)`

finds the start and stop times for each month of the IOC download

#### Parameters

- **year** (*int*) – full year
- **m** (*int*) – month number

#### Returns

- **d1** (*str*) – yyyyymmdd for first day of requested month
- **d2** (*str*) – yyyyymmdd for last day of requested month

### gnssrefl.download\_noaa module

`gnssrefl.download_noaa.download_noaa(station: str, date1: str, date2: str, output: str = None, plt: bool = False, datum: str = 'mllw', subdir: str = None)`

Downloads NOAA tide gauge files and stores locally If you ask for 31 days of data or less, it will download exactly what you ask for. But if you want a longer time series, this code needs to query the NOAA API every month. To make the code easier to write, I start with the first day of the first month you ask for and end with last day in the last month.

Output is written to REFL\_CODE/Files/ unless subdir optional input is set Plot is sent to the screen if requested.

#### Parameters

- **station** (*str*) – 7 character ID of the station.
- **date1** (*str*) – start date. Example value: 20150101
- **date2** (*str*) – end date. Example value: 20150110
- **output** (*string*, *optional*) – Optional output filename default is None
- **plt** (*boolean*, *optional*) – plot comes to the screen default is None
- **datum** (*string*, *optional*) – set to lwd for lakes? default is mllw
- **subdir** (*str*, *optional*) – subdirectory for output in the \$REFL\_CODE/Files area

`gnssrefl.download_noaa.multimonthdownload(station, datum, fout, year1, year2, month1, month2, csv)`

downloads NOAA water level measurements > one month

#### Parameters

- **station** (*str*) – NOAA station name
- **datum** (*str*) – definition of water level datum
- **results** (*fout - fileID for writing*) –
- **year1** (*int*) – year when first measurements will be downloaded
- **month1** (*integer*) – month when first measurements will be downloaded

- **year2** (*integer*) – last year when measurements will be downloaded
- **month2** (*integer*) – last month when measurements will be downloaded
- **csv** (*boolean*) – whether output file is csv format

**Returns**

- **tt** (*list of times*) – modified julian day
- **obstimes** (*list of datetime objects*)
- **slevel** (*list or is it numpy ??*) – water level in meters

`gnssrefl.download_noaa.noaa2me(date1)`

converts NOAA type of date string to simple integers

**Parameters**

**date1** (*string*) – time in format YYYYMMDD for year month and day

**Returns**

- **year1** (*integer*) – full year
- **month1** (*integer*) – month
- **day1** (*integer*) – day of the month
- **doy** (*integer*) – day of year
- **modjulday** (*float*) – modified julian date

`gnssrefl.download_noaa.noaa_command(station, fout, year, month1, month2, datum, metadata, tt, obstimes, slevel, csv)`

downloads/writes NOAA tidegauge data for one month

**Parameters**

- **station** (*str*) – station name
- **year** (*int*) – full year
- **month1** (*int*) – starting month
- **month2** (*int*) – ending month
- **datum** (*str*) – water datum
- **metadata** (*bool*) – whether you want the metadata printed to the screen
- **tt** (*numpy array*) – modified julian date for water measurements
- **obstimes** (*numpy array of datetimes*) – time of the measurements
- **slevel** (*numpy array of floats*) – water level in meters
- **csv** (*bool*) – True if csv output wanted (default is False)

**Returns**

- **tt** (*numpy array*) – modified julian date for water measurements
- **obstimes** (*numpy array*) – datetime format, updated with new data
- **slevel** (*numpy array*) – sea level (m) updated with new data



`gnssrefl.download_noaa.pickup_from_noaa(station, date1, date2, datum, printmeta)`

pickup up NOAA data between date1 and date2, which can be longer than one month (NOAA API restriction)

#### Parameters

- **station** (*str*) – station name
- **date1** (*str*) – beginning time, 20120101 is January 1, 2012
- **date2** (*str*) – end time , same format
- **datum** (*str*) – what kind of datum is requested
- **printmeta** (*bool*) – print metadata to screen

#### Returns

- **data** (*dictionary in NOAA format*)
- **error** (*bool*)

`gnssrefl.download_noaa.write_out_data(data, fout, tt, obstimes, slevel, csv)`

writes out the NOAA water level data to a file 20213-mar-27 using new format

#### Parameters

- **data** (*dictionary from NOAA API*) –
- **fout** (*file ID*) – for output
- **tt** –
- **obstimes** (*list of datetimes*) – times of water level measurements
- **slevel** (*numpy array of floats*) – water level in meters
- **csv** (*boolean*) – whether csv format or not

#### Returns

- **tt** (*same as input, but larger*)
- **obstimes** (*list of datetimes*) – times for waterlevels
- **slevel** (*list of floats*) – water levels in meters

## gnssrefl.download\_orbits module

`gnssrefl.download_orbits.download_orbits(orbit: str, year: int, month: int, day: int, doy_end: int = None)`

command line interface for download\_orbits. If day is zero, then it is assumed that the month record is day or year

## Examples

**download\_orbits nav 2020 50 0**

downloads broadcast orbits for day of year 50 in the year 2020

**download\_orbits nav 2020 1 1**

downloads broadcast orbits for January 1, 2020

**download\_orbits gnss 2023 1 1**

multi-GNSS orbits from GFZ

**download\_orbits rapid 2023 1 1**

rapid multi-GNSS orbits from GFZ

**download\_orbits rapid 2023 1 0 -doy\_end 10**

rapid multi-GNSS orbits from GFZ for days of year 1 thru 10 in 2023

**Parameters**

- **orbit** (*string*) – value options:
  - gps (default) : uses GPS broadcast orbit
  - gps+glo : will use JAXA orbits which have GPS and Glonass (usually available in 48 hours)
  - gnss : will use GFZ orbits, which is multi-GNSS (available in 3-4 days). but taken from CDDIS archive
  - nav : GPS broadcast, adequate for reflectometry. Searches various places
  - nav-sopac : GPS broadcast file from SOPAC, adequate for reflectometry.
  - nav-esa : GPS broadcast file from ESA, adequate for reflectometry.
  - nav-cddis : GPS broadcast file from CDDIS, very slow to download
  - igs : IGS precise, GPS only
  - igr : IGS rapid, GPS only
  - jax : JAXA, GPS + Glonass, within a few days, missing block III GPS satellites
  - gbm : GFZ Potsdam, multi-GNSS, not rapid
  - grg : French group, GPS, Galileo and Glonass, not rapid
  - esa : ESA, multi-GNSS
  - gfr : GFZ rapid, GPS, Galileo and Glonass, since May 17 2021
  - wum : (disabled) Wuhan, multi-GNSS, not rapid
  - gnss2 : multi-GNSS, but uses IGN instead of CDDIS. does not work
  - gnss3 : multi-GNSS, but uses GFZ archive instead of CDDIS. same as gnss-gfz
  - ultra : ultra orbits directly from GFZ
  - rapid : rapid orbits directly from GFZ
- **year** (*integer*) – full year
- **month** (*integer*) – calendar month
- **day** (*integer*) – day of the month
- **doy\_end** (*integer*) – optional, allows multiple day download

gnssrefl.download\_orbits.main()

gnssrefl.download\_orbits.parse\_arguments()

## gnssrefl.download\_psmsl module

`gnssrefl.download_psmsl.download_psmsl(station: str, output: str = None, plt: bool = False)`

Downloads PSMSL tide gauge files created by Simon Williams in json format, converts it to plain txt or csv format

### Parameters

- **station** (*str*) – 4 ch station name
- **output** (*str*, *optional*) – Optional output filename default is None
- **plt** (*bool*, *optional*) – plot comes to the screen

## gnssrefl.download\_rinex module

downloads RINEX files

`gnssrefl.download_rinex.download_rinex(station: str, year: int, month: int, day: int, rate: str = 'low', archive: str = 'all', version: int = 2, strip: bool = False, doy_end: int = None, stream: str = 'R', samplerate: int = 30, screenstats: bool = False, dec: int = 1, save_crx: bool = False)`

Command line interface for downloading RINEX files from global archives. Required inputs are station, year, month, and day. If you want to use day of year, call it as station, year, doy, 0.

decimate does not seem to do anything, at least not for RINEX 2.11 files

bkg option is changed. now must specify bkg-igs or bkg-euref

## Examples

**download\_rinex mfile 2015 1 1**

downloads January 1, 2015

**download\_rinex mfile 2015 52 0**

Using day of year instead of month/day:

**download\_rinex p101 2015 52 0 -archive sopac**

checks only sopac archive

### Parameters

- **station** (*str*) – 4 or 9 character ID of the station.
- **year** (*int*) – full Year
- **month** (*int*) – month
- **day** (*int*) – day of month
- **rate** (*str*, *optional*) – sample rate. value options:
  - low (default) : standard rate data
  - high : high rate data
- **archive** (*str*, *optional*) – Select which archive to get the files from. Default is redirected to all, as defined below. Value options:

cddis : (NASA)

bev : (Austria Federal Office of Metrology and Surveying)

bkg-igs : igs folder of BKG (German Agency for Cartography and Geodesy)

bkg-euref : Euref folder of BKG (German Agency for Cartography and Geodesy)

bfg : (German Agency for water research, only Rinex 3)

ga : (Geoscience Australia)

gfz : (GFZ)

jp : (Japan)

jeff : Jeff Freymueller

nrcan : (Natural Resources Canada)

ngs : (National Geodetic Survey)

nz : (GNS, New Zealand)

sonel : (?)

sopac : (Scripps Orbit and Permanent Array Center)

special : (reflectometry Rinex 2.11 files maintained by unavco)

unavco : now earthscope

all : (searches unavco, sopac, and sonel in that order)

- **version** (*int*, *optional*) – Version of Rinex file. Default is 2. Value options 2 or 3
- **strip** (*bool*, *optional*) – Whether to strip only SNR observables. Uses teqc or gfzrnrx. Default is False.
- **doy\_end** (*int*, *optional*) – End day of year to be downloaded. Default is None. (meaning only a single day using the doy parameter)
- **stream** (*str*, *optional*) – Whether to get stream ‘S’ defined filenames. Default is ‘R’.
- **samplerate** (*int*, *optional*) – Sample rate in seconds for RINEX3 only. Default is 30.
- **screenstats** (*bool*, *optional*) – provides screen output helpful for debugging Default is False
- **dec** (*int*, *optional*) – some highrate file downloads allow decimation. Default is 1 sec, i.e. no decimation
- **save\_crx** (*bool*, *option*) – saves crx version for Rinex3 downloads. Otherwise they are deleted.

gnssrefl.download\_rinex.main()

gnssrefl.download\_rinex.parse\_arguments()

## gnssrefl.download\_teqc module

download a year of teqc logs from unavco can do multiple years as well 2022 september 15, updated to https access

`gnssrefl.download_teqc.download_teqc(station: str, year: int, year_end: int = None)`

Download teqc logs from UNAVCO for one (or more) year.

### Parameters

- **station** (*string*) – 4 character ID of the station
- **year** (*integer*) – Year
- **year\_end** (*int, optional*) – end year.

`gnssrefl.download_teqc.main()`

`gnssrefl.download_teqc.mpfile_unavco(station, year, doy)`

picks up teqc log from unavco if it exists stores it in \$REFL\_CODE / year / mp / station directory does not check that directory exists. Assumes you previously ran check\_directories from the veg library

### Parameters

- **station** (*string*) – four character station name
- **year** (*integer*) –
- **doy** (*integer*) – day of year

`gnssrefl.download_teqc.parse_arguments()`

## gnssrefl.download\_tides module

`gnssrefl.download_tides.download_tides(station: str, network: str, date1: str = None, date2: str = None, output: str = None, plt: bool = False, datum: str = 'mllw', subdir: str = None)`

Downloads tide gauge data from four different networks (see below)

Output is written to REFL\_CODE/Files/ unless subdir optional input is set. Plot is sent to the screen if requested.

### Examples

**download\_tides 8768094 noaa 20210101 20210131**

NOAA station 876094

**download\_tides thul ioc 20210101 20210131**

IOC station thul

**download\_tides 5970026 wsv**

WSV station 5970026

**download\_tides 10313 psmsl**

PSMSL station 10313 (downloads one file)

### Parameters

- **station** (*str*) – station name
- **network** (*str*) – name of tide network. Options:

noaa : US NOAA

ioc : UNESCO

wsv : Germany, Wasserstrassen-und Schifffahrtsverwaltung

psmsl : Permanent Service Mean Sea Level

- **date1** (*str*, *optional*) – start date, 20150101, needed for NOAA/IOC
- **date2** (*str*, *optional*) – end date, 20150110, needed for NOAA/IOC
- **output** (*str*, *optional*) – Optional output filename
- **plt** (*bool*, *optional*) – plot comes to the screen
- **datum** (*str*, *optional*) – NOAA input, default is mllw
- **sensor** (*str*, *optional*) – setting for IOC
- **subdir** (*str*, *optional*) – subdirectory for output in the \$REFL\_CODE/Files area

```
gnssrefl.download_tides.main()
```

```
gnssrefl.download_tides.parse_arguments()
```

### gnssrefl.download\_unr module

```
gnssrefl.download_unr.download_unr(station: str)
```

Command line interface for downloading time series from the University of Nevada Reno website

This code is not actively maintained.

### Examples

```
download_unr p041
```

```
download_unr sc02
```

#### Parameters

**station** (*str*) – 4 character ID of the station name

```
gnssrefl.download_unr.main()
```

```
gnssrefl.download_unr.parse_arguments()
```

### gnssrefl.download\_wsv module

```
gnssrefl.download_wsv.download_wsv(station: str, plt: bool = True, output: str = None)
```

Downloads and saves WSV (Germany) tide gauge files

#### Parameters

- **station** (*str*) – station name
- **plt** (*bool*, *optional*) – plot comes to the screen default is None
- **output** (*str*, *optional*) – output filename which is stored in \$REFL\_CODE/Files if not set, it uses station.txt

```
gnssrefl.download_wsv.main()
gnssrefl.download_wsv.parse_arguments()
```

### gnssrefl.filesizes module

```
gnssrefl.filesizes.main()
```

very simple code to pick up all the file sizes for SNR files in a given year only checks for snr66 files

### gnssrefl.gnssir module

```
gnssrefl.gnssir.apply_refraction_corr(lsp, ele, p, T)
```

#### Parameters

- **lsp** (*dictionary*) – info from make\_json\_input
- **ele** (*numpy array of floats*) – elevation angles (deg)
- **p** (*float*) – pressure
- **T** (*float*) – temperature (C)

#### Returns

**ele** – elevation angle (deg)

#### Return type

numpy array of floats

```
gnssrefl.gnssir.gnssir_guts(station, year, doy, snr_type, extension, lsp)
```

Computes lomb scargle periodograms for a given station, year, day of year etc.

#### Parameters

- **station** (*string*) – 4 character station name
- **year** (*integer*) – full year
- **doy** (*integer*) – day of year
- **snr\_type** (*integer*) – snr file type
- **extension** (*string*) – optional subdirectory to save results
- **lsp** (*dictionary*) –

#### e1

[float] min elev angle, deg

#### e2

[float] max elev angle, deg

#### NReg

[list of floats] noise region for RH peak2noise , meters

#### azval

[list of floats] pairs of azimuth regions, i.e. [0 90 90 180]

`gnssrefl.gnssir.local_update_plot(x, y, px, pz, ax1, ax2, failure)`

updates result plot

**Parameters**

- **x** (*numpy array*) – elevation angle (deg)
- **y** (*numpy array*) – SNR (volt/volt)
- **px** (*numpy array*) – reflector height (m)
- **pz** (*numpy array*) – spectral amplitude (volt/volt)
- **ax1** (*matplotlib figure control*) – top plot
- **ax2** (*matplotlib figure control*) – bottom plot
- **failure** (*boolean*) – whether periodogram fails QC

`gnssrefl.gnssir.onesat_freq_check(satlist, f)`

for a given satellite name - tries to determine if you have a compatible frequency

**Parameters**

- **satlist** (*list*) – integer
- **f** (*integer*) – frequency

**Returns**

**satlist** – integer

**Return type**

list

`gnssrefl.gnssir.plot2screen(station, f, ax1, ax2, pltname)`

Add axis information and Send the plot to the screen. <https://www.semicolonworld.com/question/57658/matplotlib-adding-an-axes-using-the-same-arguments-as-a-previous-axes>

**Parameters**

**station** (*string*) – 4 character station ID

`gnssrefl.gnssir.read_json_file(station, extension)`

picks up json instructions for calculation of lomb scargle periodogram

**Parameters**

- **station** (*str*) – 4 character station name
- **extension** (*str*) – experimental subdirectory - default is “

**Returns**

**lsp**

**Return type**

dictionary

`gnssrefl.gnssir.set_refraction_params(station, dmjd, lsp)`

set values used in refraction correction

**Parameters**

- **station** (*string*) – 4 character station name
- **dmjd** (*float*) – modified julian date
- **lsp** (*dictionary*) –



## gnssrefl.gnssir\_cl module

```
gnssrefl.gnssir_cl.gnssir(station: str, year: int, doy: int, snr: int = 66, plt: bool = False, fr: int = None,
                           ampl: float = None, sat: int = None, doy_end: int = None, year_end: int = None,
                           azim1: int = 0, azim2: int = 360, nooverwrite: bool = False, extension: str = "",
                           compress: bool = False, screenstats: bool = False, delTmax: int = None, e1: float
                           = None, e2: float = None, mmd: bool = False, gzip: bool = False, dec: int = 1,
                           newarcs: bool = True)
```

gnssir is the main driver for estimating reflector heights. The user is required to have set up an analysis strategy using gnssir\_input.

## Examples

### gnssir p041 2021 15

analyzes the data for station p041, year 2021 and day of year 15.

### gnssir p041 2021 15 -snr 99

uses SNR files with a 99 suffix

### gnssir p041 2021 15 -plt T

plots of SNR data and periodograms come to the screen. Each frequency gets its own plot.

### gnssir p041 2021 15 -screenstats T

sends debugging information to the screen

### gnssir p041 2021 15 -nooverwrite T

only runs gnssir if there isn't a previous solution

### gnssir p041 2021 15 -extension strategy1

runs gnssir using json file called p041.strategy1.json

### gnssir p041 2021 15 -doy\_end 20

Analyzes data from day of year 15 to day of year 20

### gnssir p041 2021 15 -dec 5

before computing periodograms, decimates the SNR file contents to 5 seconds

### gnssir p041 2021 15 -gzip T

gziips the SNR file after you run the code. Big space saver

## Parameters

- **station** (*str*) – lowercase 4 character ID of the station
- **year** (*int*) – full Year
- **doy** (*integer*) – Day of year
- **snr** (*int*, *optional*) – SNR format. This tells the code what elevation angles to save data for. Input is the snr file ending. Value options:
  - 66 (default) : saves all data with elevation angles less than 30 degrees
  - 99 : saves all data with elevation angles between 5 and 30 degrees
  - 88 : saves all data
  - 50 : saves all data with elevation angles less than 10 degrees
- **plt** (*bool*, *optional*) – Send plots to screen or not. Default is False.
- **fr** (*int*, *optional*) – GNSS frequency. Value options:

1,2,20,5 : GPS L1, L2, L2C, L5

101,102 : GLONASS L1, L2

201, 205,206,207,208 : GALILEO E1, E5a,E6,E5b,E5

302,306,307 : BEIDOU B1, B3, B2 (not sure we do 307)

- **ampl** (*float, optional*) – minimum spectral peak amplitude. default is None
- **sat** (*int, optional*) – satellite number to only look at that single satellite. default is None.
- **doy\_end** (*int, optional*) – end day of year. This is to create a range from doy to doy\_end of days. If year\_end parameter is used - then day\_end will end in the day of the year\_end. Default is None. (meaning only a single day using the doy parameter)
- **year\_end** (*int, optional*) – end year. This is to create a range from year to year\_end to get the snr files for more than one year. doy\_end will be for year\_end. Default is None.
- **azim1** (*int, optional*) – lower limit azimuth. If the azimuth angles are changed in the json (using 'azval' key) and not here, then the json overrides these. If changed here, then it overrides what you requested in the json. default is 0.
- **azim2** (*int, optional*) – upper limit azimuth. If the azimuth angles are changed in the json (using 'azval' key) and not changed here, then the json overrides these. If changed here, then it overrides what you requested in the json. default is 360.
- **nooverwrite** (*bool, optional*) – Use to overwrite lomb scargle result files or not. Default is False, i.e., it will overwrite.
- **extension** (*string, optional*) – extension for result file, useful for testing strategies. default is empty string
- **compress** (*boolean, optional*) – xz compress SNR files after use. default is False.
- **screenstats** (*bool, optional*) – whether to print stats to the screen or not. default is True.
- **deltmax** (*int, optional*) – maximum satellite arc length in minutes. found in the json
- **e1** (*float, optional*) – use to override the minimum elevation angle.
- **e2** (*float, optional*) – use to override the maximum elevation angle.
- **mmdd** (*boolean, optional*) – adds columns in results for month, day, hour, and minute. default is False.
- **gzip** (*boolean, optional*) – gzip compress SNR files after use. default is False.
- **dec** (*int, optional*) – decimate SNR file to this sampling period before the periodograms are computed. 1 sec is default (i.e. no decimating)
- **newarcs** (*bool, optional*) – this input no longer has any meaning

```
gnssrefl.gnssir_cl.main()
```

```
gnssrefl.gnssir_cl.parse_arguments()
```

## gnssrefl.gnssir\_input module

`gnssrefl.gnssir_input.main()`

`gnssrefl.gnssir_input.make_gnssir_input`(*station: str, lat: float = 0, lon: float = 0, height: float = 0, e1: float = 5.0, e2: float = 25.0, h1: float = 0.5, h2: float = 8.0, nr1: float = None, nr2: float = None, peak2noise: float = 2.8, ampl: float = 5.0, allfreq: bool = False, l1: bool = False, l2c: bool = False, xyz: bool = False, refraction: bool = True, extension: str = "", ediff: float = 2.0, delTmax: float = 75.0, frlist: float = [], azlist2: float = [0, 360], ellist: float = []*)

This new script sets the Lomb Scargle analysis strategy you will use in gnssir. It saves your inputs to a json file which by default is saved in REFL\_CODE/<station>.json. This code replaces make\_json\_input.

This version no longer requires you to have azimuth regions of 90-100 degrees. You can set a single set of azimuths in the command line variable azlist2, i.e. -azlist2 0 270 would accommodate all rising and setting arcs between 0 and 270 degrees. If you have multiple distinct regions, that is also acceptable, i.e. -azlist2 0 150 180 360 would use all azimuths between 0 and 360 except for 150 to 180

Your first azimuth constraint can be negative, i.e. -azlist2 -90 90, is allowed.

Note: you can keep using your old json files - you just need to add this new -azlist2 setting manually.

Latitude, longitude, and height are assumed to be stored in the UNR database. If they are not, you should set them manually.

**Example of a json file that has both the old and new ways. The arrays within the json file are called azval and azval2.**

[https://morefunwithgps.com/public\\_html/sc02.json](https://morefunwithgps.com/public_html/sc02.json)

## Examples

### **gnssir\_input p041**

uses only GPS frequencies and all azimuths and the coordinates in the UNR database

### **gnssir\_input p041 -azlist2 0 180 -fr 1 101**

uses UNR coordinates, GPS L1 and Glonass L1 frequencies, and azimuths between 0 and 180.

### **gnssir\_input p041 -lat 39.9494 -lon -105.19426 -height 1728.85 -l2c T -e1 5 -e2 15**

uses only L2C GPS data between elevation angles of 5 and 15 degrees. user input lat/long/height

### **gnssir\_input p041 -h1 0.5 -h2 10 -e1 5 -e2 25**

uses UNR database, only GPS data between elevation angles of 5-25 degrees and reflector heights of 0.5-10 meters

### **gnssir\_input p041 -ediff 1**

uses UNR database, only GPS data, default station coordinates, enforces elevation angles to be within 1 degrees of default elevation angle limits (5-25)

### **gnssir\_input sc02 -ellist 5 10 7 12**

let's say you want to compute smaller arcs than just a single set of elevation angles. you can use this to set this up, so instead of 5 and 12, you could set it up to do two arcs, one for 5-10 degrees and the other for 7-12. WARNING: you need to pay attention to QC metrics (amplitude and peak2noise). You likely need to lower them since your periodogram for fewer data will be less robust than with the longer elevation angle region.

## Parameters

- **station** (*str*) – 4 character station ID.

- **lat** (*float, optional*) – latitude in degrees.
- **lon** (*float, optional*) – longitude in degrees.
- **height** (*float, optional*) – ellipsoidal height in meters.
- **e1** (*float, optional*) – elevation angle lower limit in degrees. default is 5.
- **e2** (*float, optional*) – elevation angle upper limit in degrees. default is 25.
- **h1** (*float, optional*) – reflector height lower limit in meters. default is 0.5.
- **h2** (*float, optional*) – reflector height upper limit in meters. default is 8.
- **nr1** (*float, optional*) – noise region lower limit for QC in meters. default is None.
- **nr2** (*float, optional*) – noise region upper limit for QC in meters. default is None.
- **peak2noise** (*float, optional*) – peak to noise ratio used for QC. default is 2.7 (just a starting point for water - should be 3 or 3.5 for snow or soil...)
- **ampl** (*float, optional*) – spectral peak amplitude for QC. default is 6.0 this is receiver and elevation angle region dependent - so you need to change it based on your site
- **allfreq** (*bool, optional*) – True requests all GNSS frequencies. default is False (defaults to use GPS frequencies).
- **l1** (*bool, optional*) – set to True to use only GPS L1 frequency. default is False.
- **l2c** (*bool, optional*) – set to use only GPS L2C frequency. default is False.
- **xyz** (*bool, optional*) – set to True if using Cartesian coordinates instead of Lat/Long/Ht. default is False.
- **refraction** (*bool, optional*) – set to False to turn off refraction correction. default is True.
- **extension** (*str, optional*) – provide extension name so you can try different strategies. Results will then go into \$REFL\_CODE/YYYY/results/ssss/extension Default is ''
- **ediff** (*float, optional*) – quality control parameter (Degrees) Allowed min/max elevation angle diff from requested min/max elev angle default is 2
- **deltmax** (*float, optional*) – maximum allowed arc length (minutes) default is 75, which can be a bit long for tides
- **frlist** (*list of integers*) – avoids all the booleans - if you know the frequencies, enter them. e.g. 1 2 or 1 20 5 or 1 20 101 102
- **azlist2** (*list of floats*) – Default is 0 to 360. list of azimuth limits as subquadrants are no longer required.
- **ellist** (*list of floats*) – min and max elevation angles to be used with the azimuth regions you listed, i.e. [5 10 6 11 7 12 8 13] would allow overlapping regions - all five degrees long Default is empty list.

`gnssrefl.gnssir_input.parse_arguments()`

## gnssrefl.gnssir\_v2 module

`gnssrefl.gnssir_v2.apply_refraction_corr(lsp, ele, p, T)`

### Parameters

- **lsp** (*dictionary*) – info from make\_json\_input
- **ele** (*numpy array of floats*) – elevation angles (deg)
- **p** (*float*) – pressure
- **T** (*float*) – temperature (C)

### Returns

**ele** – elevation angle (deg)

### Return type

numpy array of floats

`gnssrefl.gnssir_v2.check_azim_compliance(initA, azlist)`

Check to see if your arc is in one of the requested regions

### Parameters

- **initA** (*float*) – azimuth of selected arc (deg)
- **azlist** (*list of floats*) – list of acceptable azimuth regions

### Returns

**keeparc** – whether the arc is in a selected azimuth range

### Return type

bool

`gnssrefl.gnssir_v2.find_mgnss_satlist(f, year, doy)`

find satellite list for a given frequency and date

### Parameters

- **f** (*integer*) – frequency
- **snrExist** (*numpy array, bool*) – tells you if a signal is (potentially) legal
- **year** (*int*) – full year
- **doy** (*int*) – day of year

### Returns

**satlist** – satellites to use

### Return type

numpy list of integers

`gnssrefl.gnssir_v2.gnssir_guts_v2(station, year, doy, snr_type, extension, lsp)`

Computes lomb scargle periodograms for a given station, year, day of year etc.

Arcs are determined differently than in the first version of the code, which was quadrant based. This identifies arcs and applies azimuth constraints after the fact.

2023-aug-02 trying to fix the issue with azimuth print out being different than azimuth at lowest elevation angle

### Parameters

- **station** (*string*) – 4 character station name

- **year** (*integer*) – full year
- **doy** (*integer*) – day of year
- **snr\_type** (*integer*) – snr file type
- **extension** (*string*) – optional subdirectory to save results
- **lsp** (*dictionary*) –
  - e1**  
[float] min elev angle, deg
  - e2**  
[float] max elev angle, deg
  - freqs: list of floats**  
list of frequencies to use
  - minH**  
[float] min reflector height, m
  - maxH**  
[float] max reflector height, m
  - NReg**  
[list of floats] noise region for RH peak2noise , meters
  - azval2**  
[list of floats] new pairs of azimuth regions, i.e. [0 180 270 360]
  - delTmax**  
[float] max allowed arc length in minutes
  - pele: list of floats**  
min and max elev angle in DC removal
  - PkNoise**  
[float] peak to noise value for QC
  - ediff**  
[float] elev angle difference for arc length, QC
  - reqAmp**  
[float] required periodogram amplitude for QC
  - ellist: list of floats**  
added 23jun16, allow multiple elevation angle regions

`gnssrefl.gnssir_v2.local_update_plot(x, y, px, pz, ax1, ax2, failure)`  
updates optional result plot for SNR data and Lomb Scargle periodograms

#### Parameters

- **x** (*numpy array*) – elevation angle (deg)
- **y** (*numpy array*) – SNR (volt/volt)
- **px** (*numpy array*) – reflector height (m)
- **pz** (*numpy array*) – spectral amplitude (volt/volt)
- **ax1** (*matplotlib figure control*) – top plot
- **ax2** (*matplotlib figure control*) – bottom plot
- **failure** (*boolean*) – whether periodogram fails QC

`gnssrefl.gnssir_v2.new_rise_set(elv, azm, dates, e1, e2, ediff, sat, screenstats)`

This provides a list of rising and setting arcs for a given satellite in a SNR file based on using changes in elevation angle

#### Parameters

- **elv** (*numpy array of floats*) – elevation angles from SNR file
- **azm** (*numpy array of floats*) – azimuth angles from SNR file
- **dates** (*numpy array of floats*) – seconds of the day from SNR file
- **e1** (*float*) – min eval
- **e2** (*float*) – max eval
- **ediff** (*float*) – el angle difference QC
- **sat** (*int*) – satellite number

#### Returns

**tv** – beginning and ending indices of the arc satellite number, arc number

#### Return type

numpy array

`gnssrefl.gnssir_v2.new_rise_set_again(elv, azm, dates, e1, e2, ediff, sat, screenstats)`

This provides a list of rising and setting arcs for a given satellite in a SNR file based on using changes in elevation angle

#### Parameters

- **elv** (*numpy array of floats*) – elevation angles from SNR file
- **azm** (*numpy array of floats*) – azimuth angles from SNR file
- **dates** (*numpy array of floats*) – seconds of the day from SNR file
- **e1** (*float*) – min elevation angle (deg)
- **e2** (*float*) – max elevation angle (deg)
- **ediff** (*float*) – el angle difference required, deg, QC
- **sat** (*int*) – satellite number
- **screenstats** (*bool*) – whether you want info printed to the screen

#### Returns

**tv** – beginning and ending indices of the arc satellite number, arc number, elev min, elev max

#### Return type

numpy array

`gnssrefl.gnssir_v2.onesat_freq_check(satlist, f)`

for a given satellite name - tries to determine if you have a compatible frequency

#### Parameters

- **satlist** (*list*) – integer
- **f** (*integer*) – frequency

#### Returns

**satlist** – integer

**Return type**

list

`gnssrefl.gnssir_v2.plot2screen(station, f, ax1, ax2, pltname)`

Add axis information and Send the plot to the screen. <https://www.semicolonworld.com/question/57658/matplotlib-adding-an-axes-using-the-same-arguments-as-a-previous-axes>

**Parameters****station** (*string*) – 4 character station ID`gnssrefl.gnssir_v2.read_json_file(station, extension)`

picks up json instructions for calculation of lomb scargle periodogram

**Parameters**

- **station** (*str*) – 4 character station name
- **extension** (*str*) – experimental subdirectory - default is ''

**Returns**

lsp

**Return type**

dictionary

`gnssrefl.gnssir_v2.read_snr(obsfile)`

Simple function to load the contents of a SNR file into a numpy array

**Parameters****obsfile** (*str*) – name of the snrfile**Returns**

- **allGood** (*int*) – 1, file was successfully loaded, 0 if not. apparently this variable was defined when I did not know about booleans...
- **f** (*numpy array*) – contents of the SNR file
- **r** (*int*) – number of rows in SNR file
- **c** (*int*) – number of columns in SNR file

`gnssrefl.gnssir_v2.rewrite_azel(azval2)`

Trying to allow regions that cross zero degrees azimuth

**Parameters****azval2** (*list of floats*) – input azimuth regions**Returns****azelout** – azimuth regions without negative numbers ...**Return type**

list of floats

`gnssrefl.gnssir_v2.set_refraction_params(station, dmjd, lsp)`

set values used in refraction correction

**Parameters**

- **station** (*string*) – 4 character station name
- **dmjd** (*float*) – modified julian date
- **lsp** (*dictionary*) –



`gnssrefl.gnssir_v2.window_new(snrD, f, satNu, ncols, pele, pfitV, e1, e2, azlist, screenstats)`

retrieves SNR arcs for a given satellite. returns elevation angle and detrended linear SNR

2023-aug02 updated to improve azimuth calculation reported

#### Parameters

- **snrD** (*numpy array (multiD)*) – contents of the snr file, i.e. 0 column is satellite numbers, 1 column elevation angle ...
- **f** (*int*) – frequency you want
- **satNu** (*int*) – requested satellite number
- **ncols** (*int*) – how many columns does the SNR file have
- **pele** (*list of floats*) – elevation angles for polynomial fit
- **pfitV** (*float*) – polynomial order
- **e1** (*float*) – requested min elev angle (deg)
- **e2** (*float*) – requested max elev angle (deg)
- **azlist** (*list of floats (deg)*) – non-contiguous azimuth regions, corrected for negative regions
- **screenstats** (*bool*) – whether you want debugging information

#### Returns

- **x** (*numpy array of floats*) – elevation angle, degrees
- **y** (*numpy array of floats*) – linear SNR with DC removed
- **Nvv** (*int*) – number of points in x/y array
- **cf** (*float*) – scale factor for requested frequency (used in LSP)
- **meanTime** (*float*) – UTC hour of the day (GPS time)
- **avgAzim** (*float*) – average azimuth of the arc (deg) ### this will not be entirely consistent with other metric
- **outFact1** (*float*) – kept for backwards compatibility. set to zero
- **outFact2** (*float*) – edot factor used in RH dot correction
- **delT** (*float*) – arc length in minutes

### gnssrefl.gps module

`gnssrefl.gps.LSPresult_name(station, year, doy, extension)`

makes name for the Lomb Scargle output

#### Parameters

- **station** (*str*) – 4 ch station name
- **year** (*int*) – full year
- **doy** (*int*) – day of year
- **extension** (*str*) – name of subdirectory for results

#### Returns

- **filepath1** (*str*) – where Lomb Scargle output goes
- **fileexists** (*bool*) – whether output already exists

`gnssrefl.gps.UNR_highrate(station, year, doy)`

picks up the 5 minute time series from UNR website for a given station

**Parameters**

- **station** (*str*) – 4 character station name
- **year** (*int*) – full year
- **doy** (*int*) – day of year

**Returns**

- **filename** (*str*) – output filename
- **goodDownload** (*bool*) – whether your download was successful

`gnssrefl.gps.arc_scaleF(f, satNu)`

calculates LSP scale factor cf, the wavelength divided by 2

**Parameters**

- **f** (*integer*) – satellite frequency
- **satNu** (*integer*) – satellite number (1-400)

**Returns**

**cf** – GNSS wavelength/2 (meters)

**Return type**

float

`gnssrefl.gps.avoid_cddis(year, month, day)`

work around for people that can't use CDDIS ftps this will get multi-GNSS files for GFZ from the IGN hopefully

**Parameters**

- **year** (*int*) – full year
- **month** (*int*) – month of the year
- **day** (*int*) – calendar day

**Returns**

- **filename** (*str*) – name of the orbit file
- **fdir** (*str*) – where the orbit file is stored
- **foundit** (*bool*) – whether it was found or not

`gnssrefl.gps.azimuth_angle(RecSat, East, North)`

Given cartesian Receiver-Satellite vectors, and East and North unit vectors, computes azimuth angle

**Parameters**

- **RecSat** (3-vector) – meters
- **East** (3-vector) – unit vector in east direction
- **North** (3-vector) – unit vector in north direction

**Returns**

**azangle** – azimuth angle in degrees

**Return type**

float

`gnssrefl.gps.back2thefuture(iyear, idoy)`

code checks that this is not a day in the future also rejects data before the year 2000

**Parameters**

- **iyear** (*int*) – full year
- **idoy** (*int*) – day of year

**Returns****badDay** – whether your day exists (yet)**Return type**

bool

`gnssrefl.gps.bfg_data(fstation, year, doy, samplerate=30, debug=False)`

Picks up a RINEX3 file from BFG network

**Parameters**

- **fstation** (*string*) – 4 char station ID
- **year** (*integer*) – year
- **doy** (*integer*) – day of year
- **samplerate** (*integer*) – sample rate of the receiver (default is 30)
- **debug** (*boolean*) – directory file listing provided if true default is false

`gnssrefl.gps.bfg_password()`

Picks up BFG userid and password that is stored in a pickle file in your REFL\_CODE/Files/passwords area If it does not exist, it asks you to input the values and stores them for you.

**Returns**

- **userid** (*str*) – BFG username
- **password** (*str*) – BFG password

`gnssrefl.gps.big_Disk_in_DC_hourly(station, year, month, day, idtag)`

Picks up a one hour RINEX file from CORS. and gunzips it

**Parameters**

- **station** (*str*) – 4 ch station name
- **year** (*int*) – full year
- **month** (*int*) – calendar month
- **day** (*integer*) – day of the month. if zero, it means month is really day of year
- **idtag** (*str*) – small case letter from a to x; tells the code which hour it is

`gnssrefl.gps.big_Disk_work_hard(station, year, month, day)`

Attempts to pick up subdaily RINEX 2.11 files from the NGS archive creates a single RINEX file

If day is 0, then month is presumed to be the day of year

Requires teqc

**Parameters**

- **station** (*str*) – 4 char station name
- **year** (*int*) – year
- **month** (*int*) – month
- **day** (*integer*) – day

`gnssrefl.gps.binary(string)`

changes python string to bytes for use in fortran code using f2py via numpy input is a string, output is bytes with null at the end

`gnssrefl.gps.cdate2nums(coll)`

returns fractional year from ch date, e.g. 2012-02-15 if time is blank, return 3000

**Parameters**

**coll** (*str*) – date in yyyy-mm-dd, 2012-02-15

**Returns**

**t** – fractional date, year + doy/365.25

**Return type**

float

`gnssrefl.gps.cdate2ydoys(coll)`

returns year and day of year from character date, e.g. ‘2012-02-15’

**Parameters**

**coll** (*str*) – date in yyyy-mm-dd, 2012-02-15

**Returns**

- **year** (*int*) – full year
- **doy** (*int*) – day of year

`gnssrefl.gps.cddis_download_2022B(filename, directory)`

Nth iteration of download code for CDDIS

**Parameters**

- **filename** (*str*) – name of the rinex file or orbit file
- **directory** (*str*) – where the file lives at CDDIS

`gnssrefl.gps.cddis_download_2022B_new(filename, directory)`

download code for CDDIS using https and password

**Parameters**

- **filename** (*str*) – name of the rinex file or orbit file
- **directory** (*str*) – where the file lives at CDDIS

`gnssrefl.gps.cddis_password()`

Picks up cddis userid and password that is stored in a pickle file in your REFL\_CODE/Files/passwords area If it does not exist, it asks you to input the values and stores them for you.

**Returns**

- **userid** (*str*) – cddis username
- **password** (*str*) – cddis password

`gnssrefl.gps.cddis_restriction(iyear, idoy, archive)`

CDDIS has announced a restructuring of their archive. After 6 months files are tarred. It would be ok for the code to accommodate this change, but it will have to come from the community. If six months has passed since you ran the code, a warning will come to the screen and the code will exit.

updated now that i realize BKG does the same thing

#### Parameters

- **iyear** (*int*) – year you want to download from CDDIS
- **idoy** (*int*) – day of year you want to download from CDDIS
- **archive** (*str*) – name of archive

#### Returns

**bad\_day** – if bad\_day is true, you cannot access high-rate data from CDDIS or BKG

#### Return type

bool

`gnssrefl.gps.char_month_converter(month)`

integer month to 3 character month

#### Parameters

**month** (*int*) – integer month (1-12)

#### Returns

**month** – three char month, uppercase

#### Return type

str

`gnssrefl.gps.checkEGM()`

Downloads and stores EGM96 file in REFL\_CODE/Files for use in refl\_zones

#### Returns

**foundfile** – whether EGM96 file was found (or installed) on your local machine

#### Return type

bool

`gnssrefl.gps.checkFiles(station, extension)`

apparently no one consistently checks for the Files directory existence. this is an attempt to fix that.

#### Parameters

- **station** (*str*) – 4 ch station ID
- **extension** (*str*) – subdirectory for results in \$REFL\_CODE/Files/station

`gnssrefl.gps.check_environ_variables()`

Checks to see if you have set the expected environment variables used in gnssrefl

`gnssrefl.gps.check_inputs(station, year, doy, snr_type)`

inputs to Lomb Scargle and Rinex translation codes are checked for sensibility. Returns true or false to code can exit.

#### Parameters

- **station** (*str*) – 4 ch station name
- **year** (*int*) – full year
- **doy** (*int*) – day of year

- **snr\_type** (*int*) – snr file type (e.g. 66)

**Returns**

**exitSys** – whether fatal error is trigger by a bad choice

**Return type**

bool

`gnssrefl.gps.check_navexistence(year, month, day)`

Check to see if you already have the nav file. Uncompresses it if necessary

**Parameters**

- **year** (*int*) – full year
- **month** (*int*) – month or doy if day is zero
- **day** (*int*) – day of month or 0

**Returns**

**foundit** – whether nav file has been found

**Return type**

boolean

`gnssrefl.gps.confused_obstimes(tvd)`

**Parameters**

**tvd** (*numpy array*) – results of LSP results

**Returns**

**modifiedjulian** – modified julian date values

**Return type**

numpy array of floats

`class gnssrefl.gps.constants`

Bases: object

**bei\_L2** = 1561.098

**bei\_L5** = 1176.45

**bei\_L6** = 1268.52

**bei\_L7** = 1207.14

**c** = 299792458

**fL1** = 1575.42

**fL2** = 1227.6

**fL5** = 1176.45

**gal\_L1** = 1575.42

**gal\_L5** = 1176.45

**gal\_L6** = 1278.7

**gal\_L7** = 1207.14

```

gal_L8 = 1191.795
mu = 3986005000000000.0
omegaEarth = 7.2921151467e-05
wL1 = 0.19029367279836487
wL2 = 0.24421021342456825
wL5 = 0.25482804879085386
wbL2 = 0.19203948631027648
wbL5 = 0.25482804879085386
wbL6 = 0.2363324646044209
wbL7 = 0.2483493695843067
wgL1 = 0.19029367279836487
wgL5 = 0.25482804879085386
wgL6 = 0.23445097208101978
wgL7 = 0.2483493695843067
wgL8 = 0.251547000952345

```

`gnssrefl.gps.dec31(year)`

Calculates the day of year for December 31

**Parameters**

**input** (*integer*) – year

**Returns**

**doy** – day of year for December 31

**Return type**

integer

`gnssrefl.gps.define_and_xz_snr(station, year, doy, snr)`

finds and checks for existence of a SNR file uncompresses if that is needed (xz or gz)

**Parameters**

- **station** (*str*) – station name, 4 characters
- **year** (*int*) – full year
- **doy** (*int*) – day of year
- **snr** (*int*) – kind of snr file (66,77, 88 etc)

**Returns**

- **fname** (*str*) – full name of the SNR file
- **fname2** (*str*) – no longer used but kept for backwards capability
- **snre** (*bool*) – whether the file exists or not

`gnssrefl.gps.define_quick_filename(station, year, doy, snr)`

defines SNR File name

**Parameters**

- **station** (*str*) – 4 ch station name
- **year** (*int*) – full year
- **doy** (*int*) – day of year
- **snr** (*int*) – snr file type (66,88, etc)

**Returns**

**f** – SNR filename

**Return type**

str

`gnssrefl.gps.diffraction_correction(el_deg, temp=20.0, press=1013.25)`

Computes and return the elevation correction for refraction in the atmosphere such that the elevation of the satellite plus the correction is the observed angle of incidence.

Based on an empirical model by G.G. Bennet. This code was provided by Chalmers Group, Joakim Strandberg and Thomas Hobiger Bennett, G. G. The calculation of astronomical refraction in marine navigation. Journal of Navigation 35.02 (1982): 255-259.

**Parameters**

- **el\_deg** (*array\_like*) – A vector of true satellite elevations in degrees for which the correction is calculated.
- **temp** (*float, optional*) – Air temperature at ground level in degrees celsius, default 20 C.
- **press** (*float, optional*) – Air pressure at ground level in hPa, default 1013.25 hPa.

**Returns**

**corr\_el\_deg** – The elevation correction in degrees.

**Return type**

1d-array

`gnssrefl.gps.doy2ymd(year, doy)`

**Parameters**

- **year** (*int*) –
- **doy** (*int*) – day of year

**Returns**

**d**

**Return type**

datetime object

`gnssrefl.gps.elev_angle(up, RecSat)`

computes satellite elevation angle

**Parameters**

- **up** (*3 vector float*) – unit vector in the up direction
- **RecSat** (*3 vector numpy*) – Cartesian vector pointing from receiver to satellite in meters



**Returns**

**angle** – elevation angle in radians

**Return type**

float

`gnssrefl.gps.fday2mjd(year, fday)`

calculates modified julian day from year and fractional day of year

**Parameters**

- **year** (*int*) – full year
- **fday** (*float*) – fractional day of year

**Returns**

**mjd** – modified julian day

**Return type**

float

`gnssrefl.gps.final_gfz_orbits(year, month, day)`

downloads gfz final orbit and stores in \$ORBITS

**Parameters**

- **year** (*int*) – full year
- **month** (*int*) – month or day of year if day is set to zero
- **day** (*int*) – day of month

**Returns**

- **littlename** (*str*) – orbit filename, fdir, foundit
- **fdir** (*str*) – directory where the orbit file is stored locally
- **foundit** (*bool*) – whether the file was found

`gnssrefl.gps.findConstell(cc)`

determine constellation integer value

**Parameters**

**cc** (*string is one character (from rinex satellite line)*) –

**constellation definition:**

G : GPS R : Glonass E : Galileo C : Beidou

**Returns**

**out** – value added to satellite number for our system, 0 for GPS, 100 for Glonass, 200 for Galileo, 300 for everything else

**Return type**

integer

`gnssrefl.gps.find_satlist_wdate(f, snrExist, year, doy)`

find satellite list for a given frequency and date

**Parameters**

- **f** (*integer*) – frequency
- **snrExist** (*numpy array, bool*) – tells you if a signal is (potentially) legal
- **year** (*int*) – full year

- **doy** (*int*) – day of year

**Returns**

- **satlist** (*numpy list of integers*) – satellites to use
- **june 24, 2021** (*updated for SVN78*)

`gnssrefl.gps.freq_out(x, ofac, hifac)`

**Parameters**

- **x** (*numpy array*) – sine(elevation angle)
- **ofac** (*float*) – oversampling factor
- **hifac** (*float*) – how far to calculate RH frequencies (in meters)

**Returns**

**pd** – frequencies

**Return type**

float numpy arrays

`gnssrefl.gps.ftitle(freq)`

makes a frequency title for plots

**Parameters**

**freq** (*int*) – GNSS frequency

**Returns**

**returnf** – nice string for the constellation/frequency for the title of a plot

**Return type**

str

`gnssrefl.gps.ga_highrate(station9, year, doy, dec, deleteOld=True)`

Attempts to download highrate RINEX from GA

**Parameters**

- **station9** (*str*) – nine character station name appropriate for rinex 3
- **year** (*int*) – full year
- **doy** (*int*) – day of year
- **dec** (*int*) – decimation value. 1 or 0 means no decimation
- **deleteOld** (*bool*) – whether to delete old rinex 3 files

**Returns**

- **rinex2** (*string*) – rinex2 filename created by merging 96 files!
- **fxist** (*boolean*) – whether a rinex2 file was successfully created

`gnssrefl.gps.gbm_orbits_direct(year, month, day)`

downloads gfz multi-gnss orbits, aka gbm orbits, directly from GFZ. thus avoids CDDIS. it first checks to see if you have the files online. both version of the long name.

**Parameters**

- **year** (*int*) – full year
- **month** (*int*) – month number or day of year if day is set to zero

- **day** (*int*) – calendar day of month

`gnssrefl.gps.geoidCorrection(lat, lon)`

Calculates the EGM96 geoid correction

**Parameters**

- **lat** (*float*) – latitude, degrees
- **lon** (*float*) – longitude, degrees

**Returns**

**geoidC** – geoid correction in meters

**Return type**

float

`gnssrefl.gps.getMJD(year, month, day, fract_hour)`

**Parameters**

- **year** (*int*) –
- **month** (*int*) –
- **day** (*int*) –
- **fract\_hour** (*float*) – hour (fractional)

**Returns**

**mjd** – modified julian day

**Return type**

float

`gnssrefl.gps.get_cddis_navfile(navfile, cyyyy, cyy, cday)`

Tries to download navigation file from CDDIS Renames it to my convention (auto0010.22n)

**Parameters**

- **navfile** (*str*) – name of GPS broadcast orbit file
- **cyyyy** (*str*) – 4 char year
- **cyy** (*str*) – 2 char year
- **cday** (*str*) – 3 char day of year

**Returns**

**navfile** – full path of the stored navigation file

**Return type**

str

`gnssrefl.gps.get_esa_navfile(cyyyy, cday)`

downloads GPS broadcast navigation file from ESA tries both Z and gz compressed

**Parameters**

- **cyyyy** (*str*) – 4 char year
- **cday** (*str*) – 3 char day of year

**Returns**

**fstatus** – whether file was found or not

**Return type**

bool

`gnssrefl.gps.get_noaa_obstimes(t)`

Needs to be fixed for new file structure

**Parameters**`t` (*list of integers*) – year, month, day, hour, minute, second**Returns**`obstimes`**Return type**

datetime

`gnssrefl.gps.get_noaa_obstimes_plus(t)`

given a list of time tags (y,m,d,h,m,s), it calculates datetime objects and modified julian days

**Parameters**`t` (*numpy array*) – our water level format where year, month, day, hour, minute, second are in the first columns**Returns**

- `obstimes` (*datetime obj*) – timetags
- `modjulian` (*numpy array of floats*) – modified julian date array

`gnssrefl.gps.get_obstimes(tvd)`

Calculates datetime objects for times associated with LSP results file contents, i.e. the variable created when you read in the results file.

**Parameters**`tvd` (*numpy array*) – results of LSP results**Returns**`obstimes` – datetime objects**Return type**

numpy array

`gnssrefl.gps.get_obstimes_plus(tvd)`

send a LSP results file, so the variable created when you read in the results file. return obstimes for matplotlib plotting purposes 2022jun10 - added MJD output

See `get_obstimes``gnssrefl.gps.get_ofac_hifac(elevAngles, cf, maxH, desiredPrec)`

Computes two factors - ofac and hifac - that are inputs to the Lomb-Scargle Periodogram code. We follow the terminology and discussion from Press et al. (1992) in their LSP algorithm description.

**Parameters**

- `elevAngles` (*numpy of floats*) – vector of satellite elevation angles in degrees
- `cf` (*float*) – (L-band wavelength/2 ) in meters
- `maxH` (*int*) – maximum LSP grid frequency in meters
- `desiredPrec` (*float*) – the LSP frequency grid spacing in meters i.e. how precise you want the LSP reflector height to be estimated

**Returns**

- **ofac** (*float*) – oversampling factor
- **hifac** (*float*) – high-frequency factor

`gnssrefl.gps.get_orbits_setexe(year, month, day, orbtype, fortran)`

picks up and stores orbits as needed. It also sets executable location for translation (gpsonly vs multignss)

#### Parameters

- **year** (*int*) – full year
- **month** (*int*) – calendar month
- **day** (*int*) – calendar day
- **orbtype** (*str*) – orbit source, e.g. nav, gps...
- **fortran** (*bool*) – whether you are using fortran code for translation

#### Returns

- **foundit** (*bool*) – whether orbit file was found
- **f** (*str*) – name of the orbit file
- **orbidir** (*str*) – location of the orbit file
- **snrex** (*str*) – location of SNR executable. only relevant for fortran users

`gnssrefl.gps.get_sopac_navfile(navfile, cyyyy, cyy, cdoy)`

downloads navigation file from SOPAC

#### Parameters

- **navfile** (*string*) – name of GPS broadcast orbit file
- **cyyyy** (*string*) – 4 char year
- **cyy** (*string*) – 2 char year
- **cdoy** (*string*) – 3 char day of year

#### Returns

**navfile** – should be the same name as input. not logical! I have no idea why i did it this way.

#### Return type

string

`gnssrefl.gps.get_sopac_navfile_cron(yyyy, doy)`

downloads navigation file from SOPAC to be used in a cron job

#### Parameters

- **yyyy** (*int*) – full year
- **doy** (*int*) – day of year

#### Returns

**filefound** – whether file is found

#### Return type

bool

`gnssrefl.gps.getnavfile(year, month, day)`

picks up nav file and stores it in the ORBITS directory

#### Parameters

- **year** (*int*) – full year
- **month** (*int*) – if day is zero, the month value is really the day of year
- **day** (*int*) – day of the month

**Returns**

- **navname** (*string*) – name of navigation file
- **navdir** (*string*) – location of where the nav file should be stored
- **foundit** (*bool*) – whether the file was found

`gnssrefl.gps.getnavfile_archive(year, month, day, archive)`

picks up nav file from a specific archive and stores it in the ORBITS directory

**Parameters**

- **year** (*integer*) – full year
- **month** (*int*) – calendar month, or day of year
- **day** (*int*) – day of the month, or zero
- **archive** (*str*) – name of the GNSS archive. currently allow sopac and esa

**Returns**

- **navname** (*str*) – name of navigation file (should always be auto???0.yyn, so unclear to me why it is sent)
- **navdir** (*str*) – location of where the file has been stored
- **foundit** (*bool*) – whether the file was found

`gnssrefl.gps.getseries(site)`

originally from brendan crowell. picks up two UNR time series - stores in subdirectory called tseries input is station name (four character, lower case)

`gnssrefl.gps.getsp3file(year, month, day)`

retrieves IGS sp3 precise orbit file from CDDIS

**Parameters**

- **year** (*integer*) – full year
- **month** (*integer*) – calendar month
- **day** (*integer*) – calendar day

**Returns**

- **name** (*str*) – filename for the orbits
- **fdir** (*str*) – directory for the orbits

`gnssrefl.gps.getsp3file_flex(year, month, day, pCtr)`

retrieves sp3files returns the name of the orbit file and its directory from CDDIS only gets the old-style filenames

**Parameters**

- **year** (*integer*) –
- **month** (*integer*) –
- **day** (*integer*) –

- **pCtr** (*string*) – 3 character orbit processing center

#### Returns

- **name** (*str*) – filename for the orbits
- **fdir** (*str*) – directory for the orbits
- **fexist** (*bool*) – whether the orbit file was successfully found

`gnssrefl.gps.getsp3file_mgex(year, month, day, pCtr)`

retrieves MGEX sp3 orbit files

#### Parameters

- **year** (*integer*) –
- **month** (*integer*) –
- **day** (*integer*) –
- **pCtr** (*string*) – name of the orbit center

#### Returns

- **name** (*str*) – orbit filename
- **fdir** (*str*) – file directory
- **foundit** (*bool*)

`gnssrefl.gps.gfz_version()`

Finds location of the gfzrn executable

#### Returns

**gfzv** – name/location of gfzrn executable

#### Return type

str

`gnssrefl.gps.glonass_channels(f, prn)`

Retrieves appropriate wavelength for a given Glonass satellite

#### Parameters

- **f** (*int*) – frequency( 101 or 102)
- **prn** (*int*) – satellite number

#### Returns

- **l** (*float*) – wavelength for glonass satellite in meters
- *logic from Simon Williams*

`gnssrefl.gps.gnssSNR_version()`

Finds location of the GNSS to SNR executable

#### Returns

**gpse** – location of gnssSNR executable

#### Return type

str

`gnssrefl.gps.gpsSNR_version()`

Finds location of the gps to SNR executable

**Returns**

**gpse** – location of gpsSNR executable

**Return type**

str

`gnssrefl.gps.hatanaka_version()`

Finds the Hatanaka decompression executable

**Returns**

**hatanakav** – name/location of hatanaka executable

**Return type**

str

`gnssrefl.gps.hatanaka_warning()`

**Return type**

warning about missing Hatanaka executable

`gnssrefl.gps.highrate_nz(station, year, month, day)`

NO LONGER SUPPORTED picks up a high-rate RINEX 2.11 file from GNS New zealand requires teqc to convert/merge the files

**Parameters**

- **station** (*str*) – station name
- **year** (*int*) – full year
- **month** (*int*) – month or day of year
- **day** (*int*) – day or zero

`gnssrefl.gps.ign_orbits(filename, directory, year)`

Downloads sp3 files from the IGN archive

**Parameters**

- **filename** (*str*) – name of the sp3 file
- **directory** (*str*) – location of orbits at the IGN
- **year** (*int*) – full year

**Returns**

**foundit** – whether sp3 file was found

**Return type**

bool

`gnssrefl.gps.ign_rinex3(station9ch, year, doy, srate)`

Downloads a RINEX 3 file from IGN

**Parameters**

- **station9ch** (*str*) – 9 character station name
- **year** (*int*) – full year
- **doy** (*int*) – day of year
- **srate** (*int*) – sample rate



**Returns**

**fexist** – whether file was downloaded

**Return type**

bool

`gnssrefl.gps.igsname(year, month, day)`

returns the name of an IGS orbit file

**Parameters**

- **year** (*integer*) – four character year
- **month** (*integer*) –
- **day** (*integer*) –

**Returns**

- **name** (*str*) – IGS orbit name
- **clockname** (*string*) – COD clockname

`gnssrefl.gps.inout(c3gz)`

Takes a Hatanaka rinex3 file that has been gzipped gunzips it and decompresses it

**Parameters**

**c3gz** (*string*) – name of a gzipped hatanaka compressed RINEX 3 filename

**Returns**

- **translated** (*boolean*) – whether file was successfully translated or not
- **rnex** (*string*) – filename of the uncompressed and de-Hatanaka'ed RINEX file

`gnssrefl.gps.is_it_legal(freq)`

checks whether the frequency list set by the user in gnssir is legal

**Parameters**

- **freq** (*list of integers*) – frequencies you want to check
- **Returns** –
- ----- –
- **legal** (*bool*) – whether it is legal or not

`gnssrefl.gps.kgpsweek(year, month, day, hour, minute, second)`

Calculates GPS week and GPS second of the week There is another version that works on character string. I think (kgpsweekC)

**Examples**

`kgpsweek(2023,1,1,0,0,0)`

returns 2243 and 0

**Parameters**

- **year** (*int*) – full year
- **month** (*int*) – calendar month
- **day** (*int*) – calendar day

- **hour** (*int*) – hour of the Day (gps time)
- **minute** (*int*) – minutes
- **second** (*int*) – seconds

**Returns**

- **GPS\_wk** (*int*) – GPS week
- **GPS\_sec\_wk** (*int*) – GPS second of the week

`gnssrefl.gps.kgpsweekC(z)`

converts RINEX timetag line into integers/float

**Parameters**

**z** (*str*) – timetag from rinex file (YY MM DD MM SS.SSSS )

**Returns**

- **gpsw** (*integer*) – GPS week
- **gpss** (*integer*) – GPS seconds

`gnssrefl.gps.l2c_l5_list(year, doy)`

Creates a satellite list of L2C and L5 transmitting satellites for a given year/doy

**Parameters**

- **year** (*int*) – full year
- **doy** (*integer*) – day of year

**Returns**

- **l2csatlist** (*numpy array (int)*) – satellites possibly transmitting L2C
- **l5satlist** (*numpy array (int)*) – satellites possibly transmitting L5

`gnssrefl.gps.llh2xyz(lat, lon, height)`

converts llh to Cartesian values

**Parameters**

- **lat** (*float*) – latitude in degrees
- **lon** (*float*) – longitude in degrees
- **height** (*float*) – ellipsoidal height in meters

**Returns**

- **x** (*float*) – X coordinate (m)
- **y** (*float*) – Y coordinate (m)
- **z** (*float*) – Z coordinate (m)
- **Ref** (*Decker, B. L., World Geodetic System 1984,*)
- *Defense Mapping Agency Aerospace Center.*
- *modified from matlab version kindly provided by CCAR*

`gnssrefl.gps.make_azim_choices(alist)`

not used yet

#### Parameters

- **alist** (*list of floats*) – azimuth pairs - must be even number of values, i.e. [amin1, amax1, amin2, amax2]
- **azval** (*list of floats*) – azimuth regions for lomb scargle periodograms

`gnssrefl.gps.make_nav_dirs/yyyy)`

input year and it makes sure output directories are created for orbits

#### Parameters

**yyyy** (*int*) – year

`gnssrefl.gps.make_snrdir(year, station)`

makes various directories needed for SNR file/analysis outputs

#### Parameters

- **year** (*int*) – full year
- **station** (*str*) – 4 ch station name

`gnssrefl.gps.mjd(y, m, d, hour, minute, second)`

calculate the integer part of MJD and the fractional part.

#### Parameters

- **year** (*int*) – full year
- **month** (*int*) – calendar month
- **day** (*int*) – calendar day
- **hour** (*int*) – hour of day
- **minute** (*int*) – minute of the day
- **second** (*int*) – second of the day

#### Returns

- **mjd** (*float*) – modified julian day of y-m-d
- **fracDay** (*float*) – fractional day
- **using information from [http](http://infohost.nmt.edu/~shipman/soft/sidereal/ims/web/MJD-fromDatetime.html)** (*//infohost.nmt.edu/~shipman/soft/sidereal/ims/web/MJD-fromDatetime.html*)

`gnssrefl.gps.mjd_more(mmjd)`

This is not working yet.

#### Parameters

**mmjd** (*float*) – mod julian date

#### Returns

- **year** (*int*) – full year
- **mm** (*int*) – month
- **dd** (*int*) – day
- **doy** (*int*) – day of year

`gnssrefl.gps.mjd_to_date(jd)`

<https://gist.github.com/jiffyclub/1294443>

Converts Modified Julian Day to y,m,d

**Algorithm from Practical Astronomy with your Calculator or Spreadsheet**

4th ed., Duffet-Smith and Zwart, 2011.

**Parameters**

**jd** (*float*) – Julian Day

**Returns**

- **year** (*int*) – Year as integer. Years preceding 1 A.D. should be 0 or negative. The year before 1 A.D. is 0, 10 B.C. is year -9.
- **month** (*int*) – Month as integer, Jan = 1, Feb. = 2, etc.
- **day** (*float*) – Day, may contain fractional part.

`gnssrefl.gps.month_converter(month)`

brendan gave this to me - give it a 3 char month, returns integer

`gnssrefl.gps.more_confused_obstimes(tvd)`

**Parameters**

**tvd** (*numpy array of floats*) – lsp results from a loadtxt command

**Returns**

**modifiedjulian** – mjd values

**Return type**

numpy array of floats

`gnssrefl.gps.myfavoritegpsobs()`

returns list of GPS only SNR obs needed for gfzrn.

`gnssrefl.gps.myfavoriteobs()`

returns list of SNR obs needed for gfzrn.

`gnssrefl.gps.myfindephem(week, sweek, ephemeris, prn)`

# inputs are gps week, seconds of week # ephemerides and PRN number # returns the closest ephemeris block after the epoch # if one does not exist, returns the first one

`gnssrefl.gps.myreadnav(file)`

**Parameters**

- **file** (*str*) – nav filename
- **blocks** (*output is complicated - broadcast ephemeris*) –

`gnssrefl.gps.myscan(rinexfile)`

stripping the header code came from pyrinex. data are stored into a variable called table columns 0,1,2 are PRN, GPS week, GPS seconds, and observables rows are the different observations. these should be stored properly - this is a kluge

`gnssrefl.gps.nav_name(year, month, day)`

returns the name and location of the navigation file

**Parameters**

- **year** (*integer*) –
- **month** (*integer*) –
- **day** (*integer*) –

**Returns**

- **navfilename** (*str*) – name of the navigation file
- **navfiledir** (*str*) – local directory where navigation file will be stored

`gnssrefl.gps.navfile_retrieve(navfile, cyyyy, cyy, cdoy)`

retrieves navfile from either SOPAC or CDDIS

**Parameters**

- **navfile** (*str*) – name of the broadcast orbit file
- **cyyyy** (*str*) – 4 character yaer
- **cyy** (*string*) – 2 character year
- **cdoy** (*str*) – 3 character day of year

**Returns**

**FileExists** – whether the file was found

**Return type**

bool

`gnssrefl.gps.new_rinex3_rinex2(r3_filename, r2_filename, dec=1, gpsonly=False)`

This code translates a RINEX 3 file into a RINEX 2.11 file. It is assumed that the gfzrnX exists and that the RINEX 3 file is Hatanaka uncompressed or compressed.

**Parameters**

- **r3\_filename** (*str*) – RINEX 3 format filename. Either Hatanaka compressed or uncompressed allowed
- **r2\_filename** (*str*) – RINEX 2.11 file
- **dec** (*integer*) – decimation factor. If 0 or 1, no decimation is done.
- **gpsonly** (*bool*) – whether you want only GPS signals. Default is false

**Returns**

**fxists** – whether the RINEX 2.11 file was created and exists

**Return type**

bool

`gnssrefl.gps.nextdoy(year, doy)`

given a year/doy returns the subsequent year/doy

**Parameters**

- **year** (*int*) – day of year
- **doy** (*int*) – day of year

**Returns**

- **nyear** (*int*) – next year
- **ndoy** (*int*) – next day of year

`gnssrefl.gps.nicerTime(UTCtime)`

Converts fractional time (hours) to HH:MM

**Parameters**

**UTCtime** (*float*) – fractional hours of the day

**Returns**

**T** – output as HH:MM

**Return type**

str

`gnssrefl.gps.norm(vect)`

calculates magnitude of a vector

**Parameters**

**vect** (*float*) – vector

**Returns**

**nv** – norm of vect

**Return type**

float

`gnssrefl.gps.open_outputfile(station, year, doy, extension)`

opens output file in REFL\_CODE/year/results/station/extension directory

**Parameters**

- **station** (*str*) – 4 ch station name
- **year** (*int*) – full year
- **doy** (*int*) – day of year
- **extension** (*str*) – analysis extension name (for storage of results)

**Returns**

**fileID**

**Return type**

?

`gnssrefl.gps.open_plot(plt_screen)`

is this used?

simple code to open a figure, called by gnssIR\_lomb

`gnssrefl.gps.orbfile_cddis(name, year, secure_file, secure_dir, file2)`

tries to download a file from a directory at CDDIS which it then stores it the year directory (with a given name)

**Parameters**

- **name** (*str*) – the name of the orbit file you want to download from CDDIS
- **year** (*int*) – full year
- **secure\_file** (*str*) – name of the file at CDDIS
- **secure\_dir** (*str*) – where the file lives at CDDIS
- **file2** (*str*) – name without the compression???

**Returns**

- **foundit** (*bool*) – whether the file was found
- *now checks that file size is not zero. allows old file name downloads*

`gnssrefl.gps.prevdoy(year, doy)`

Given year and doy, return previous year and doy

#### Parameters

- **year** (*int*) – full year
- **doy** (*int*) – day of year

#### Returns

- **pyear** (*int*) – previous year
- **pday** (*int*) – previous day of year

`gnssrefl.gps.print_file_stats(ele, sat, s1, s2, s5, s6, s7, s8, e1, e2)`

inputs

ele

sat

s1

s2

`gnssrefl.gps.propagate(week, sec_of_week, ephem)`

inputs are GPS week, seconds of the week, and the appropriate ephemeris block from the navigation message  
returns the x,y,z, coordinates of the satellite and relativity correction (also in meters), so you add, not subtract

`gnssrefl.gps.queryUNR_modern(station)`

Queries the UNR database for station coordinates that has been stored in sql. downloads it if necessary

#### Parameters

**station** (*str*) – 4 character station name

#### Returns

- **lat** (*float*) – latitude in degrees (zero if not found)
- **lon** (*float*) – longitude in degrees (zero if not found)
- **ht** (*float*) – ellipsoidal ht in meters (zero if not found)

`gnssrefl.gps.quick_plot(plt_screen, gj, station, pltname, f)`

inputs plt\_screen variable (1 means go ahead) and integer variable gj which if > 0 there is something to plot also  
station name for the title pltname is png filename, if requested

`gnssrefl.gps.quickazel(gweek, gpss, sat, recv, ephemdata, localup, East, North)`

assumes you have read in the broadcast ephemeris, know where your receiver is and the time (gps week, second of week)

`gnssrefl.gps.quickp(station, t, sealevel)`

makes a quick plot of sea level prints the plot to the screen - it does not save it.

#### Parameters

- **station** (*str*) – station name
- **t** (*numpy array in datetime format*) – time of the sea level observations UTC
- **sealevel** (*list of floats*) – meters (unknown datum)

`gnssrefl.gps.rapid_gfz_orbits(year, month, day)`

downloads gfz rapid orbit and stores in \$ORBITS locally

**Parameters**

- **year** (*int*) – full year
- **month** (*int*) – month or day of year if day is set to zero
- **day** (*int*) – day of month

**Returns**

- **littlename** (*str*) – name of the orbit file
- **fdir** (*str*) – name of the file directory where orbit is stored
- **foundit** (*bool*) – whether file was found

`gnssrefl.gps.read_files(year, month, day, station)`

`gnssrefl.gps.read_simon_williams(filename, outfilename)`

Reads a PSMSL file and creates a new file in the standard format I use for tide gauge data in gnssrefl

**Parameters**

- **filename** (*str*) – datafile of GNSS based water level measurements from the archive at PSMSL created by Simon Williams
- **outfilename** (*str*) – where the rewritten data will go

**Returns**

- **outobstimes** (*datetime array*) – time of observations
- **outmjd** (*numpy array of floats*) – modified julian day
- **outsealevel** (*numpy array of floats*) – sea level, meters
- **prn** (*numpy array of integers*) – satellite numbers
- **fr** (*numpy array of integers*) – frequency
- **az** (*numpy array of floats*) – azimuth (degrees)

`gnssrefl.gps.read_sp3(file)`

borrowed from Ryan Hardy, who got it from David Wiese ...

`gnssrefl.gps.read_sp3file(file_path)`

input: file\_path is the sp3file name this code is from Joakim Strandberg I believe. It is for the python only version of the translator, which should be deprecated

**Returns**

- **sp3** (*ndarray*)
- *columns are satnum, gpsweek, gps\_sow, x,y,z*
- *x,y,z are in meters*
- *satnum has 0, 100, 200, 300 added for gps, glonass, galileo,beidou,*
- *respectively. all other satellites are ignored*



`gnssrefl.gps.removeDC(dat, satNu, sat, ele, pele, azi, az1, az2, edot, seconds)`

remove direct signal using given elevation angle (pele) and azimuth (az1,az2) constraints, return x,y as primary used data and windowed azimuth, time, and edot removed zero points, which 10^0 have value 1. used 5 to be sure?

#### Parameters

- **dat** (*numpy array of floats*) – SNR data
- **satNu** (*float*) – requested satellite number
- **sat** (*numpy array of floats*) – satellite numbers
- **ele** (*numpy array of floats*) – elevation angles, deg
- **pele** (*list of floats*) – min and max elevation angles (deg)
- **azi** (*numpy array of floats*) – azimuth angle, deg
- **az1** (*float*) – minimum azimuth angle (deg)
- **az2** (*float*) – maximum azimuth angle (deg)
- **edot** (*numpy array of floats*) – derivative elevation angle (deg/sec)
- **seconds** (*numpy array of floatas*) – seconds of the day

#### Returns

- **x** (*numpy array of floats*) – sine of elevation angle ( i believed)
- **y** (*numpy array of floats*) – SNR data in lineer units with DC component removed
- **sat** (??) – not sure why this is sent and returned
- **azi** (*numpy array of flaots*) – azimuth angles
- **seconds** (*numpy array of flaots*) – seconds of the day
- **edot** (*numpy array of floats*) – derivative of elevation angle

`gnssrefl.gps.result_directories(station, year, extension)`

Creates directories for results

#### Parameters

- **station** (*str*) – 4 ch station name
- **year** (*int*) – full year
- **extension** (*str*) – subdirectory for results (used for analysis strategy)

`gnssrefl.gps.rewrite_UNR_highrate(fname, station, year, doy)`

takes a filename from was already retrieved? from UNReno, reads it, rewrites as all numbers for other uses. no header, but year, month, day, day of year, seconds vertical, east, north the latter three are in meters stores in \$REFL\_CODE/yyyy/pos/station

`gnssrefl.gps.rewrite_tseries(station)`

given a station name, look at a daily blewitt position (ENV) file and write a new file that is more human friendly

#### Parameters

**station** (*str*) – 4 character station name

`gnssrefl.gps.rewrite_tseries_igs(station)`

given a station name, look at a daily blewitt position (ENV) file and write a new file that is less insane to understand

`gnssrefl.gps.rewrite_tseries_wrapids(station)`

given a station name, look at a daily blewitt position (ENV) file and write a new file that is less insane to understand

`gnssrefl.gps.rinex3_nav(year, month, day)`

not sure what this does!

`gnssrefl.gps.rinex_ga_highrate(station, year, month, day)`

no longer supported -

#### Parameters

- **station** (*str*) – 4 character station ID, lowercase
- **year** (*int*) – full year
- **month** (*int*) – calendar month
- **day** (*integer*) – day of the month

`gnssrefl.gps.rinex_jp(station, year, month, day)`

Picks up RINEX file from Japanese GSI GeoNet archive URL : <https://www.gsi.go.jp/ENGLISH/index.html>

#### Parameters

- **station** (*str*) – station name
- **year** (*int*) – full year
- **month** (*int*) – month or day of year
- **day** (*int*) – day of month or zero

`gnssrefl.gps.rinex_name(station, year, month, day)`

Defines rinex 2.11 file name

#### Parameters

- **station** (*str*) – 4 character station ID
- **year** (*int*) – full year
- **month** (*int*) –
- **day** (*int*) –

#### Returns

- **fnameo** (*str*) – RINEX 2.11 name
- **fnamed** – RINEX 2.11 name, Hatanaka compressed

`gnssrefl.gps.rinex_nrcan_highrate(station, year, month, day)`

picks up 1-Hz RINEX 2.11 files from NRCAN requires gfzrnz or teqc to merge the 15 minute files

#### Parameters

- **station** (*string*) – 4 character station name
- **year** (*integer*) – year
- **month** (*integer*) – month or day of year if day is set to zero
- **day** (*integer*) – day

`gnssrefl.gps.rinex_unavco(station, year, month, day)`

This is being used by the vegetation code picks up a RINEX 2.11 file from unavco low-rate area requires Hatanaka code

#### Parameters

- **station** (*str*) – 4 ch station name
- **year** (*integer*) – full year
- **month** (*integer*) – month or day of year
- **day** (*integer*) – day of month or zero

`gnssrefl.gps.rinex_unavco_highrate(station, year, month, day)`

picks up a 1-Hz RINEX 2.11 file from unavco.

#### Parameters

- **station** (*str*) – 4 ch station name
- **year** (*int*) –
- **month** (*intr*) –
- **day** (*int*) –

`gnssrefl.gps.rot3(vector, angle)`

#### Parameters

- **vector** (*3 vector*) – float
- **angle** (*float*) – radians

#### Returns

**vector2** – float, original vector rotated by angle

#### Return type

3 vector

`gnssrefl.gps.save_plot(plotname)`

save plot and send location info to the screen

#### Parameters

**plotname** (*str*) – name of output figure file

`gnssrefl.gps.set_subdir(subdir)`

make sure that subdirectory exists for output files should return the directory name ...

#### Parameters

**subdir** (*str*) – subdirectory in \$REFL\_CODE/Files

`gnssrefl.gps.snr_exist(station, year, doy, snrEnd)`

check to see if the SNR file already exists uncompresses if necessary (gz or xz)

#### Parameters

- **station** (*str*) – four character station name
- **year** (*int*) – full year
- **doy** (*int*) – day of year
- **snrEnd** (*str*) – 2 character snr type, i.e. 66, 99

**Returns**

**snre** – whether SNR file exists.

**Return type**

boolean

`gnssrefl.gps.snr_name(station, year, month, day, option)`

Defines SNR filename

**Parameters**

- **station** (*str*) – 4 ch station name
- **year** (*int*) –
- **month** (*int*) –
- **day** (*int*) –
- **option** (*int*) – snr filename delimiter, i.e. 66

**Returns**

**fname** – snr filename

**Return type**

string

`gnssrefl.gps.sp3_name(year, month, day, pCtr)`

defines old-style sp3 name

**Parameters**

- **year** (*int*) –
- **month** (*int*) –
- **day** (*int*) –
- **pCtr** (*str*) – Orbit processing center

**Returns**

- **sp3name** (*str*) – old-style (lowercase) IGS name for sp3 file
- **sp3dir** (*str*) – where file is stored locally

`gnssrefl.gps.store_orbitfile(filename, year, orbtype)`

Stores orbit files locally

**Parameters**

- **filename** (*str*) – orbit filename
- **year** (*int*) – full year
- **orbtype** (*str*) – kind of orbit (nav or sp3)

**Returns**

**xdir** – local directory where the orbit belongs

**Return type**

str

`gnssrefl.gps.store_snrfile(filename, year, station)`

move an snr file to the right place

**Parameters**

- **filename** (*str*) – name of SNR file
- **year** (*int*) – full year
- **station** (*str*) – 4 ch station name

`gnssrefl.gps.strip_compute(x, y, cf, maxH, desiredP, pfitV, minH)`

strips snr data

#### Parameters

- **x** (*numpy array*) – elevation angles in degrees
- **y** (*numpy array*) – SNR data
- **cf** (*float*) – scale factor for given frequency
- **maxH** (*float*) – maximum reflector height in meters
- **desiredP** (*float*) – precision of Lomb Scargle in meters
- **pfitV** (*integer*) – polynomial order for DC model
- **minH** (*float*) – minimum reflector height in meters

#### Returns

- **maxF** (*float*) – maximum Reflector height (meters)
- **maxAmp** (*float*) – amplitude of periodogram
- **eminObs** (*float*) – minimum observed elevation angle in degrees
- **emaxObs** (*float*) – maximum observed elevation angle in degrees
- **riseSet** (*integer*) – 1 for rise and -1 for set
- **px** (*numpy array*) – periodogram, x-axis, RH, meters
- **pz** (*numpy array*) – periodogram, y-axis, volts/volts

`gnssrefl.gps.teqc_version()`

Finds location of the teqc executable

#### Returns

**gpse** – location of teqc executable

#### Return type

str

`gnssrefl.gps.translate_dates(year, month, day)`

i do not think this is used

`gnssrefl.gps.ultra_gfz_orbits(year, month, day, hour)`

downloads rapid GFZ sp3 file and stores them in \$ORBITS

#### Parameters

- **year** (*int*) – full year
- **month** (*int*) – month or day of year
- **day** (*int*) – day or if set to 0, then month is really day of year
- **hour** (*int*) – hour of the day

#### Returns

- **littlename** (*str*) – name of the orbit file
- **fdir** (*str*) – name of the file directory where orbit is stored
- **foundit** (*bool*) – whether file was found

`gnssrefl.gps.up(lat, lon)`

returns the up unit vector, and local east and north unit vectors needed for azimuth calc.

**Parameters**

- **latitude** (*float*) – radians
- **longitude** (*float*) – radians

**Returns**

- **East** (*three vector*) – local transformation unit vector
- **North** (*three vector*) – local transformation unit vector

`gnssrefl.gps.update_plot(plt_screen, x, y, px, pz)`

is this used?

**plt\_screen**

[int] 1 means update the plot

**x**

[numpy array of floats] elevation angles (deg)

**y**

[numpy array of floats] SNR data, volts/volts

**px**

[numpy array of floats] periodogram, x-axis (meters)

**pz**

[numpy array of floats] periodogram, y-axis

`gnssrefl.gps.update_quick_plot(station, f)`

updates plot in quickLook

**Parameters**

- **station** (*str*) – 4 ch name
- **f** (*int*) – frequency

`gnssrefl.gps.warn_and_exit(snrexex, fortran)`

if the GNSS/GPS to SNR executable does not exist, exit

**Parameters**

- **snrexex** (*str*) – name of the executable
- **fortran** (*bool*) – whether fortran is being used for translation

`class gnssrefl.gps.wgs84`

Bases: object

wgs84 parameters for Earth radius and flattening

**a = 6378137.0**

**e = 0.08181919084262149**

**f = 0.0033528106647474805**

`gnssrefl.gps.window_data(s1, s2, s5, s6, s7, s8, sat, ele, azi, seconds, edot, f, az1, az2, e1, e2, satNu, pfitV, pele, screenstats)`

window the SNR data for a given satellite azimuth and elevation angle range

also calculates the scale factor for various GNSS frequencies. currently returns meanTime in UTC hours and mean azimuth in degrees cf, which is the wavelength/2 currently works for GPS, GLONASS, GALILEO, and Beidou new: pele are the elevation angle limits for the polynomial fit. these are applied before you start windowing the data

#### Parameters

- **s1** (*numpy array*) – SNR L1 data, floats
- **s2** (*numpy array*) – SNR L2 data, floats
- **s5** (*numpy array*) – SNR L5 data
- **s6** (*numpy array floats*) – SNR L6 data
- **s7** (*numpy array floats*) – SNR L7 data
- **s8** (*numpy array floats*) – SNR L8 data
- **sat** (*numpy array*) – satellite number
- **ele** (*numpy array*) – elevation angle (Degrees)
- **azi** (*numpy array*) – azimuth angle (Degrees)
- **seconds** (*numpy array*) – seconds of the day (GPS time)
- **edot** (*numpy array*) – elev angle time rate of change (units?)
- **f** (*int*) – requested frequency
- **az1** (*float*) – minimum azimuth limit, degrees
- **az2** (*float*) – maximum azimuth limit, degrees
- **e1** (*float*) – minimum elevation angle limit, degrees
- **e2** (*float*) – maximum elevation angle limit, degrees
- **satNu** (*int*) – requested satellite number
- **pfitV** (*int*) – polynomial order for DC fit
- **screenstats** (*bool*) – Whether statistics come to the screen

#### Returns

- **x** (*numpy array of floats*) – elevation angle, deg
- **y** (*numpy array of floats*) – SNR, db-Hz
- **Nvv** (*int*) – number of points in x
- **cf** (*float*) – refl scale factor (lambda/2)
- **meanTime** (*float*) – UTC hour of the arc
- **avgAzim** (*float*) – average azimuth of the track (degrees)
- **outFact1** (*float*) – tan(elev)/elevdot, hours, from SNR file
- **outFact2** (*float*) – tan(elev)/elevdot, hours, from linear fit

- **delT** (*float*) – track length in minutes

`gnssrefl.gps.write_QC_fails(delT, delTmax, eminObs, emaxObs, e1, e2, ediff, maxAmp, Noise, PkNoise, reqamp, tooclose2edge)`

prints out various QC fails to the screen

#### Parameters

- **delT** (*float*) – how long the satellite arc is (minutes)
- **delTmax** (*float*) – max satellite arc allowed (minutes)
- **eminObs** (*float*) – minimum observed elev angle (Deg)
- **emaxObs** (*float*) – maximum observed elev angle (Deg)
- **e1** (*float*) – minimum allowed elev angle (deg)
- **e2** (*float*) – maximum allowed elev angle (deg)
- **ediff** (*float*) – allowed min/max elevation diff from obs min/max elev angle (deg)
- **maxAmp** (*float*) – measured peak LSP
- **Noise** (*float*) – measured noise value for the periodogram
- **PkNoise** (*float*) – required peak to noise
- **reqamp** (*float*) – require peak LSP
- **tooclose2edge** (*bool*) – whether peak value is too close to beginning or ending of the RH constraints

`gnssrefl.gps.xyz2llh(xyz, tol)`

Computes latitude, longitude and height from XYZ (meters)

#### Parameters

- **xyz** (*list or np array*) – X,Y,Z in meters
- **tol** (*float*) – tolerance in meters for the calculation (1E-8 is good enough)

#### Returns

- **lat** (*float*) – latitude in radians
- **lon** (*float*) – longitude in radians
- **h** (*float*) – ellipsoidal height in WGS84 in meters

`gnssrefl.gps.xyz2llhd(xyz)`

Converts cartesian coordinates to latitude,longitude,height

#### Parameters

**xyz** (*three vector of floats*) – Cartesian position in meters

#### Returns

- **lat** (*float*) – latitude in degrees
- **lon** (*float*) – longitude in degrees
- **h** (*float*) – ellipsoidal height in WGS84 in meters



`gnssrefl.gps.ydoy2useful(year, doy)`

Calculates various dates

#### Parameters

- **year** (*int*) – full year
- **doy** (*int*) – day of year

#### Returns

- **year** (*int*) – full year
- **month** (*int*) – calendar month
- **day** (*integer*) – calendar day
- **cyyyy** (*str*) – four character year
- **cdoy** (*str*) – three character day of year
- **YMD** (*str*) – date as in ‘19-12-01’ for December 1, 2019

`gnssrefl.gps.ydoy2ymd(year, doy)`

inputs: year and day of year (doy) returns: year, month, day

`gnssrefl.gps.ydoych(year, doy)`

Converts year and doy to various character strings (two char year, 4 char year, 3 char day of year)

#### Parameters

- **year** (*int*) – full year
- **doy** (*int*) – day of year

#### Returns

- **cyyyy** (*str*) – 4 character year
- **cyy** (*str*) – 2 character year
- **cdoy** (*str*) – 3 character day of year

`gnssrefl.gps.ymd2ch(year, month, day)`

returns doy and character versions of year,month,day if day is zero, it assumes doy is in the month input

#### Parameters

- **year** (*int*) – full year
- **month** (*int*) – if day is zero this is day of yaer
- **day** (*int*) – day of month or zero

#### Returns

- **month** (*int*) – numerical month of the year
- **day** (*int*) – day of the month
- **doy** (*int*) – day of year
- **cyyyy** (*str*) – 4 ch year
- **cyy** (*str*) – 2 ch year
- **cdoy** (*str*) – 4 ch year

`gnssrefl.gps.ymd2doy(year, month, day)`

Calculates day of year and other date strings

**Parameters**

- **year** (*integer*) – full year
- **month** (*integer*) – month
- **day** (*integer*) – day of the month

**Returns**

- **doy** (*int*) – day of year
- **cdoy** (*str*) – three character day of year
- **cyyyy** (*str*) – four character year
- **cyy** (*str*) – two character year

`gnssrefl.gps.ymd_hhmmss(year, doy, utc, dtime)`

translates year, day of year and UTC hours into various other time parameters

**Parameters**

- **year** (*int*) – full year
- **doy** (*int*) – full year
- **UTC** (*float*) – fractional hours
- **dtime** (*bool*) – whether you want datetime object

**Returns**

- **bigT** (*datetime object*)
- **year** (*int*) – full year
- **month** (*int*) – calendar month
- **day** (*int*) – calendar day
- **hour** (*int*) – hour of the day
- **minute** (*int*) – minutes of the day
- **second** (*int*) – seconds

`gnssrefl.gps.zenithdelay(h)`

a very simple zenith troposphere delay in meters this is NOT to be used for precise geodetic applications

**Parameters**

**h** (*float*) – ellipsoidal (height) in meters

**Returns**

**zd** – simple zenith delay for the troposphere in meters

**Return type**

float

**gnssrefl.gpsweek module****gnssrefl.gpsweek.main()**

Calculates GPS week information and prints it to the screen

**Parameters**

- **year** (*integer*) – full year
- **month** (*integer*) – calendar month
- **day** (*integer*) – day of the month

**Returns**

- **wk** (*int*) – GPS week
- **dayofthewk** (*int*) – day of the week (from 0-6) used by the IGS and others for orbit filenames

**gnssrefl.highrate module****gnssrefl.highrate.bkg\_highrate**(*station, year, month, day, stream, dec\_rate, bkg*)

picks up a highrate RINEX 3 file from BKG, merges and decimates it. requires gfzrn

**Parameters**

- **inputs** (*string*) – 9 ch station name
- **year** (*integer*) – full year
- **month** (*integer*) – month or day of year if day set to 0
- **day** (*integer*) – day of the month
- **stream** (*str*) – R or S
- **dec\_rate** (*integer*) – decimation rate in seconds
- **bkg** (*str*) – file directory at BKG

**Returns**

- **file\_name24** (*str*) – name of merged rinex file
- **fexist** (*boolean*) – whether file exists

**gnssrefl.highrate.cddis\_highrate**(*station, year, month, day, stream, dec\_rate*)

picks up highrate RINEX files from CDDIS and merges them

**Parameters**

- **station** (*str*) – 4 char or 9 char station name Rinex 2.11 for the first and rinex 3 for the latter
- **year** (*int*) – full year
- **month** (*int*) – calendar month
- **day** (*int*) – calendar day
- **stream** (*str*) – rinex3 ID, S or R
- **dec\_rate** (*int*) – decimation rate, seconds

**Returns**

- **rinexname** (*str*) – name of the merged/uncompressed outputfile
- **fexist** (*bool*) – whether the Rinex file was successfully retrieved
- *requires hatanaka code and gfzrnrx*

`gnssrefl.highrate.variableArchives(station, year, doy, cyyyy, cyy, cdoy, chh, cmm)`  
creates rinex3 compliant file names and finds executables needed to manipulate those files

#### Parameters

- **station** (*str*) – 9 ch station name
- **year** (*int*) – full year
- **doy** (*int*) – day of year
- **cyyyy** (*str*) – 4 ch year
- **cyy** (*str*) – two ch year
- **cdoy** (*str*) – 3 ch day of year
- **chh** (*str*) – 2 ch hour
- **cmm** (*str*) – 2 ch minutes

#### Returns

- **file\_name** (*str*) – first filename to look for
- **crnx\_name** (*str*) – first hatanaka name
- **file\_name2** (*str*) – second filename to look for
- **crnx\_name2** (*str*) – second hatanaka compressed name
- **exe1** (*str*) – uncompression executable to use for file\_name
- **exe2** (*str*) – uncompression executable to use for file\_name2

### gnssrefl.installexe\_cl module

`gnssrefl.installexe_cl.checkexist(exe)`  
check to see if an executable exists

#### Parameters

- **exe** (*str*) – executable name to check

`gnssrefl.installexe_cl.download_chmod_move(url, savename, exedir)`  
download an executable, chmod it, and store it locally

#### Parameters

- **url** (*string*) – external location of the executable
- **savename** (*string*) – name of the executable
- **exedir** (*string*) – name of local executable directory (EXE environment variable)

`gnssrefl.installexe_cl.installexe(opsys: str)`

Command line interface to install non-python executables, specifically CRX2RNX and gfzrnrx.

<https://stackoverflow.com/questions/12791997/how-do-you-do-a-simple-chmod-x-from-within-python>

**Parameters**

**opsys** (*string*) – operating system. Allowed values are linux64, macos, and mac-newchip PC users should use the docker, where these executables come pre-installed

`gnssrefl.installexe_cl.main()`

command line code that downloads helper GNSS codes: Hatanaka and gfzrnrx

**Parameters**

**opsys** (*string*) – operating system. Allowed values are linux64, macos, and mac-newchip PC users should use the docker, where these executables come pre-installed

`gnssrefl.installexe_cl.newchip_gfzrnrx(exedir)`

installs the gfzrnrx executable and stores in the EXE directory

**Parameters**

**exedir** (*str*) – location of the executable directory

`gnssrefl.installexe_cl.newchip_hatanaka(exedir)`

compiles hatanaka code if an existing executable is not there stores in EXE directory

**Parameters**

**exedir** (*str*) – location of the executable directory

`gnssrefl.installexe_cl.parse_arguments()`

**gnssrefl.invsnr\_cl module**

`gnssrefl.invsnr_cl.invsnr(station: str, year: int, doy: int, signal: str, pktlim: float = 4, constel: str = None, screenstats: bool = False, tempres: int = 1, polydeg: int = 2, snrfits: bool = True, plt: bool = True, doy_end: int = None, lspfigs: bool = False, snrfigs: bool = False, knot_space: int = 3, rough_in: float = 0.1, risky: bool = False, snr_ending: int = 66, outfile_type: str = 'txt', outfile_name: str = '', outlier_limit: float = 0.5, no_dots: bool = False, delta_out: int = 300, refraction: bool = True, json_override: bool = False)`

You must have run `invsnr_input` before using this code. This is the wrapper code that does the `invsnr` modelling. Note: `outfile_name` and `outfile_type` are unnecessary. Consolidate them.

**Examples**

**`invsnr sc02 2023 15 L1+L2+L5`**

would analyze day of year 15 and the L1, L2, and L5 signals

**`invsnr sc02 2023 15 ALL`**

would analyze day of year 15 and all signals

**`invsnr sc02 2023 15 L1+L2`**

would analyze day of year 15 and just L1 and L2

**`invsnr sc02 2023 15 L1+L2 -doy_end 18`**

would analyze day of years 15 through 18 and L1 and L2 signals

**Parameters**

- **station** (*str*) – four character ID
- **year** (*int*) – Year
- **doy** (*int*) – Day of year

- **signal** (*str*) – signal to use, L1 L2 L5 L6 L7 L1+L2 L1+L2+L5 L1+L5 ALL
- **pktnlim** (*float*, *optional*) – Peak2noise ratio limit for Quality Control. Default is 4
- **constel** (*str*, *optional*) – Only a single constellation. Default is gps, glonass, and galileo. value options:
  - G : GPS
  - E : Galileo
  - R : Glonass
  - C : BeidouwithBeidou : adds Beidou to the default.
- **screenstats** (*bool*, *optional*) – Whether to print out stats to the screen. Default is False
- **tempres** (*int*, *optional*) – SNR file decimator (seconds) Default is 1 (everything)
- **polydeg** (*integer*, *optional*) – polynomial degree for direct signal removal Default is 2
- **snrfit** (*bool*, *optional*) – Whether to do the inversion or not Default is True
- **plt** (*bool*, *optional*) – Whether to plot to the screen or not Default is True
- **doy\_end** (*int*, *optional*) – day of year to end analysis. Default is None.
- **lspfigs** (*bool*, *optional*) – Whether or not to make LSP plots Note: Don't turn these on unless you really need plots because it is slow to make one per satellite arc. Default is False
- **snrfigs** (*boolean*, *optional*) – Whether or not to make SNR plots Don't turn these on unless you really need plots because it is slow to make one per satellite arc. Default is False
- **knot\_space** (*float*, *optional*) – Knot spacing in hours Default is 3
- **rough\_in** (*float*, *optional*) – Roughness Default is 0.1
- **risky** (*bool*, *optional*) – Risky taker related to gaps/knot spacing Default is False
- **snr\_ending** (*int*, *optional*) – SNR file ending. Default is 66
- **outfile\_type** (*string*, *optional*) – output file type, txt or csv Default is txt
- **outfile\_name** (*string*, *optional*) – output file name. Default is ??
- **outlier\_limit** (*float*, *optional*) – Outliers plotted. (meters) Default is 0.5
- **no\_dots** (*bool*, *optional*) – To plot lombscargle or not. Default is False
- **delta\_out** (*int*, *optional*) – Output increment, in seconds. Default is 300
- **refraction** (*bool*, *optional*) – Default is True
- **json\_override** (*bool*, *optional*) – Override json file name Default is False

```
gnssrefl.invsnr_cl.main()
```

```
gnssrefl.invsnr_cl.parse_arguments()
```

## gnssrefl.invsnr\_input module

`gnssrefl.invsnr_input.invsnr_input(station: str, h1: float = 1, h2: float = 8, e1: float = 5, e2: float = 15, azimuth1: float = 0, azimuth2: float = 360, lat: float = None, lon: float = None, height: float = None)`

Sets some of the analysis parameters for invsnr. Values are stored in a json in \$REFL\_CODE/input Note: this code was written independently of gnssrefl. The Quality Control parameters are thus quite different from how gnssrefl is done. The LSP RH retrievals are not - and should not - be the same.

### Examples

`invsnr_input sc02 -h1 3 -h2 12 -e1 5 -e2 13 -azim1 40 -azim2 220`

general Friday Harbor inputs

`invsnr_input at01 -h1 9 -h2 14 -e1 5 -e2 13 -azim1 20 -azim2 22`

St Michael inputs

### Parameters

- **station** (*str*) – four ch ID of the station
- **h1** (*float, optional*) – Lower limit reflector height (m)
- **h2** (*float, optional*) – Upper limit reflector height (m)
- **e1** (*float, optional*) – Lower limit elev. angle (deg)
- **e2** (*float*) – Upper limit elev. angle (deg)
- **azim1** (*float*) – Lower limit azimuth angle (deg)
- **azim2** (*float*) – Upper limit azimuth angle (deg)
- **lat** (*float, optional*) – Latitude (degrees)
- **lon** (*float, optional*) – Longitude (degrees)
- **height** (*float, optional*) – Ellipsoidal height (meters)

`gnssrefl.invsnr_input.main()`

`gnssrefl.invsnr_input.parse_arguments()`

## gnssrefl.karnak\_libraries module

`gnssrefl.karnak_libraries.filename_plus(station9ch, year, doy, srate, stream)`

function to create RINEX 3 filenames for one day files.

### Parameters

- **station9ch** (*str*) – 9 character station name
- **year** (*int*) –
- **doy** (*int*) – day of year
- **srate** (*int*) – receiver sample rate
- **stream** (*str*) – R or S ; latter means the file was streamed.

- **output** (*str*) – compliant filename with crx.gz on the end as this is how the files are stored at GNSS archives as far as I know.

**Returns**

- **file\_name** (*str*) – filename of the RINEX 3 file
- **yyyy** (*str*) – 4ch year
- **doy** (*str*) – 3ch day of year

`gnssrefl.karnak_libraries.ga_stuff(station, year, doy, rinexv=3)`

GA API requirements to download a Rinex 3 file

**Parameters**

- **station** (*str*) – 9 character station name
- **year** (*integer*) – full year
- **doy** (*int*) – day of year
- **rinexv** (*int*) – rinex version

**Returns**

- **QUERY\_PARAMS** (*json*) – I think
- **headers** (*json*) – I think

`gnssrefl.karnak_libraries.ga_stuff_highrate(station, year, doy, rinexv=3)`

This should be merged with existing ga\_stuff code

**Parameters**

- **station** (*str*) – 4 or 9 ch station name
- **year** (*int*) – full year
- **doy** (*int*) – day of year
- **rinexv** (*int*) – rinex version

**Returns**

- **QUERY\_PARAMS** (*json*) – i think
- **headers** (*json*) – i think

`gnssrefl.karnak_libraries.gogetit(dir1, filename, ext)`

The purpose of this function is to to download RINEX 2 files. The code will try to get the file and check to see if it was successful.

**Parameters**

- **dir1** (*str*) – the main https directory address
- **filename** (*str*) – name of the GNSS files
- **ext** (*str*) – kind of ending to the filename, (Z, gz etc)

**Returns**

- **foundit** (*bool*) – whether file was found
- **f** (*str*) – name of the file



`gnssrefl.karnak_libraries.gsi_data(station, year, doy)`

get data from GSI

**Parameters**

- **station** (*str*) – 6 char station name
- **year** (*int*) – full year
- **doy** (*int*) – day of yare

`gnssrefl.karnak_libraries.just_bkg(cyyyy, cdoy, file_name)`

looks for RINEX files at BKG in two directories

**Parameters**

- **cyyyy** (*str*) – four character year
- **cdoy** (*str*) – three character day of year
- **file\_name** (*str*) – expected RINEX filename

`gnssrefl.karnak_libraries.make_rinex2_ofiles(file_name)`

take a rinex2 file, gunzip or uncompress it, and then Hatanaka decompress it

**Parameters**

**file\_name** (*string*) – rinex2 filename

**Returns**

- **new\_name** (*string*) – filename after multiple decompression processes
- **fexist** (*boolean*) – whether file was successfully created

`gnssrefl.karnak_libraries.rinex2_highrate(station, year, doy, archive, strip_snr)`

kluge to download highrate data since i have revamped the rinex2 code strip\_snr is boolean as to whether you want to strip out the non-SNR data it can be slow with highrate data. it requires gfzrn

**Parameters**

- **station** (*string*) – 4 character station ID. lowercase
- **year** (*integer*) – full year
- **doy** (*integer*) – day of year
- **archive** (*string*) – name of GNSS archive
- **strip\_snr** (*boolean*) – whether you want to strip out the observables (leaving only SNR)

`gnssrefl.karnak_libraries.rinex2names(station, year, doy)`

Creates the expected filename for rinex2 version files

**Parameters**

- **station** (*string*) –
- **year** (*integer*) –
- **doy** (*integer*) – day of year
- **Results** –
- **-----** –
- **f1** (*str*) – hatanaka rinex filename
- **f2** (*str*) – regular rinex filename

- **yyyy** (*str*) – four character year
- **doy** (*string*) – three character day of year

`gnssrefl.karnak_libraries.serial_cddis_files(dname, yyyy, doy)`

Looks for rinex files in the hatanaka decompression section of cddis

#### Parameters

- **dname** (*string*) – rinex2 filename without compression extension
- **yyyy** (*string*) – four character year
- **doy** (*string*) – three character day of yaer

#### Returns

- **foundit** (*bool*) – whether file was found
- **f** (*str*) – filename

`gnssrefl.karnak_libraries.strip_rinexfile(rinexfile)`

uses either teqc or gfzrnx to reduce observables, i.e. only SNR data.

#### Parameters

**rinexfile** (*string*) – name of the rinex2 file

`gnssrefl.karnak_libraries.swapRS(stream)`

function that swaps R to S and vice versa for RINEX 3 files

#### Parameters

**stream** (*str*) – RINEX 3 filename streaming acronym (S or R)

#### Returns

**newstream** – the opposite of what was in stream

#### Return type

str

`gnssrefl.karnak_libraries.universal(station9ch, year, doy, archive, srate, stream, debug=False)`

main code for seamless archive for RINEX 3 files ...

#### Parameters

- **station9ch** (*str*) – nine character station name
- **year** (*int*) – year
- **doy** (*int*) – day of year
- **archive** (*str*) – archive name
- **srate** (*int*) – receiver samplerate
- **stream** (*str*) – one character: R or S
- **debug** (*bool*) – whether debugging statements printed

#### Returns

- **file\_name** (*str*) – name of rinexfile
- **foundit** (*boolean*) – whether file was found

`gnssrefl.karnak_libraries.universal_all(station9ch, year, doy, srate, stream, screenstats)`

check multiple archives for RINEX 3 data

#### Parameters

- **station9ch** (*str*) – 9 character station name
- **year** (*int*) – full year
- **doy** (*int*) – doy of year
- **srate** (*int*) – receiver sample rate
- **stream** (*str*) – R or S
- **screenstats** (*bool*) – print statements
- **Returns** –
- ----- –
- **file\_name** (*str*) – rinex filename
- **foundit** (*bool*) – whether rinex file was found

`gnssrefl.karnak_libraries.universal_rinex2(station, year, doy, archive, screenstats)`

seamless archive for rinex 2 files ...

#### Parameters

- **station** (*str*) – four character station name
- **year** (*int*) – full year
- **doy** (*int*) – day of year
- **archive** (*str*) – name of the GNSS archive
- **screenstats** (*bool*) – whether print statements come to scree

#### Returns

- **file\_name** (*str*) – filename that was downloaded
- **foundit** (*bool*) – whether file was found

### gnssrefl.kelly module

`gnssrefl.kelly.the_kelly_simple_way(url, filename)`

new way to access rinex files at unavco using earthscope-sdk downloads file - does not translate or uncompress

Updated 2023 august 20 to place and expect the token in REFL\_CODE

#### Parameters

- **url** (*string*) – path to the file
- **filename** (*string*) – rinexfilename you are downloading. Could be hatanaka or not

#### Returns

**foundit** – whether file was found

#### Return type

bool

## gnssrefl.llh2xyz module

`gnssrefl.llh2xyz.main()`

Command line tool that converts latitude, longitude, and ellipsoidal ht to Cartesian coordinates and prints to the screen

### Examples

`llh2xyz 39.949492042 -105.194266387 1728.856`

returns -1283634.1616 -4726427.8934 4074798.0432

#### Parameters

- **lat** (*float*) – latitude in degrees
- **lon** (*float*) – longitude in degrees
- **height** (*float*) – ellipsoidal height in meters

#### Returns

**XYZ** – Cartesian coordinates to the screen (m)

#### Return type

float

## gnssrefl.make\_meta module

`gnssrefl.make_meta.check_offsets(station, meta_dict)`

check GAGE processing offset file for sources of possible gnssrefl timeseries offsets currently only relevant for ~3k stations processed by GAGE

#### Parameters

- **station** (*str*) – 4 character station ID.
- **meta\_dict** (*dict*) – dictionary of metadata; keys 'dates', 'current', 'previous'.

#### Returns

**meta\_dict** – dictionary of metadata; keys 'dates', 'current', 'previous'.

#### Return type

dict

`gnssrefl.make_meta.get_coords(station, lat, lon, height)`

initializes metadata dictionary with lat lon ht keys, either from UNR database (default) or user entered

#### Parameters

- **station** (*str*) – 4 character station ID.
- **lat** (*float, optional, default is None*) – latitude in deg
- **lon** (*float, optional, default is None*) – longitude in deg
- **height** (*float, optional, default is None*) – ellipsoidal height in m

#### Returns

**comp\_dict** – dictionary of metadata; keys 'lat', 'lon', 'ht' 'meta'.

#### Return type

dict

`gnssrefl.make_meta.get_es_sdk_headers()`

checks for earthscope-sdk authentication token and refreshes repurposed from `gnssrefl/kelly.py`

**Returns**

**header** – dictionary of es-sdk token

**Return type**

dict

`gnssrefl.make_meta.main()`

`gnssrefl.make_meta.make_meta(station: str, lat: float = None, lon: float = None, height: float = None, man_input: bool = True, read_offset: bool = False, overwrite: bool = False)`

Make a json file that includes equipment metadata information. It saves your inputs to a json file saved in `REFL_CODE/input/<station>_meta.json`.

If station is in the UNR database, those lat/lon/ht values are used. You may override those values with the optional inputs.

The default is for the user to enter these values; multiple calls will append entries to the metadata array, unless the user sets `overwrite` to `True`. The user can attempt to extract some of this information from the GAGE offset file. GAGE file used is [https://data.unavco.org/archive/gnss/products/offset/cwu.kalts\\_nam14.off](https://data.unavco.org/archive/gnss/products/offset/cwu.kalts_nam14.off) (requires ES auth) [A caveat: this file is comprehensive for antennas changed by stations included in GAGE processing (n=~3k). Receivers are included, but incomplete.]

## Examples

### **make\_meta p038**

makes json meta file for p038; uses UNR coords and will request user manually populate meta info. If meta json already exists for p038, will append to existing file.

### **make\_meta test -lat 39.7417583 -lon -105.0706972 -height 1655**

makes json meta file for test; uses manually input coords and will request user manually populate meta info

### **make\_meta p038 -man\_input False -read\_offset True -overwrite True**

makes json meta file for p038; uses UNR coords, will not request user manually populate meta info but will extract available meta info from GAGE offset file. Will overwrite any existing meta json file for p038

### **Parameters**

- **station** (*str*) – 4 character station ID.
- **lat** (*float*, *optional*) – latitude in deg
- **lon** (*float*, *optional*) – longitude in deg
- **height** (*float*, *optional*) – ellipsoidal height in m
- **read\_offset** (*bool*, *optional*) – set to `True` to parse GAGE offset file. default is `False`.
- **man\_input** (*bool*, *optional*) – set to `True` to manually input equipment metadata. default is `True`.
- **overwrite** (*bool*, *optional*) – set to `True` to overwrite existing metadata file. default is `False`.

`gnssrefl.make_meta.meta_man_input(meta_dict)`

allows user to manually enter metadata information [Rx, Antenna, Dome, FW] at a given YYYY-mm-dd

**Parameters**

**meta\_dict** (*dict*) – dictionary of metadata; keys ‘dates’, ‘current’, ‘previous’.

**Returns**

**meta\_dict** – dictionary of metadata; keys ‘dates’, ‘current’, ‘previous’.

**Return type**

dict

`gnssrefl.make_meta.parse_arguments()`

## gnssrefl.nmea2snr module

`gnssrefl.nmea2snr.NMEA2SNR(locdir, fname, snrfile, csnr, dec, year, doy, llh, sp3, compress)`

Reads and translates the NMEA file stored in locdir + fname

Naming convention assumed for NMEA files : SSSS1520.23.A

where SSSS is station name, day of year is 152 and year is 2023

locdir is generally \$REFL\_CODE/nmea/SSSS/yyyy where yyyy is the year number and SSSS is the station name

I believe lowercase is also allowed, but the A at the end is still set to be upper case

(I believe) The SNR files are stored with upper case if given upper case, lower case if given lower case.

**Parameters**

- **locdir** (*str*) – directory where your NMEA files are kept
- **fname** (*str*) – NMEA filename
- **snrfile** (*str*) – name of output file for SNR data
- **csnr** (*str*) – snr option, i.e. ‘66’ or ‘99’
- **dec** (*int*) – decimation value in seconds
- **year** (*int*) – full year
- **doy** (*int*) – day of year
- **llh** (*list of floats*) – station location, lat (deg), lon(deg), height (m)
- **sp3** (*bool*) – whether you use multi-GNSS sp3 file to do azimuth elevation angle calculations currently this only uses the GFZ rapid orbit.
- **compress** (*str*) – add compression to the snrfiles. Start with just ‘.gz’ compression, can extend.

`gnssrefl.nmea2snr.angle_range_positive(ang)`

someone should document this

**Parameters**

**ang** –

`gnssrefl.nmea2snr.azimuth_diff(azim1, azim2)`

someone should document this

**Parameters**

- **azim1** –

- **azim2** –

#### Return type

???

`gnssrefl.nmea2snr.azimuth_diff1(azim)`

#### Parameters

**azim** –

`gnssrefl.nmea2snr.azimuth_diff2(azim1, azim2)`

`gnssrefl.nmea2snr.azimuth_mean(azim1, azim2)`

someone should document this

#### Parameters

- **azim1** (*list of floats* ?) – azimuth degrees
- **azim2** (*list of floats*) – azimuth degrees

#### Returns

**azim** – azimuths in degrees

#### Return type

list of floats ?

`gnssrefl.nmea2snr.elev_limits(snoption)`

Given a snr option, return the elevation angle limits

#### Parameters

**snoption** (*int*) – snrfile number

#### Returns

- **emin** (*float*) – min elevation angle (degrees)
- **emax** (*float*) – max elevation angle (degrees)

`gnssrefl.nmea2snr.fix_angle_azimuth(time, angle, azimuth)`

interpolate elevation angles and azimuth to retrieve decimal values thru time this is for NMEA files.

#### Parameters

- **time** (*list of floats*) – GPS seconds of the week
- **angle** (*list of floats*) – elevation angles (degrees)
- **azimuth** (*list of floats*) – azimuth angles (degrees)

#### Returns

- **angle\_fixed** (*list of floats*) – interpolated elevation angles
- **azim\_fixed** (*list of floats*) – interpolated azimuth angles

`gnssrefl.nmea2snr.quickname(station, year, cyy, csnr)`

Creates a full name of the snr file name (i.e. including the path) >>>> Checks that directories exist.

#### Parameters

- **station** (*str*) – 4 ch station name
- **year** (*int*) – full year
- **cyy** (*str*) – two character year

- **cday** (*str*) – three character day of year
- **csnr** (*str*) – snr type, e.g. ‘66’

**Returns**

**fname** – output filename

**Return type**

str

`gnssrefl.nmea2snr.read_nmea(fname)`

read GPGL sentence (includes snr data) in NMEA files

**Parameters**

**fname** (*string*) – NMEA filename

**Returns**

- **t** (*list of integers*) – timetags in GPS seconds
- **prn** (*list of integers*) – GPS satellite numbers
- **az** (*list of floats ??*) – azimuth values (degrees)
- **elv** (*list of floats ??*) – elevation angles (degrees)
- **snr** (*list of floats*) – snr values

`gnssrefl.nmea2snr.run_nmea2snr(station, year_list, doy_list, isnr, overwrite, dec, llh, sp3, compress)`

runs the nmea2snr conversion code

Looks for NMEA files in \$REFL\_CODE/nmea/SSSS/2023 for station SSSS and year 2023. I prefer lowercase station names, but I believe the code allows both upper and lower case.

Files are named: SSSS1520.23.A

where SSSS is station name, day of year 152 and the last two characters of the 2023 as the middle value.

The SNR files are stored with upper case if given upper case, lower case if given lower case.

**Parameters**

- **station** (*str*) – 4 ch name of station
- **year\_list** (*list of integers*) – years
- **doy\_list** (*list of days of year*) – days of years
- **isnr** (*int*) – snr file type
- **overwrite** (*bool*) – whether make a new SNR file even if one already exists
- **dec** (*int*) – decimation in seconds
- **llh** (*list of floats*) – lat and lon (deg) and ellipsoidal ht (m)
- **sp3** (*bool*) – whether you want to use GFZ rapid sp3 file for the orbits
- **compress** (*str*) – add compression to the snrfiles. Start with just ‘.gz’ compression, can extend.



## gnssrefl.nmea2snr\_cl module

### gnssrefl.nmea2snr\_cl.main()

main script for the nmea2snr conversion code

Looks for NMEA files in \$REFL\_CODE/nmea/ssss/2023 for station ssss and year 2023 or \$REFL\_CODE/nmea/SSSS/2023 for station SSSS. Personally I prefer lowercase station names, but I believe the code allows you to do either.

Files are named: SSSS1520.23.A or ssss1520.23.A

day of year is 152 and year is 2023 in this example

The SNR files are stored with upper case if given upper case, lower case if given lower case. Currently I have left the last character in the file name as it was given to me - capital A. If this should be lower case for people that use lowercase station names, please let me know.

As far as I can tell, the necessary fields in the NMEA files are GPGGA and GPGSV.

Originally this code used interpolations of the az and el NMEA fields. I have decided this is DANGEROUS. If you really want to use those low-quality measurements, you can use them by saying -sp3 F. Otherwise, if your data were collected after day of year 137 and year 2021, it will use the multi-GNSS sp3 file from GFZ. This means you have to provide a priori station coordinates. You can submit those on the command line or it will read them from the \$REFL\_CODE/input/ssss.json file (for station ssss or SSSS) if it exists.

#### Parameters

- **station** (*str*) – 4 ch name of station
- **year** (*int*) – full year
- **doy** (*int*) – day of year
- **snr** (*str*, *optional*) – snr file type, default is 66
- **overwrite** (*bool*, *optional*) – whether make a new SNR file even if one already exists
- **dec** (*int*, *optional*) – decimation in seconds
- **lat** (*float*, *optional*) – latitude, deg, required for sp3file if json file not available
- **lon** (*float*, *optional*) – longitude, deg, required for sp3file if json file not available
- **height** (*float*, *optional*) – height, m, required for sp3file if json file not available
- **sp3** (*str*, *optional*) – set to False or F to use low quality NMEA values for az and el angles. this is changed to a boolean in the nmea2snr command line tool.
- **risky** (*str*, *optional*) – T or True if you want to use the NMEA az-el values instead of sp3 values. NMEA-based az-el values cannot be trusted, and thus the code is asking you to confirm that you know you are doing something that is risky.
- **compress** (*str*) – add compression to the snrfiles. Start with just ‘.gz’ compression, can extend.

## Examples

**nmea2snr wesl 2023 8 -dec 5**

makes SNR file with decimation of 5 seconds with good orbits

**nmea2snr wesl 2023 8**

makes SNR file with original sampling rate and good orbits

**nmea2snr xyz2 2023 8 -lat 40.2342 -lon -120.32424 -height 12**

makes SNR file with user provided station coordinates and good orbits

## gnssrefl.nyquist\_cl module

gnssrefl.nyquist\_cl.main()

gnssrefl.nyquist\_cl.nyquist(*station: str, lat: float = None, lon: float = None, el\_height: float = None, e1: float = 5, e2: float = 25, samplerate: float = 30, system: str = 'gps', hires\_figs: bool = False*)

Creates nyquist plot

## Examples

**nyquist sc02 -e1 5 -e2 15**

typical case for most geodetic sites, 30 seconds, elevation angles 5-15 degrees

**nyquist sc02 -samplerate 15 -system galileo**

receiver sampling rate of 15 seconds and galileo

### Parameters

- **station** (*str*) – 4 ch station name
- **lat** (*float, optional*) – latitude in deg
- **lon** (*float, optional*) – longitude in deg
- **el\_height** (*float, optional*) – ellipsoidal height in m
- **e1** (*float*) – min elevation angles (deg)
- **e2** (*float*) – max elevation angles (deg)
- **samplerate** (*float*) – receiver sampling rate
- **system** (*str, optional*) – name of constellation (gps, glonass, galileo, beidou allowed)  
default is gps
- **hires\_figs** (*bool*) – whether you want eps files instead of png

### Return type

Creates a figure file, stored in \$REFL\_CODE/Files/station

gnssrefl.nyquist\_cl.parse\_arguments()

## gnssrefl.nyquist\_libs module

`gnssrefl.nyquist_libs.ny_plot(station, allN, info, hires_figs)`

`allN` is a numpy array of azimuth(deg)/nyquist(m) `info` is only needed for the title

### Parameters

- **station** (*str*) – 4 char station name
- **allN** (*numpy array* ?) – azimuth and nyquist answers
- **info** (*str*) – information for the title
- **hires\_figs** (*bool*) – whether you want eps instead of png

### Returns

**pngfile** – name of plot file

### Return type

str

`gnssrefl.nyquist_libs.pickup_files_nyquist(station, recv, obsfile, constel, e1, e2, reqsamplerate, hires_figs)`

### Parameters

- **station** (*str*) – lowercase four character station name
- **recv** (*numpy array*) – Cartesian coordinates of station (m)
- **obsfile** (*str*) – name of orbit file
- **constel** (*int*) – requested constellation (1-4)
- **e1** (*float*) – min elevation angle (deg)
- **e2** (*float*) – max elevation angle (deg)
- **reqsamplerate** (*float*) – sample rate of receiver
- **hires\_figs** (*bool*) – whether you want eps instead of png

`gnssrefl.nyquist_libs.read_the_orbits(obsfile, constel)`

### Parameters

- **obsfile** (*str*) – name of the orbit file to be read
- **constel** (*int*) – which constellation (1-4), 1 for gps, 2 for glonass etc

## gnssrefl.phase\_functions module

`gnssrefl.phase_functions.apriori_file_exist(station, fr)`

reads in the a priori RH results

### Parameters

- **station** (*string*) – station name
- **fr** (*integer*) – frequency

### Return type

boolean as to whether the apriori file exists

```
gnssrefl.phase_functions.convert_phase(station, year, year_end=None, plt2screen=True, fr=20,  
                                       tmin=0.05, tmax=0.5, polyorder=-99, circles=False, subdir="",  
                                       hires_figs=False)
```

Convert GPS phase to VWC. Using Clara Chew's algorithm from Matlab write\_vegcorrect\_smc.m

<https://scipy-cookbook.readthedocs.io/items/SignalSmooth.html>

#### Parameters

- **station** (*str*) – 4 char station name
- **year** (*int*) – beginning year
- **year\_end** (*int*) – last year
- **plt2screen** (*boolean*) – plots come to the screen
- **fr** (*integer*) – frequency default is L2C (20)
- **tmin** (*float*) – soil texture minimum
- **tmax** (*float*) – soil texture maximum
- **polyorder** (*integer*) – override on the polynomial order used in leveling
- **circles** (*boolean*) – final plot using circles (instead of line)
- **subdir** (*str*) – subdirectory for \$REFL\_CODE/Files
- **hires\_figs** (*bool*) – whether you want eps instead of png files created

```
gnssrefl.phase_functions.daily_phase_plot(station, fr, datetime_dates, tv, xdir, subdir, hires_figs)
```

makes a plot of daily averaged phase

#### Parameters

- **station** (*str*) – 4 char station name
- **fr** (*int*) – frequency of signal
- **datetime\_dates** – datetime values for phase points
- **tv** (*list of results*) – cannot remember the format
- **xdir** (*str*) – location of the results (environment variable REFL\_CODE)
- **subdir** (*str*) – subdirectory in Files
- **hires\_figs** (*bool*) – whether you want eps instead of png files

```
gnssrefl.phase_functions.filter_out_snow(station, year1, year2, fr, snowmask)
```

attempt to remove outliers from snow. only called if the snow filter file exists

#### Parameters

- **station** (*str*) – four character station name
- **year1** (*integer*) – starting year
- **year2** (*integer*) – ending year
- **fr** (*integer*) – frequency, i.e. 1 or 20
- **snowmask** (*str*) – name/location of the snow mask file

`gnssrefl.phase_functions.load_avg_phase(station, fr)`

loads a previously computed daily average phase solution. this is NOT the same as the multi-track phase results. This file is now stored in station subdirectory in \$REFL\_CODE/Files/

#### Parameters

**station** (*str*) – 4 character station ID, lowercase

#### Returns

- **avg\_exist** (*boolean*)
- **avg\_date** (*??*)
- **avg\_phase** (*??*)

`gnssrefl.phase_functions.load_sat_phase(station, year, year_end, freq)`

Picks up the phase data from local results section return to main code whether dataexist, and np arrays of year, doy, hr, phase, azdata, ssat

#### Parameters

- **station** (*str*) – four character station name
- **year** (*integer*) – beginning year
- **year\_end** (*integer*) – ending year
- **freq** (*integer*) – GPS frequency (1,20 allowed)

#### Returns

- **dataexist** (*bool*) – whether data found?
- **year** (*numpy array of int*) – full years
- **doy** (*numpy array of int*) – days of year
- **hr** (*float*) – fractional day (UTC)
- **ph** (*float*) – phases (deg)
- **azdata** (*float*) – azimuths (deg)
- **ssat** (*int*) – satellites (deg)
- **rh** (*float*) – reflector height (m)
- **amp** (*float*) – amplitudes of peak LSP
- **results** (*??*)

`gnssrefl.phase_functions.low_pct(amp, basepercent)`

emulated amp\_normK code from PBO H2O inputs are the amplitudes and a percentage used to define the bottom level. returns normalized amplitudes

this is meant to be used by individual tracks (I think) in this case they are the top values, not the bottom ... ugh

`gnssrefl.phase_functions.make_snow_filter(station, medfilter, ReqTracks, year1, year2)`

runs daily\_avg code so you have some idea of when the soil moisture products are contaminated by snow. make a file with these years and doys saved

#### Parameters

- **station** (*str*) – 4 ch station name
- **medfilter** (*float*) – how much you allow the individual tracks to deviate from the daily median (meters)

- **ReqTracks** (*integer*) – number of tracks to compute trustworthy daily average
- **year1** (*integer*) – starting year
- **year2** (*integer*) – ending year

#### Returns

- **snowmask\_exists** (*boolean*)
- *creates output file into a file \$REFL\_CODE/Files/snowmask\_{ssss}.txt*

`gnssrefl.phase_functions.normAmp(amp, basepercent)`

emulated amp\_normK code from PBO H2O inputs are the amplitudes and a percentage used to define the bottom level. returns normalized amplitudes this is meant to be used by individual tracks (I think) in this case they are the top values, not the bottom ... ugh

`gnssrefl.phase_functions.phase_tracks(station, year, doy, snr_type, fr_list, e1, e2, pele, plot, screenstats, compute_lsp, gzip)`

This does the main work of estimating phase and other parameters from the SNR files it uses tracks that were predefined by the apriori.py code

#### Parameters

- **name** (*station*) – 4 char id, lowercase
- **year** (*integer*) –
- **doy** (*integer*) – day of year
- **snr\_type** (*integer*) – is the file extension (i.e. 99, 66 etc)
- **fr\_list** (*list of integers*) – frequency, [1], [20] or [1,20]
- **e1** (*float*) – min elevation angle (degrees)
- **e2** (*float*) – max elevation angle (degrees)
- **pele** (*list of floats*) – elevation angle limits for the polynomial removal. units: degrees
- **screenstats** (*boolean*) – whether statistics are printed to the screen
- **compute\_lsp** (*boolean*) – this is always true
- **gzip** (*boolean*) – whether you want SNR files gzipped after running the code
- **track.** (*Only GPS frequencies are allowed because this relies on the repeating ground*) –

`gnssrefl.phase_functions.read_apriori_rh(station, fr)`

read the track dependent a priori reflector heights needed for phase & thus soil moisture.

#### Parameters

- **station** (*str*) – four character ID, lowercase
- **fr** (*int*) – frequency (e.g. 1,20)

#### Returns

**results** – column 1 is just a number (1,2,3,4, etc)

column 2 is RH in meters

column 3 is satellite number

column 4 is azimuth of the track (degrees)

column 5 is number of values used in average

column 6 is minimum azimuth degrees for the quadrant

column 7 is maximum azimuth degrees for the quadrant

#### Return type

numpy array

`gnssrefl.phase_functions.test_func(x, a, b, rh_apriori)`

This is least squares for estimating a sine wave given a fixed frequency, freqLS

`gnssrefl.phase_functions.test_func_new(x, a, b, rh_apriori, freq)`

This is least squares for estimating a sine wave given a fixed frequency, freqLS now freq is input so it is not hardwired for L2

#### Parameters

- **x** (*numpy array of floats*) – sine(elevation angle) I think
- **a** (*float*) – amplitude - estimated
- **b** (*float*) – phase - estimated
- **rh\_apriori** (*float*) – reflector height (m)
- **freq** (*int*) – frequency

`gnssrefl.phase_functions.vwc_plot(station, t_datetime, vwdata, plot_path, circles)`

makes a plot of volumetric water content

#### Parameters

- **station** (*string*) – 4 ch station name
- **t\_datetime** (*datetime*) – observation times for measurements
- **vwdata** (*numpy array of floats (I think)*) – volumetric water content
- **plot\_path** (*Saves a plot to*) – full name of the plot file
- **circles** (*boolean*) – circles in the plot. default is a line (really .-)
- **plot\_path** –

`gnssrefl.phase_functions.write_avg_phase(station, phase, fr, year, year_end, minvalperday, vxyz, subdir)`

creates output file for average phase results

#### Parameters

- **station** (*string*) –
- **phase** (*numpy list (float)*) – phase values
- **fr** (*int*) – frequency
- **year** (*int*) – first year evaluated
- **year\_end** (*int*) – last year evaluated
- **minvalperday** (*int*) – required number of satellite tracks to trust the daily average
- **compilation** (*vxyz is from some other*) –
- **subdir** (*str*) – subdirectory for results

**Returns**

**tv** – year doy - day of year  
**meanph** - mean phase value in degrees  
**nvals** - number of values that went into the average

**Return type**

numpy array with elements

**gnssrefl.pickle\_dilemma module**

`gnssrefl.pickle_dilemma.main()`

no inputs. checks for the feared pickle file

**gnssrefl.prn2gps module**

`gnssrefl.prn2gps.download_prn_gps()`

downloads PRN to GPS name conversion file from JPL

`gnssrefl.prn2gps.main()`

Displays the PRN and SVN numbers for the GPS constellation on a given date.

**Parameters**

- **date** (*str*) – example 2012-01-01
- **overwrite** (*bool*, *optional*) – whether you want to download new file from JPL

`gnssrefl.prn2gps.read_jpl_file(fname)`

**Parameters**

**fname** (*str*) – filename with prn gps conversion info

**Returns**

**tv** – start date (frac year), end date, GPS#, PRN #

**Return type**

list

**gnssrefl.query\_unr module**

`gnssrefl.query_unr.main()`

Extracts coordinates for stations that were in the UNR database in late 2021. Prints both geodetic and cartesian values, and height above sea level.

**Parameters**

**station** (*str*) – four character station name



## gnssrefl.quickLook\_cl module

quickLook command line function

gnssrefl.quickLook\_cl.main()

gnssrefl.quickLook\_cl.parse\_arguments()

gnssrefl.quickLook\_cl.quicklook(*station: str, year: int, doy: int, snr: int = 66, fr: int = 1, ampl: float = 7.0, e1: float = 5, e2: float = 25, h1: float = 0.5, h2: float = 8.0, sat: int = None, peak2noise: float = 3.0, screenstats: bool = False, fortran: bool = None, plt: bool = True, azim1: float = 0.0, azim2: float = 360.0, ediff: float = 2.0, delTmax: float = 75.0, hires\_figs: bool = False*)

quickLook assessment of SNR reflectometry data. It creates two plots: one with periodograms for four different quadrants (northwest, northeast, southeast, southwest) and the other with the RH results shown as a function of azimuth. This plot also summarizes why the RH retrievals were accepted or rejected in terms of the quality control parameters.

## Examples

### quickLook p041 2023 1

analyzes station p041 on day of year 1 in the year 2023 with defaults (L1, e1=5, e2=25)

### quickLook p041 2023 1 -h1 1 -h2 10

analyzes station p041 on day of year 1 in the year 2023. The periodogram would be restricted to RH of 1-10 meters.

No refraction correction is applied at this stage. For this reason, very low elevation angle data at very tall sites will appear to be of very poor quality.

### Parameters

- **station** (*str*) – 4 character ID of the station
- **year** (*int*) – Year
- **doy** (*int*) – Day of year
- **snr** (*int, optional*) – SNR format. This tells the code which SNR file to use. 66 is the default. Other options: 50, 88, and 99.
- **f** (*int, optional.*) – GNSS frequency. Default is GPS L1 value options:
  - 1,2,20,5 : GPS L1,L2,L2C,L5 (1 is default)
  - 101,102 : GLONASS L1 and L2
  - 201,205,206,207,208 : GALILEO E1 E5a E6,E5b,E5
  - 302,306,307 : BEIDOU B1, B3, B2
- **reqAmp** (*int or array\_like, optional*) – Lomb-Scargle Periodogram (LSP) amplitude significance criterion in volts/volts. Default is 7
- **e1** (*int, optional*) – elevation angle lower limit in degrees for the LSP. default is 5.
- **e2** (*int, optional*) – elevation angle upper limit in degrees for the LSP. default is 25.
- **h1** (*float, optional*) – The allowed LSP reflector height lower limit in meters. default is 0.5.

- **h2** (*float, optional*) – The allowed LSP reflector height upper limit in meters. default is 6.
- **sat** (*integer, optional*) – specific satellite number, default is None.
- **peak2noise** (*int, optional*) – peak to noise ratio of the periodogram values (periodogram peak divided by the periodogram noise). For snow and ice, 3.5 or greater, tides can be tricky if the water is rough (and thus you might go below 3 a bit, say 2.7 default is 3).
- **screenstats** (*boolean, optional*) – Whether to print stats to the screen. default is False.
- **plt** (*boolean, optional*) – Whether to print plots to the screen. default is True. Regardless, png files are made
- **azim1** (*float, optional*) – minimum azimuth angle (deg) default is 0.
- **azim2** (*float, optional*) – maximum azimuth angle (deg) default is 360.
- **ediff** (*float, optional*) – elevation angle difference, quality control parameter default is 2 degrees.
- **delTmax** (*float, optional*) – maximum allowed arc length, in minutes default is 75 minutes.
- **hires\_figs** (*bool, optional*) – eps instead of png files

### gnssrefl.quickLook\_function module

gnssrefl.quickLook\_function.**goodbad**(*fname, station, year, doy, h1, h2, PkNoise, reqAmp, freq, e1, e2, hires\_figs*)

makes a plot that shows “good” and “bad” reflector height retrievals as a function of azimuth

#### Parameters

- **fname** (*str*) – filename
- **station** (*str*) – 4 char station name
- **year** (*int*) – full year
- **doy** (*int*) – day of year
- **h1** (*float*) – minimum reflector height (m)
- **h2** (*float*) – max reflector height (m)
- **PkNoise** (*float*) – peak 2 noise QC
- **reqAmp** (*float*) – required LSP amplitude
- **freq** (*int*) – frequency
- **e1** (*float*) – minimum elevation angle (deg)
- **e2** (*float*) – maximum elevation angle (deg)
- **hires\_figs** (*bool*) – whether you want eps instead of png

#### Return type

plot is written \$REFL\_CODE/Files/station/quickLook\_summary.png

`gnssrefl.quickLook_function.quickLook_function(station, year, doy, snr_type, f, e1, e2, minH, maxH, reqAmp, pele, satsel, PkNoise, fortran, pltscreen, azim1, azim2, ediff, delTmax, hires_figs, **kwargs)`

This is the main function to compute spectral characteristics of a SNR file. It takes in all user inputs and calculates reflector heights. It makes two png files to summarize the data.

#### Parameters

- **station** (*str*) – station name (4 char)
- **year** (*int*) – full year
- **doy** (*int*) – day of year
- **snr\_type** (*int*) – snr file extension (i.e. 99, 66 etc)
- **f** (*int*) – frequency (1, 2, 5), etc
- **e1** (*float*) – minimum elevation angle in degrees
- **e2** (*float*) – maximum elevation angle in degrees
- **minH** (*float*) – minimum allowed reflector height in meters
- **maxH** (*float*) – maximum allowed reflector height in meters
- **reqAmp** (*float*) – is LSP amplitude significance criterion
- **pele** (*list of floats*) – is the elevation angle limits for the polynomial removal. units: degrees
- **satsel** (*int*) – satellite number
- **PkNoise** (*float*) – peak to noise ratio for QC
- **fortran** (*bool*) – whether external fortran translator is being explicitly called.
- **pltscreen** (*bool*) – whether you want plots sent to the terminal
- **azim1** (*float*) – minimum azimuth in degrees
- **azim2** (*float*) – maximum azimuth in degrees
- **ediff** (*float*) – QC parameter - restricts length of arcs (degrees)
- **delTmax** (*float*) – maximum arc length in minutes
- **hires\_figs** (*bool*) – whether to use eps instead of png

`gnssrefl.quickLook_function.read_snr_simple(obsfile)`

Loads the data from a SNR file into memory

#### Parameters

**obsfile** (*string*) – name of the SNR file

#### Returns

- **allGood** (*int*) – one for all is well, zero is for all is bad
- **sat** (*numpy array of floats*) – satellite numbers
- **ele** (*numpy array of floats*) – elevation angle (deg)
- **azi** (*numpy array of float*) – azimuth (deg)
- **t** (*numpy array of floats*) – seconds of the day (no leap seconds)
- **edot** (*numpy array of floats*) – derivative of elevation angle wrt time deg/sec

- **s1** (*numpy array of floats*) – L1 SNR
- **s2** (*numpy array of floats*) – L2 SNR
- **s5** (*numpy array of floats*) – L5 SNR
- **s6** (*numpy array of floats*) – L6 SNR
- **s7** (*numpy array of floats*) – L7 SNR
- **s8** (*numpy array of floats*) – L8 SNR
- **snrE** (*numpy array of booleans*) – whether SNR exists

### gnssrefl.quickLook\_function2 module

gnssrefl.quickLook\_function2.**colorful**(*a, px, pz, lw, fullcolor, ax*)

plots the quadrant periodograms

#### Parameters

- **a** (*int*) –
- **px** (*numpy array of floats*) – x axis of amplitude power spectrum
- **pz** (*numpy array of floats*) – y axis of amplitude power spectrum
- **lw** (*float*) – line width
- **fullcolor** – whether you want full color (if not, it is gray)
- **ax** (*axis handle*) –

gnssrefl.quickLook\_function2.**goodbad**(*fname, station, year, doy, h1, h2, PkNoise, reqAmp, freq, e1, e2, hires\_figs*)

makes a plot that shows “good” and “bad” reflector height retrievals as a function of azimuth

#### Parameters

- **fname** (*str*) – filename
- **station** (*str*) – 4 char station name
- **year** (*int*) – full year
- **doy** (*int*) – day of year
- **h1** (*float*) – minimum reflector height (m)
- **h2** (*float*) – max reflector height (m)
- **PkNoise** (*float*) – peak 2 noise QC
- **reqAmp** (*float*) – required LSP amplitude
- **freq** (*int*) – frequency
- **e1** (*float*) – minimum elevation angle (deg)
- **e2** (*float*) – maximum elevation angle (deg)
- **hires\_figs** (*bool*) – whether to use eps instead of png

#### Return type

plot is written \$REFL\_CODE/Files/station/quickLook\_summary.png

`gnssrefl.quickLook_function2.quickLook_function(station, year, doy, snr_type, f, e1, e2, minH, maxH, reqAmp, pele, satsel, PkNoise, fortran, pltscreen, azim1, azim2, ediff, delTmax, hires_figs, **kwargs)`

This is the main function to compute spectral characteristics of a SNR file. It takes in all user inputs and calculates reflector heights. It makes two png files to summarize the data.

This is a new version that tries to pick all rising and setting arcs, not just those constrained to 90 degree quadrants.

#### Parameters

- **station** (*str*) – station name (4 char)
- **year** (*int*) – full year
- **doy** (*int*) – day of year
- **snr\_type** (*int*) – snr file extension (i.e. 99, 66 etc)
- **f** (*int*) – frequency (1, 2, 5), etc
- **e1** (*float*) – minimum elevation angle in degrees
- **e2** (*float*) – maximum elevation angle in degrees
- **minH** (*float*) – minimum allowed reflector height in meters
- **maxH** (*float*) – maximum allowed reflector height in meters
- **reqAmp** (*float*) – is LSP amplitude significance criterion
- **pele** (*list of floats*) – is the elevation angle limits for the polynomial removal. units: degrees
- **satsel** (*int*) – satellite number
- **PkNoise** (*float*) – peak to noise ratio for QC
- **fortran** (*bool*) – whether external fortran translator is being explicitly called.
- **pltscreen** (*bool*) – whether you want plots sent to the terminal
- **azim1** (*float*) – minimum azimuth in degrees
- **azim2** (*float*) – maximum azimuth in degrees
- **ediff** (*float*) – QC parameter - restricts length of arcs (degrees)
- **delTmax** (*float*) – maximum arc length in minutes
- **hires\_figs** (*bool*) – whether to use eps instead of png

`gnssrefl.quickLook_function2.set_labels(ax, axisSize, fs)`

try to set the appropriate labels depending on the quadrant

#### Parameters

- **ax** (*dictionary*) – plot handles
- **axisSize** (*numpy array of floats*) – lists the amplitudes of the various periodograms in a given quadrant pairs of quad (0-3), amplitude
- **fs** (*int*) – font size

`gnssrefl.quickLook_function2.whichquad(iaz)`

#### Parameters

- **iaz** (*float*) – azimuth of the arc, degrees

- **a** (*int*) – quad number in funny system

## gnssrefl.quickPhase module

gnssrefl.quickPhase.**main**()

gnssrefl.quickPhase.**parse\_arguments**()

gnssrefl.quickPhase.**quickphase**(*station: str, year: int, doy: int, year\_end: int = None, doy\_end: int = None, snr: int = 66, fr: str = '20', e1: float = 5, e2: float = 30, plt: bool = False, screenstats: bool = False, gzip: bool = False*)

quickphase computes phase, which are subsequently used in vwc. The command line call is phase (which maybe we should change).

## Examples

### phase p038 2021 4

analyzes data for year 2021 and day of year 4

### phase p038 2021 1 -doy\_end 365

analyzes data for the whole year

## Parameters

- **station** (*str*) – 4 character ID of the station.
- **year** (*int*) – full Year to evaluate.
- **doy** (*int*) – day of year to evaluate.
- **year\_end** (*int, optional*) – year to end analysis. Using this option will create a range from year-year\_end. Default is None.
- **doy\_end** (*int, optional*) – Day of year to end analysis. Using this option will create a range of doy-doy\_end. If also using year\_end, then this will be the day to end analysis in the year\_end requested. Default is None.
- **snr** (*int, optional*) – SNR format. This tells the code what elevation angles are in the SNR file value options:
  - 66 (default) : data with elevation angles less than 30 degrees
  - 99 : data with elevation angles between 5 and 30 degrees
  - 88 : data with all elevation angles
  - 50 : data with elevation angles less than 10 degrees
- **fr** (*str, optional*) – GNSS frequency. Currently only supports L2C. Default is 20 (12c)
- **e1** (*float, optional*) – Elevation angle lower limit in degrees for the LSP. default is 5
- **e2** (*float, optional*) – Elevation angle upper limit in degrees for the LSP. default is 30
- **plt** (*bool, optional*) – Whether to plot results. Default is False
- **screenstats** (*bool, optional*) – Whether to print stats to the screen. Default is False

## Returns

- Saves a file for each day in the doy-doy\_end range (\$REFL\_CODE/<year>/phase/<station>/<doy>.txt)

- *columns in files* – year doy hour phase nv azimuth sat ampl emin emax delT aprioriRH freq estRH pk2noise LSPamp

## gnssrefl.quicklib module

`gnssrefl.quicklib.trans_time(tvd, ymd, convert_mjd, ydoy, xcol, ycol)`

translates time for quickplt

### Parameters

- **tvd** (*str*) – plain text file
- **ymd** (*bool*) – first three columns are year,month,day, hour, minute,second
- **convert\_mjd** (*bool*) – convert from MJD (column 1 designation) time is datetime obj
- **ydoy** (*bool*) – first two columns are year and day of year time is datetime obj
- **xcol** (*int*) – column number for x-axis in python speak
- **ycol** (*int*) – column number for y-axis in python speak

### Returns

- **tval** (*list*) – floats or datetime
- **yval** (*list*) – floats ?

## gnssrefl.quickplt module

`gnssrefl.quickplt.main()`

quick file plotting using matplotlib

a png file is saved in REFL\_CODE/Files in temp.png or to your preferred filename if outfile is given

Allows you to set x and y-axis limits with a title and various axes labels

a different symbol can also be set

## Examples

### quickplt txtfile 1 16

would plot column 1 on the x-axis and column 16 on the y-axis

### quickplt txtfile 1 16 -xlabel Time

would plot column 1 on the x-axis and column 16 on the y-axis and add Time on the x-axis label

### quickplt txtfile 1 16 -reverse T

would plot column 1 on the x-axis and column 16 on the y-axis it would reverse the y-axis parameter as you might want if you are plotting RH but want it to have the same sense as a tide gauge.

### quickplt txtfile 1 16 -ylimits 0 2

would restrict y-axis to be between 0 and 2

### Parameters

- **filename** (*str*) – name of file to be plotted
- **xcol** (*str*) – column number in the file for the x-axis parameter
- **ycol** (*str*) – column number in the file for the y-axis parameter

- **mjd** (*str*) – T or True, code will convert MJD to datetime, optional
- **xlabel** (*str*, *optional*) – label for x-axis
- **ylabel** (*str*) – label for y-axis
- **symbol** (*str*, *optional*) – prescribe the marker used in the plot
- **reverse** (*str*, *optional*) – T or True, to reverse y-axis limits
- **title** (*str*, *optional*) – title for plot
- **outfile** (*str*, *optional*) – name of png file to store plot
- **ylimits** (*float*, *optional*) – pair of yaxis limits
- **xlimits** (*float*, *optional*) – pair of xaxis limits

### gnssrefl.read\_snr\_files module

`gnssrefl.read_snr_files.compress_snr_files(wantCompression, obsfile, obsfile2, TwoDays, gzip)`  
compresses SNR files

#### Parameters

- **wantCompression** (*bool*) – whether the file should be compressed again
- **obsfile** (*str*) – name of first SNR file
- **obsfile2** (*str*) – name of second SNR file
- **TwoDays** (*bool*) – whether second file is being input
- **gzip** (*bool*) – whether you want to gzip/gunzip the file

`gnssrefl.read_snr_files.read_one_snr(obsfile, ifile)`  
reads a SNR file, changes units (linear) and stores as variables

#### Parameters

- **obsfile** (*str*) – SNR file name
- **ifile** (*int*) – 1 for primary file or 2 for the day before the primary file

#### Returns

- **sat** (*numpy array of int*) – satellite number
- **ele** (*numpy array of floats*) – elevation angle in degrees
- **azi** (*numpy array of floats*) – azimuth in degrees
- **t** (*numpy array of floats*) – time in seconds of the day
- **edot** (*numpy array of floats*) – elevation angle derivative (units?)
- **s1** (*numpy array of floats*) – L1 SNR in dB-Hz
- **s2** (*numpy array of floats*) – L2 SNR in dB-Hz
- **s5** (*numpy array of floats*) – L5 SNR in dB-Hz
- **s6** (*numpy array of floats*) – L6 SNR in dB-Hz
- **s7** (*numpy array of floats*) – L7 SNR in dB-Hz
- **s8** (*numpy array of floats*) – L8 SNR in dB-Hz



- **snrE** (*bool list*) – whether the SNR exists for that Frequency

`gnssrefl.read_snr_files.read_snr_multiday(obsfile, obsfile2, twoDays, dec=1)`

originally meant to make snr arrays longer than a day to take care of midnight crossing. not currently invoked.

Snr data have units changed to linear units I believed.

#### Parameters

- **obsfile** (*string*) – name of first SNR input file
- **obsfile2** (*string*) – name of second SNR input file
- **twoDays** (*boolean*) – False (default) for using only the first file
- **dec** (*int*) – decimation value. 1 means do nothing
- **Results** –
- ----- –
- **allGood1** (*numpy array*) –
- **sat** (*numpy array*) – satellite numbers
- **ele** (*numpy array*) – elevation angle (degrees)
- **azi** (*numpy array*) – azimuth angles (degrees)
- **t** (*numpy array*) – time, seconds of the day, GPS time
- **edot** (*numpy array*) – derivative of elevation angle with respect to time
- **s1** (*numpy array*) – SNR on L1 frequency
- **s2** (*numpy array*) – SNR on L2 frequency
- **s5** (*numpy array*) – SNR on L5 frequency
- **s6** (*numpy array*) – SNR on L6 frequency
- **s7** (*numpy array*) – SNR on L7 frequency
- **s8** (*numpy array*) – SNR on L8 frequency
- **snrE** (*boolean*) – whether it exists

#### gnssrefl.refl\_zones module

`gnssrefl.refl_zones.FresnelZone(f, e, h)`

based on GPS Tool Box Roesler and Larson (2018). Original source is Felipe Nievinski as published in the appendix of Larson and Nievinski 2013 this code assumes a horizontal, untilted reflecting surface

#### Parameters

- **f** (*int*) – frequency (1,2, or 5)
- **e** (*float*) – elevation angle (deg)
- **h** (*float*) – reflector height (m)

#### Returns

**firstF** – [a, b, R ] in meters where: a : is the semi-major axis, aligned with the satellite azimuth  
b : is the semi-minor axis R : locates the center of the ellispe on the satellite azimuth direction (theta)

**Return type**

list of floats

`gnssrefl.refl_zones.calcAzEl_new(prn, newf, recv, u, East, North)`

function to gather azel for all low elevation angle data this is used in the reflection zone mapping tool

**Parameters**

- **prn** (*int*) – satellite number
- **newf** (*3 vector of floats*) – cartesian coordinates of the satellite (meters)
- **recv** (*3 vector of floats*) – receiver coordinates (meters)
- **u** (*3 vector*) – cartesian unit vector for up
- **East** (*3 vector*) – cartesian unit vector for east direction
- **North** (*3 vector*) – cartesian unit vector for north direction

**Returns****tv** – list of satellite tracks [prn number, elevation angle, azimuth angle]**Return type**

numpy array of floats

`gnssrefl.refl_zones.calcAzEl_newish(prn, newf, recv, u, East, North)`

should be consolidated with the other function.but who has the time!

**Parameters**

- **prn** (*int*) – satellite number ?
- **newf** –
- **u** (*numpy array*) – up unit vector
- **East** –
- **North** –

**Returns****tv****Return type**

numpy array

`gnssrefl.refl_zones.makeEllipse_latlon(freq, el, h, azim, latd, lngd)`

for given fresnel zone, produces coordinates of an ellipse

**Parameters**

- **freq** (*int*) – frequency
- **el** (*float*) – elevation angle in degrees
- **h** (*float*) – reflector height in meters
- **azim** (*float*) – azimuth in degrees
- **latd** (*float*) – latitude in degrees
- **lngd** (*float*) – longitude in degrees

**Returns**

- **lngdnew** (*float*) – new longitudes in degrees

- **latdnew** (*float*) – new latitudes in degrees

`gnssrefl.refl_zones.makeFresnelEllipse(A, B, center, azim)`

make an Fresnel zone given size, center, and orientation

#### Parameters

- **A** (*float*) – semi-major axis of ellipse in meters
- **B** (*float*) – semi-minor axis of ellipse in meters
- **center** (*float*) – center of the ellipse, provided as distance along the satellite azimuth direction
- **azimuth** (*float*) – azimuth angle of ellipse in degrees. this will be clockwise positive as defined from north

#### Returns

- **x** (*numpy array of floats*) – x value of cartesian coordinates of ellipse
- **y** (*numpy array of floats*) – y value of cartesian coordinates of ellipse
- **xcenter** (*float*) – x value for center of ellipse in 2-d cartesian
- **ycenter** (*float*) – y value for center of ellipse in 2-d cartesian

`gnssrefl.refl_zones.make_FZ_kml(station, filename, freq, el_list, h, lat, lng, azlist)`

makes fresnel zones for given azimuth and elevation angle lists.

#### Parameters

- **station** (*str*) – four character station name
- **filename** (*str*) – output filename (the kml extension should already be there)
- **freq** (*int*) – frequency (1,2, or 5)
- **el\_list** (*list of floatss*) – elevation angles
- **h** (*float*) – reflector height in meters
- **lat** (*float*) – latitude in deg
- **lng** (*float*) – longitude in degrees
- **azlist** (*list of floats*) – azimuths

`gnssrefl.refl_zones.nyquist_simple(t, elev, azims, emin, emax, azriseset, reqsamplerate)`

given numpy array of elevation angles (elev) and limits (emin,emax) and azriseset, reqsamplerate

#### Parameters

- **t** – cannot remember
- **elev** (*numpy array of floats*) – elevation angle of rising/setting arcs
- **azims** (*numpy array of floats*) – azimuths of rising/setting arcs
- **emin** (*float*) – minimum elevation angle, degrees
- **emax** (*float*) – maximum elevation angle, degrees
- **azriseset** – cannot remember
- **reqsamplerate** (*float*) – requested receiver sampling rate

`gnssrefl.refl_zones.rising_setting_new(recv, el_range, obsfile)`

Calculates potential rising and setting arcs

**Parameters**

- **recv** (*list of floats*) – Cartesian coordinates of station in meters
- **el\_range** (*list of floats*) – elevation angles in degrees
- **obsfile** (*str*) – orbit filename

**Returns**

**azlist** – azimuth angle (deg), PRN, elevation angle (Deg)

**Return type**

list of floats

`gnssrefl.refl_zones.save_reflzone_orbits()`

check that orbit files exist for reflection zone code. downloads to \$REFL\_CODES\$/Files directory if needed

**Returns**

**foundfiles** – whether needed files were found

**Return type**

bool

`gnssrefl.refl_zones.set_azlist_multi_regions(sectors, azlist)`

edits initial azlist to restrict to given azimuth sectors. assumes that illegal list of sectors have been checked (i.e. no negative azimuths, they should be pairs, and increasing)

**Parameters**

- **sectors** (*list of floats*) – min and max azimuth (degrees). Must be in pairs, no negative numbers
- **azlist** (*list of floats*) – list of tracks, [azimuth angle, satNumber, elevation angle ]

**Returns**

**azlist2** – same format as before, but with azimuths removed outside the restricted zones

**Return type**

list of floats

`gnssrefl.refl_zones.set_final_azlist(alang, a2ang, azlist)`

edits initial azlist to restrict to given azimuths

**Parameters**

- **alang** (*float*) – minimum azimuth (degrees)
- **a2ang** (*float*) – maximum azimuth (degrees)
- **azlist** (*list of floats*) – list of tracks, [azimuth angle, satNumber, elevation angle ]

**Returns**

**azlist**

**Return type**

list of floats

`gnssrefl.refl_zones.set_system(system)`

finds the file needed to compute orbits for reflection zones

**Parameters**

- **system** (*str*) – gps, glonass, beidou, or galileo
- **it** (*int*) – simple pointer from former code. 1 is GPS, 2 is Glonass etc

**Returns**

**orbfile** – orbit filename with Cartesian coordinates for one day

**Return type**

str

```
gnssrefl.refl_zones.write_coords(lng, lat)
```

**Parameters**

- **lng** (*list of floats*) – longitudes in degrees
- **lat** (*list of floats*) – latitudes in degrees

**Returns**

**points** – for google maps

**Return type**

list of pairs of long/lat

**gnssrefl.refl\_zones\_cl module**

```
gnssrefl.refl_zones_cl.main()
```

```
gnssrefl.refl_zones_cl.parse_arguments()
```

```
gnssrefl.refl_zones_cl.reflzones(station: str, azim1: int = 0, azim2: int = 360, lat: float = None, lon: float = None, height: float = None, RH: str = None, fr: int = 1, el_list: float = [], azlist: float = [], system: str = 'gps', output: str = None)
```

Creates a KML file for reflection zones to be used in Google Earth

If station is in the UNR database, those lat/lon/el\_height values are used. You may override those values with the optional inputs.

The output file will be stored in REFL\_CODE/Files/kml unless you specify an output name. In that case it will go into your working directory

**Examples****refl\_zones p041 -RH 2**

standard Fresnel zones for all azimuths, GPS and L1 frequency, RH of 2 meters

**refl\_zones sc02 -fr 2 -azlist 40 240**

Fresnel zones for limited azimuths, GPS and L2 frequency. RH is mean sea level

**refl\_zones p041 -RH 5 -system galileo**

Fresnel zones for reflector height of 5 meters and Galileo L1

**Parameters**

- **station** (*str*) – station name
- **azim1** (*int, optional*) – min azimuth angle in deg
- **azim2** (*int, optional*) – max azimuth angle in deg
- **lat** (*float, optional*) – latitude in deg

- **lon** (*float*, *optional*) – longitude in deg
- **height** (*float*, *optional*) – ellipsoidal height in m
- **RH** (*str*, *optional*) – user-defined reflector height (m) default is to use sea level as the RH
- **fr** (*int*, *optional*) – frequency (only 1,2, or 5 allowed)
- **el\_list** (*list of floats*) – elevation angles desired (deg) default is 5, 10, 15
- **azlist** (*list of floats*, *optional*) – azimuth angle regions (deg) Must be in pairs, i.e. 0 90 180 270
- **system** (*str*, *optional*) – name of constellation (gps, glonass, galileo, beidou allowed) default is gps
- **output** (*str*, *optional*) – name for kml file

**Return type**

Creates a KML file

**gnssrefl.refraction module**

written in python from original TU Vienna codes for GMF

`gnssrefl.refraction.corr_el_angles(el_deg, press, temp)`

Corrects elevation angles for refraction using simple angle bending model

**Parameters**

- **el\_deg** (*numpy array of floats*) – elevation angles in degrees
- **press** (*float*) – pressure in hPa
- **temp** (*float*) – temperature in degrees C

**Returns**

**corr\_el\_deg** – corrected elevation angles (in degrees)

**Return type**

numpy array of floats

`gnssrefl.refraction.gpt2_1w(station, dmjd, dlat, dlon, hell, it)`

**Parameters**

- **station** (*str*) – station name
- **dmjd** (*float*) – modified Julian date (scalar, only one epoch per call is possible)
- **dlat** (*float*) – ellipsoidal latitude in radians  $[-\pi/2; +\pi/2]$
- **dlon** (*float*) – longitude in radians  $[-\pi; \pi]$  or  $[0; 2\pi]$
- **hell** (*float*) – ellipsoidal height in m
- **it** (*integer*) – case 1: no time variation but static quantities  
case 0: with time variation (annual and semiannual terms)

**Returns**

- **p** (*float*) – pressure in hPa
- **T** (*float*) – temperature in degrees Celsius
- **dT** (*float*) – temperature lapse rate in degrees per km

- **Tm** (*float*) – mean temperature of the water vapor in degrees Kelvin
- **e** (*float*) – water vapor pressure in hPa
- **ah** (*float*) – hydrostatic mapping function coefficient at zero height (VMF1)
- **aw** (*float*) – wet mapping function coefficient (VMF1)
- **la** (*float*) – water vapor decrease factor
- **undu** (*float*) – geoid undulation in m

`gnssrefl.refraction.look_for_pickle_file()`

latest attempt to solve the dilemma of the pickle file needed for the refraction correction

#### Returns

- **foundit** (*bool*) – whether pickle file found
- **fullpname** (*str*) – full path to the pickle file

`gnssrefl.refraction.readWrite_gpt2_1w(xdir, station, site_lat, site_lon)`

makes a grid for refraction correction

#### Parameters

- **xdir** (*str*) – directory for output
- **station** (*str*) – station name, 4 ch
- **lat** (*float*) – latitude in degrees
- **lon** (*float*) – longitude in degrees

`gnssrefl.refraction.read_4by5(station, dlat, dlon, hell)`

reads existing grid points for a given location

#### Parameters

- **station** (*string*) – name of station
- **dlat** (*float*) – latitude in degrees
- **dlon** (*float*) – longitude in degrees
- **hell** (*float*) – ellipsoidal height in meters

#### Returns

- **pgrid** (*4 by 5 numpy array*) – pressure in hPa
- **Tgrid** (*4 by 5 numpy array*) – temperature in C
- **Qgrid** (*4 by 5 numpy array*)
- **dTgrid** (*4 by 5 numpy array*) – temperature lapse rate in degrees per km
- **u** (*4 by 1 numpy array*) – geoid undulation in meters
- **Hs** (*4 by 1 numpy array*)
- **ahgrid** (*4 by 5 numpy array*) – hydrostatic mapping function coefficient at zero height (VMF1)
- **awgrid** (*4 by 5 numpy array*) – wet mapping function coefficient (VMF1)
- **lagrid** (*4 by 5 numpy array*)
- **Tmgrid** (*4 by 5 numpy array*) – mean temperature of the water vapor in degrees Kelvin

- *requires that an environment variable exists for REFL\_CODE*

### gnssrefl.rh\_plot module

gnssrefl.rh\_plot.main()

gnssrefl.rh\_plot.parse\_arguments()

gnssrefl.rh\_plot.rh\_plot(*station: str, year: int, csvfile: bool = False, plt: bool = True, extension: str = "",  
doy1: int = 1, doy2: int = 366, ampl: float = 0, h1: float = 0.0, h2: float = 300.0,  
azim1: int = 0, azim2: int = 360, peak2noise: float = 0*)

#### Parameters

- **station** (*string*) – 4 character id of the station.
- **year** (*integer*) – Year
- **csvfile** (*boolean, optional*) – Set to True if you prefer csv to plain txt. default is False.
- **plt** (*boolean, optional*) – To print plots to screen or not. default is TRUE.
- **extension** (*string, optional*) – Solution subdirectory. default is empty string.
- **doy1** (*integer, optional*) – Initial day of year default is 1.
- **doy2** (*integer, optional*) – End day of year. default is 366.
- **ampl** (*float*) – New amplitude constraint default is 0.
- **azim1** (*int, optional*) – New min azimuth default is 0.
- **azim2** (*int, optional*) – New max azimuth default is 360.
- **h1** (*float optional*) – lowest allowed reflector height default is 0
- **h2** (*float optional*) – highest allowed reflector height default is 300
- **peak2noise** (*float, optional*) – New peak to noise constraint default is 0.

### gnssrefl.rinex2snr module

class gnssrefl.rinex2snr.constants

Bases: object

**c** = 299792458

**mu** = 3986005000000000.0

**omegaEarth** = 7.2921151467e-05

gnssrefl.rinex2snr.conv2snr(*year, doy, station, option, orbtype, receiverrate, dec\_rate, archive, fortran,  
translator*)

convert RINEX files to SNR files

#### Parameters

- **year** (*int*) – full year
- **doy** (*int*) – day of year
- **option** (*int*) – snr choice (66, 99 etc)



- **orbtype** (*str*) – orbit source (nav, gps, gnss, etc)
- **receiverrate** (*int*) – sampling interval of the GPS receiver, e.g. 1, 30, 15
- **dec\_rate** (*int*) – decimation value to reduce file size
- **archive** (*str*) – external location (archive) of the rinex files
- **fortran** (*bool*) – whether fortran translator to be used. this is here for backwards compatability
- **translator** (*str*) – hybrid, python, or fortran

`gnssrefl.rinex2snr.elev_limits(snoption)`

For given SNR option, returns elevation angle limits

**Parameters**

**snoption** (*integer*) – snr file delimiter

**Returns**

- **emin** (*float*) – minimum elevation angle (degrees)
- **emax** (*float*) – maximum elevation angle (degrees)

`gnssrefl.rinex2snr.extract_snr(prn, con, obslist, obsdata, prntoidx, not_ij, emp)`

`gnssrefl.rinex2snr.get_local_rinexfile(rfile, localpath2)`

look for a plain or gzipped version of the rinex 2.11 file in the year subdirectories copies it to the local directory.  
this method stops the code from deleting your rinex files

`localpath2 = os.environ['REFL_CODE'] + '/' + cyyyy + '/rinex/' + station + '/'`

**Parameters**

- **rfile** (*str*) – version2 rinexfile name
- **localpath2** (*str*) – location of the file

**Returns**

**allgood** – whether file found

**Return type**

bool

`gnssrefl.rinex2snr.go_from_crxgz_to_rnx(c3gz, deletecrx=True)`

checks to see if rinex3 file exists, gunzip if necessary, run hatanaka, if necessary

**Parameters**

- **c3gz** (*str*) – filename for a gzipped RINEX 3 Hatanaka file
- **bool** (*deletecrx* =) – whether to delete the crx file

**Returns**

- **translated** (*bool*) – if file successfully found and available
- **rnx** (*str*) – name of gunzipped and decompressed RINEX 3

`gnssrefl.rinex2snr.navorbits(navfile, obstimes, observationdata, obslist, prntoidx, gpssatlist, snrfile, s1exist, s2exist, s5exist, up, East, North, emin, emax, recv, dec_rate, log)`

Strandberg nav reading file?

**Parameters**

- **navfile** (*string*) –

- **obstimes** –
- **observationdata** –
- **obslist** –
- **prn2oidx** –
- **gpssatlist** –
- **snrfile** (*str*) – name of the output file
- **s1exist** –
- **s2exist** –
- **s5exist** –
- *! (This is for GPS only files) –*
- **format** (*navfile is nav broadcast ephemeris in RINEX*) –
- **info** (*inputs are rinex*) –
- **obstimes** –
- **observationdata** –
- **prntoidx** –
- **gpssatlist** –
- **existence** (*various bits about SNR*) –
- **name** (*snrfile is output*) –
- **file** (*log is for screen outputs - now going to a*) –

`gnssrefl.rinex2snr.print_archives()`

feeble attempt to print list of archives to screen ...

`gnssrefl.rinex2snr.quickname(station, year, cyy, cdoy, csnr)`

creates filename for a local SNR file

#### Parameters

- **station** (*str*) – station name, 4 character
- **year** (*int*) – full year
- **cyy** (*str*) – two character year
- **cdoy** (*str*) – three character day of year
- **csnr** (*str*) – snr ending, i.e. ‘66’ or ‘99’

#### Returns

**fname** – full filename including the directory

#### Return type

`str`

`gnssrefl.rinex2snr.readSNRval(s1exist, s2exist, s5exist, observationdata, prntoidx, sat, i)`

what it looks like only reads GPS data for now interface between Joakim’s code and mine ...

#### Parameters

- **s1exist** (*boolean*) –

- **s2exist** (*boolean*) –
- **s5exist** (*boolean*) –

#### Returns

- *s1*
- *s2*
- *s5*

`gnssrefl.rinex2snr.rnx2snr(obsfile, navfile, snrfile, snroption, year, month, day, dec_rate, log)`

Converts a rinex v2.11 obs file using Joakim's rinex reading code

#### Parameters

- **obsfile** (*str*) – RINEX 2.11 filename
- **navfile** (*str*) – navigation file
- **snrfile** (*str*) – SNR filename
- **snroption** (*integer*) – kind of SNR file requested
- **year** (*int*) – full year
- **month** (*int*) – calendar month
- **day** (*int*) – calendar day
- **dec\_rate** (*int*) – decimation rate in seconds

`gnssrefl.rinex2snr.run_rinex2snr(station, year_list, doy_list, isnr, orbtype, rate, dec_rate, archive, fortran, nol, overwrite, translator, srate, mk, skipit, stream, strip, bkg, screenstats)`

main code to convert RINEX files into SNR files

#### Parameters

- **station** (*string*) – 4 or 9 character station name. 6 ch allowed for japanese archive
- **year\_list** (*list of int*) – years to be analyzed
- **doy\_list** (*list of integers*) – doys to be analyzed
- **isnr** (*integer*) – SNR file type choice
- **orbtype** (*string*) – orbit type, e.g. nav, rapid, gnss
- **rate** (*string*) – general sample rate. high: use 1-Hz area in the archive low: use default area in the archive
- **dec\_rate** (*integer*) – decimation value
- **archive** (*string*) – choice of GNSS archive
- **fortran** (*boolean*) – whether the fortran rinex translator is to be used default: false
- **nol** (*boolean*) – True: assumes RINEX files are in local directory False (default): will look at multiple - or specific archive
- **overwrite** (*boolean*) – False (default): if SNR file exists, SNR file not made True: make a new SNR file
- **translator** (*string*) – hybrid (default), fortran, or python hybrid uses fortran within the python code
- **srate** (*integer*) – sample rate for RINEX 3 files

- **mk** (*boolean*) – make option
- **skipit** (*int*) – skips making files every day, so a value of 7 means weekly. 1 means do every day
- **strip** (*boolean*) – reduces observables to only SNR (too many observables, particularly in RINEX 2 files will break the RINEX translator)
- **bkg** (*str*) – location of bkg files, EUREF or IGS
- **screenstats** (*bool*) – whether print statements come to screen

`gnssrefl.rinex2snr.satorb(week, sec_of_week, ephem)`

Calculate GPS satellite orbits

**Parameters**

- **week** (*integer*) – GPS week
- **sec\_of\_week** (*float*) – GPS seconds of the week
- **ephem** (*ephemeris block*) –

**Returns**

the x,y,z, coordinates of the satellite in meters and relativity correction (also in meters), so you add, not subtract

**Return type**

numpy array

`gnssrefl.rinex2snr.satorb_prop(week, secweek, prn, rrec0, closest_ephem)`

Calculates and returns geometric range (in metres) given time (week and sec of week), prn, receiver coordinates (cartesian, meters) this assumes someone was nice enough to send you the closest ephemeris returns the satellite coordinates as well, so you can use htem in the A matrix

**Parameters**

- **week** (*integer*) – GPS week
- **secweek** (*integer*) – GPS second of the week
- **prn** (*integer*) – satellite number
- **rrec0** (*3vector*) – receiver coordinates, meters

**Returns**

**SatOrbn** – floats, Cartesian location of satellite in meters [x,y,z]

**Return type**

3vector

`gnssrefl.rinex2snr.satorb_prop_sp3(iX, iY, iZ, recv, Tp, ij)`

for satellite number prn and receiver coordinates rrec0 find the x,y,z coordinates at time secweek

**Parameters**

- **iX** (*float*) –
- **iY** (*float*) –
- **iZ** (*float*) –
- **recv** (*3 vector, float*) –
- **Tp** –
- **ij** –

- *it (sp3 has the orbit information in) –*

`gnssrefl.rinex2snr.the_makan_option(station, cyyyy, cyy, cday)`

this ugly looking code checks a bazillion versions of RINEX versions (Z, gz, regular, hatanaka) both in the working directory and in an external rinex area \$REFL\_CODE/rinex/station/year

turns whatever it finds into a regular RINEX file in the working directory that file WILL be deleted, but it will not delete those stored externally.

#### Parameters

- **station** (*str*) – station name (4 ch)
- **yyyy** (*str*) – 4 ch year
- **cyy** (*str*) – two ch year
- **cday** (*str*) – three ch day of year

### gnssrefl.rinex2snr\_cl module

command line tool for the rinex2snr module it translates rinex files and makes SNR files

compile the fortran first `f2py -c -m gnssrefl.gpssnr gnssrefl/gpssnr.f`

`gnssrefl.rinex2snr_cl.main()`

`gnssrefl.rinex2snr_cl.parse_arguments()`

`gnssrefl.rinex2snr_cl.rinex2snr(station: str, year: int, doy: int, snr: int = 66, orb: str = None, rate: str = 'low', dec: int = 0, fortran: bool = False, noloop: bool = False, archive: str = 'all', doy_end: int = None, year_end: int = None, overwrite: bool = False, translator: str = 'hybrid', samplerate: int = 30, stream: str = 'R', mk: bool = False, weekly: bool = False, strip: bool = False, screenstats: bool = False)`

rinex2snr translates RINEX files to a new file in SNR format. This function will also fetch orbit files for you. RINEX obs files are provided by the user or fetched from a long list of archives. The default is RINEX 2.11 files

Default is GPS only until day of year 137, 2021 when rapid GFZ orbits became available. If you still want to use the nav message, i.e. GPS only, you can request it.

bkg no longer a boolean input - must be specified with archive name, i.e. bkg-igs or bkg-euref

### Examples

**rinex2snr mchn 2018 15 -archive sopac**

station mchn, year/doy 2022/15, sopac archive using GPS orbits

**rinex2snr mchn 2022 15 -archive sopac**

station mchn, year/doy 2022/15, sopac archive using multi-GNSS GFZ orbits

**rinex2snr mchn 2022 15 -archive sopac -orb gps**

station mchn, year/doy 2022/15, sopac archive using GPS orbits

**rinex2snr mchn 2022 15 -orb rapid -archive sopac**

now explicitly using multi-GNSS orbits

**rinex2snr p041 2022 15 -orb rapid -rate high -archive unavco**

now using high-rate data from unavco and multi-GNSS orbits

**rinex2snr p041 2022 15 -nolook T**

using your own data stored as p0410150.22o in the working directory your RINEX o file may also be gzipped.

**rinex2snr mchl00aus 2022 15 -orb rapid -archive ga**

30 sec data for mchl00aus and Geoscience Australia

**rinex2snr warn00deu 2023 87 -dec 5 -rate high -samplerate 1 -orb rapid -archive bkg-igs -stream S**

1 sec data for warn00deu, 1 sec decimated to 5 sec, multi-GNSS, bkg IGS archive, streamed

**RINEX3 30 second archives supported**

bev, bkg-euref, bkg-igs, cddis, epn, ga, gfz, nrcan, sonel

**RINEX3 15 sec archives**

bfg, unavco

**RINEX3 1 sec**

bkg-igs, bkg-euref, cddis, maybe nrcan

**Parameters**

- **station** (*str*) – 4 or 9 character ID of the station, preferably lowercase
- **year** (*int*) – Year
- **doy** (*int*) – Day of year
- **snr** (*int*, *optional*) – SNR format. This tells the code what elevation angles to save data for. Will be the snr file ending. value options:
  - 66 (default) : saves all data with elevation angles less than 30 degrees
  - 99 : saves all data with elevation angles between 5 and 30 degrees
  - 88 : saves all data
  - 50 : saves all data with elevation angles less than 10 degrees
- **orb** (*str*, *optional*) – Which orbit files to download. Value options:
  - gps (default) : will use GPS broadcast orbit
  - gps+glos : will use JAXA orbits which have GPS and Glonass (usually available in 48 hours)
  - gnss : use GFZ final orbits, which is multi-GNSS (available in 3-4 days?), but from CDDIS archive
  - gnss-gfz : GFZ orbits downloaded from GFZ instead of CDDIS, but do they include beidou?. Same as gnss3?
  - nav : GPS broadcast, perfectly adequate for reflectometry. Same as gps.
  - igs : IGS precise, GPS only
  - igr : IGS rapid, GPS only
  - jax : JAXA, GPS + Glonass, within a few days, missing block III GPS satellites
  - gbm : GFZ Potsdam, multi-GNSS, not rapid, via CDDIS
  - grg : French group, GPS, Galileo and Glonass, not rapid
  - esa : ESA, multi-GNSS
  - gfr : GFZ rapid, GPS, Galileo and Glonass, since May 17 2021

rapid : GFZ rapid, multi-GNSS

ultra: GFZ ultra-rapid, multi-GNSS

- **rate** (*str*, *optional*) – The data rate. Rather than numerical value, this tells the code which folder to use value options:

low (default) : standard rate data. Usually 30 sec, but sometimes 15 sec.

high : high-rate data

- **dec** (*int*, *optional*) – Decimation rate. 0 is default.
- **fortran** (*bool*, *optional*) – Whether to use fortran to translate the rinex files.
- **nolook** (*bool*, *optional*) – tells the code to retrieve RINEX files from your local machine
- **archive** (*str*, *optional*) – Select which archive to get the files from. Default is all value options:

bev : (Austria Federal Office of Metrology and Surveying)

bfg : (German Agency for water research, only Rinex 3, requires password)

bkg-igs : EUREF for (German Agency for Cartography and Geodesy)

bkg-euref : IGS for (German Agency for Cartography and Geodesy)

cddis : (NASA's Archive of Space Geodesy Data)

ga : (Geoscience Australia)

gfz : (GFZ, Germany)

ignes : IGN in Spain, only RINEX 3

jp : (GSI, Japan requires password)

jeff : (My good friend Professor Freymueller!)

ngs : (National Geodetic Survey, USA)

nrcan : (Natural Resources Canada)

nz : (GNS, New Zealand)

sonel : (?)

sopac : (Scripps Orbit and Permanent Array Center)

special : (set aside files at UNAVCO for reflectometry users)

unavco : (University Navstar Consortium, now Earthscope)

all : (searches sopac, unavco, and sonel )

- **doy\_end** (*int*, *optional*) – end day of year to be downloaded.
- **year\_end** (*int*, *optional*) – end year.
- **overwrite** (*bool*, *optional*) – Make a new SNR file even if one already exists (overwrite existing file). Default is False.
- **translator** (*str*, *optional*) – hybrid (default) : uses a combination of python and fortran to translate the files.

fortran : uses fortran to translate (requires the fortran translator executable)

python : uses python to translate. (Warning: This can be very slow)

- **srate** (*int*, *optional*) – sample rate for RINEX 3 only. Default is 30.
- **mk** (*bool*, *optional*) – The Makan option. Use True for uppercase station names. Default is False.
- **weekly** (*bool*, *optional*) – Takes 1 out of every 7 days in the doy-doy\_end range (one file per week) - used to save cpu time. Default is False.
- **strip** (*bool*, *optional*) – Reduces observables since the translator does not allow more than 25 Default is False.
- **screenstats** (*bool*, *optional*) – if true, prints more information to the screen

### gnssrefl.rinex3\_rinex2 module

Translates rinex3 to rinex2. relies on gfzrnx

`gnssrefl.rinex3_rinex2.main()`

Converts a RINEX 3 file into a RINEX 2.11 file. Uses gfzrnx.

#### Parameters

- **rinex3** (*str*) – filename for RINEX 3 file
- **rinex2** (*str*, *optional*) – filename for RINEX 2.11 file
- **dec** (*integer*, *optional*) – decimation value (seconds)
- **gpsonly** (*bool*, *optional*) – whether to remove everything except GPS. Default is False

### gnssrefl.rinex3\_snr module

`gnssrefl.rinex3_snr.main()`

Creates SNR file from RINEX 3 file that is stored locally Requires the gfzrnx executable to be available.

#### Parameters

- **rinex3** (*str*) – name of RINEX3 file
- **orb** (*str*) – optional orbit choice. default is gbm
- **snr** (*int*) – snr file choice. default is 66

### gnssrefl.rinpy module

**exception** `gnssrefl.rinpy.RinexError`

Bases: Exception

`gnssrefl.rinpy.getrinexversion(filename)`

Scan the file for RINEX version number.

#### Parameters

**filename** (*str*) – Filename of the rinex file

#### Returns

**version** – Version number.

#### Return type

str



`gnssrefl.rinpy.loadrinexfromnpz(npzfile)`

Load data previously stored in npz-format

**Parameters**

**npzfile** (*str*) – Path to the stored data.

**Returns**

**observationdata**, **satlists**, **prntoidx**, **obstypes**, **header**, **obstimes** – Data in the same format as returned by `processrinexfile`

**Return type**

dict

`gnssrefl.rinpy.mergerinexfiles(filelist, savefile=None)`

Process several rinexfiles and merges them into one file.

Can be used to for example merge several rinexfiles from the same day to a single file. All files must be from the same receiver and have the same version. No guarantees are given if files are from different receivers.

!!! Currently only functional for RINEX3. !!!

**Parameters**

- **filename** (*str*) – Filename of the rinex file
- **savefile** (*str*, *optional*) – Name of file to save data to. If supplied the data is saved to a compressed npz file.

**Returns**

- **observationdata** (*dict*) – Dict with a nobs x nsats x nobstypes nd-array for each satellite constellation containing the measurements. The keys of the dict correspond to the systemletter as used in RINEX files (G for GPS, R for GLONASS, etc).  
  
nobs is the number of observations in the RINEX data, nsats the number of visible satellites for the particular system during the whole measurement period, and nobstypes is the number of different properties recorded.
- **satlists** (*dict*) – Dict containing the full list of visible satellites during the whole measurement period for each satellite constellation.
- **prntoidx** (*dict*) – Dict which for each constellation contains a dict which translates the PRN number into the index of the satellite in the observationdata array.
- **obstypes** (*dict*) – Dict containing the observables recorded for each satellite constellation.
- **header** (*dict*) – Dict containing the header information from the first RINEX file.
- **obstimes** (*list[datetime.datetime]*) – List of time of measurement for each measurement epoch.

`gnssrefl.rinpy.processrinexfile(filename, savefile=None)`

Process a RINEX file into python format

**Parameters**

- **filename** (*str*) – Filename of the rinex file
- **savefile** (*str*, *optional*) – Name of file to save data to. If supplied the data is saved to a compressed npz file.

**Returns**

- **observationdata** (*dict*) – Dict with a nobs x nsats x nobstypes nd-array for each satellite constellation containing the measurements. The keys of the dict correspond to the systemletter as used in RINEX files (G for GPS, R for GLONASS, etc).

nobs is the number of observations in the RINEX data, nsats the number of visible satellites for the particular system during the whole measurement period, and nobstypes is the number of different properties recorded.

- **satlists** (*dict*) – Dict containing the full list of visible satellites during the whole measurement period for each satellite constellation.
- **prntoidx** (*dict*) – Dict which for each constellation contains a dict which translates the PRN number into the index of the satellite in the observationdata array.
- **obstypes** (*dict*) – Dict containing the observables recorded for each satellite constellation.
- **header** (*dict*) – Dict containing the header information from the RINEX file.
- **obstimes** (*list[datetime.datetime]*) – List of time of measurement for each measurement epoch.

`gnssrefl.rinpy.readheader(lines, rinexversion)`

`gnssrefl.rinpy.saverinextonpz(savefile, observationdata, satlists, prntoidx, obstypes, header, obstimes)`

Save data to numpy's npz format.

#### Parameters

- **savefile** (*str*) – Path to where to save the data.
- **observationdata** (*dict*) – Data as returned from processrinexfile
- **satlists** (*dict*) – Data as returned from processrinexfile
- **prntoidx** (*dict*) – Data as returned from processrinexfile
- **obstypes** (*dict*) – Data as returned from processrinexfile
- **header** (*dict*) – Data as returned from processrinexfile
- **obstimes** (*dict*) – Data as returned from processrinexfile

See also:

[\*processrinexfile\*](#)

`gnssrefl.rinpy.separateobservables(observationdata, obstypes)`

#### Parameters

- **observationdata** (*dict*) – Data dict as returned by processrinexfile, or loadrinexfromnpz.
- **obstypes** (*dict*) – Dict with observation types for each system as returned by processrinexfile, or loadrinexfromnpz.

#### Returns

**separatedobservationdata** – Dict for each system where the data for each observable is separated into its own dict. I.e. to access the P1 data for GPS from a RINEX2 file it is only necessary to write `separatedobservationdata['G']['P1']`.

#### Return type

dict

### gnssrefl.rt\_rinex3\_snr module

`gnssrefl.rt_rinex3_snr.main()`

Creates SNR file from RINEX 3 file that is stored locally in makan folders It may allow crx - I am not sure. Only allows GFZ ultra orbit files

**Parameters**

**rinex3** (*str*) – name of filename

### gnssrefl.smoosh module

`gnssrefl.smoosh.main()`

Decimates and strips out SNR data from a RINEX 2.11 file. Only RINEX, no Hatanaka RINEX or gzipped files allowed. If you would like to add these features, please submit a PR.

#### Examples

**smoosh p0410010.22o 5**

decimates a highrate rinex 2.11 file to 5 seconds

**smoosh p0410010.22o 5 -snr T**

also eliminates all observation types except for SNR

**Parameters**

- **rinex** (*str*) – rinex 2.11 filename
- **dec** (*int*) – decimation value in seconds
- **snr** (*bool*, *optional*) – whether you want only SNR observables helpful when you have too many observables in your file.

### gnssrefl.smoosh\_snr module

`gnssrefl.smoosh_snr.main()`

decimates a SNR file

#### Examples

**smoosh\_snr p041 2015 175 5**

decimates an existing SNR file (year 2015 and day of year 175) to 5 seconds

**Parameters**

- **station** (*str*) – four ch station name
- **year** (*int*) – full year
- **doy** (*int*) – day of year
- **dec** (*int*) – decimation value in seconds
- **snr** (*int*, *optional*) – snr file name, i.e. 99 or 10, default is 66
- **doy\_end** (*int*, *optional*) – allows you to analyze data from doym to doym\_end

## gnssrefl.snow\_functions module

`gnssrefl.snow_functions.snow_azimuthal(station, gps, year, longer, doy1, doy2, bs, plt, end_dt, outputpng, outputfile, minS, maxS, barereq_days, end_doy)`

azimuthal snow depth algorithm tries to determine the bare soil correction in 20 degree azimuth swaths

### Parameters

- **station** (*str*) – 4 ch station name
- **gps** (*numpy array*) – output of daily average RH file (year,doy,RH etc)
- **year** (*int*) – water year
- **longer** (*bool*) – whether you want the plot to include late summer
- **doy1** (*int*) – day of year, beginning of bare soil
- **doy2** (*int*) – day of year, ending of bare soil
- **bs** (*int*) – bare soil year
- **plt** (*bool*) – whether you want the plots displayed to the screen
- **end\_dt** (*datetime*) – I think this is the datetime for the optional end of the plot
- **outputpng** (*str*) – name of the output (plot) png file
- **outputfile** (*str*) – name of the output snowdepth txt file
- **minS** (*float*) – minimum snowdepth for plot (m)
- **maxS** (*float*) – maximum snowdepth for plot (m)
- **barereq\_days** (*int*) – number of days required to trust a bare soil average
- **end\_doy** (*int*) – last day of year you want to compute snow depth for

`gnssrefl.snow_functions.snow_simple(station, gps, year, longer, doy1, doy2, bs, plt, end_dt, outputpng, outputfile, minS, maxS, barereq_days, end_doy)`

simple snow depth algorithm

### Parameters

- **station** (*str*) – 4 ch station name
- **gps** (*numpy array*) – output of daily average RH file (year,doy,RH etc)
- **year** (*int*) – water year
- **longer** (*bool*) – whether you want the plot to include late summer
- **doy1** (*int*) – day of year, beginning of bare soil
- **doy2** (*int*) – day of year, ending of bare soil
- **bs** (*int*) – bare soil year
- **plt** (*bool*) – whether you want the plots displayed to the screen
- **end\_dt** (*datetime*) – I think this is the datetime for the optional end of the plot
- **outputpng** (*str*) – name of the output (plot) png file
- **outputfile** (*str*) – name of the output snowdepth txt file
- **minS** (*float*) – minimum snowdepth for plot (m)
- **maxS** (*float*) – maximum snowdepth for plot (m)

- **barereq\_days** (*int*) – min number of days to believe a bare soil average
- **end\_doy** (*int*) – last day of year you want a snow depth value for

`gnssrefl.snow_functions.snowplot(station, gobst, snowAccum, yerr, left, right, minS, maxS, outputpng, pltit, end_dt)`

creates and displays snow depth plot. Saves to outputpng

#### Parameters

- **station** (*str*) – name of GNSS station
- **gobts** (*datetime object*) – time of measurements in datetime format
- **snowAccum** (*numpy array*) – snow depth (meters)
- **yerr** (*numpy array*) – snow depth error (meters)
- **left** (*datetime obj*) – min x-axis limit
- **right** (*datetime obj*) – max x-axis limit
- **minS** (*float*) – minimum snow depth (m)
- **maxS** (*float*) – maximum snow depth (m)
- **outputpng** (*str*) – name of output png file
- **pltit** (*bool*) – whether plot should be displayed to the screen
- **end\_dt** (*datetime*) – user provided override date for the end of the plot if None, then ignore

`gnssrefl.snow_functions.time_limits(wateryear, longer, end_doy)`

pick up some time values for windowing RH/snow depth data

#### Parameters

- **wateryear** (*int*) – water year
- **longer** (*bool*) – whether you want a longer plot
- **end\_doy** (*int*) – last day of the year in the water year you want snow depth calculated for

#### Returns

- **starting** (*float*) – start time, fractional (year + doy/365.25)
- **ending** (*float*) – end time, fractional (year + doy/365.25)
- **left** (*datetime*) – beginning for the plot in datetime
- **right** (*datetime*) – end for the plot in datetime

`gnssrefl.snow_functions.writeout_azim(station, outputfile, usegps, snowAccum)`

writes plain txt file with snow depth results this is for the azimuth leveling version

#### Parameters

- **station** (*str*) – 4 char station name
- **outputfile** (*str*) – location of output file (plain txt)
- **usegps** (*numpy array*) – LSP results (year, doy, RH etc)
- **snowAccum** (*numpy array*) – snow accumulation results in meters

#### Returns

- **gobst** (*numpy array*) – datetime useful for plotting

- **snowAccum** (*numpy array*) – snow depth that has passed QC (meters)
- **snowAccumError** (*numpy array*) – standard deviation of daily snow depth retrievals (meters)

`gnssrefl.snow_functions.writeout_snowdepth_v0(station, outputfile, usegps, snowAccum, yerr)`

writes plain txt file with snow depth results

#### Parameters

- **station** (*str*) – 4 char station name
- **outputfile** (*str*) – location of output file (plain txt)
- **usegps** (*numpy array*) – LSP results (year, doy, RH etc)
- **snowAccum** (*numpy array*) – snow accumulation results in meters
- **yerr** (*numpy array*) – standard deviation of snow depth in meters

#### Returns

**gobst** – datetime useful for plotting

#### Return type

*numpy array*

### gnssrefl.snowdepth\_cl module

`gnssrefl.snowdepth_cl.main()`

`gnssrefl.snowdepth_cl.parse_arguments()`

`gnssrefl.snowdepth_cl.snowdepth(station: str, year: int, minS: float = None, maxS: float = None, longer: bool = False, plt: bool = True, bare_date1: str = None, bare_date2: str = None, plt_enddate: str = None, simple: bool = False, medfilter: float = None, ReqTracks: int = None, barereq_days: int = 15, fr: int = None, hires_figs: bool = False)`

Calculates snow depth for a given station and water year. Before you run this code you must have run gnssir for each day of interest.

You can then run `daily_avg` to concatenate the results or you can input appropriate values to optional inputs `medfilter` and `ReqTracks`.

Currently set for northern hemisphere constraints. This could easily be fixed for the southern hemisphere by reading the json input file. Default values use the median of September results to set “bare soil value” These can be overridden with `bare_date1` and `bare_date2` (as one would do in Alaska)

Output is currently written to a plain text file and a plot is written to a png file. Both are located in the `$REFL_CODE/Files/station` directory

If `simple` is set to true, the algorithms computes bare soil (and thus snow depth), using all values together. The default defines bare soil values every 10 degrees in azimuth.

## Examples

### snowdepth p101 2022

would use results from a previous run of daily\_avg

### snowdepth p101 2022 -medfilter 0.25 -ReqTracks 50

would run daily\_avg for you using 50 tracks/0.25 meter median filter

### Parameters

- **station** (*str*) – 4 character station name
- **year** (*int*) – water year (i.e. jan-june of that year and oct-dec of the previous year)
- **minS** (*float, optional*) – minimum snow depth for y-axis limit (m), optional
- **maxS** (*float, optional*) – maximum snow depth for y-axis limit (m), optional
- **longer** (*bool, optional*) – whether you want to plot longer time series (useful for Alaskan sites)
- **plt** (*bool, optional*) – whether you want the plot to come to the screen
- **bare\_date1** (*str, optional*) – an override for start bare soil definition
- **bare\_date2** (*str, optional*) – an override for end bare soil definition
- **plt\_enddate** (*str, optional*) – an override for where you want the plot to end earlier than default
- **simple** (*bool, optional*) – whether you want to use simple algoirthm. Default is False which means you use azimuth corrected bare soil values
- **medfilter** (*float, optional*) – to avoid running daily\_avg, you can set median filter in meters; this is used to remove large outliers
- **ReqTracks** (*int, optional*) – to avoid running daily\_avg, you can set required number of tracks to create a daily average RH
- **barereq\_days** (*int, optional*) – how many bare soil days are required to trust the result, default is 15
- **fr** (*int, optional*) – if you want to restrict to a single frequency at the daily-avg stage (1, 20, etc)
- **hires\_figs** (*bool, optional*) – whether you want eps instead of png plots

## gnssrefl.spline\_functions module

`gnssrefl.spline_functions.arc_plots(lspfigs, snrfigs, reflh, pgram, sat, datet, elvlims, elvt, snrdt, azdesc)`

moved these individual plots out of the way

`lspfigs` : bool

`snrfigs` : bool

**reflh**

[numpy array] reflector heights (m)

**pgram**

[numpy array] periodogram ?

sat : numpy array

datet : datetime

**elvlims**

[list of floats] min and max elev angle (deg)

gnssrefl.spline\_functions.**datetime2gps**(dt)

**Parameters**

**dt** (datetime) –

**Returns**

gpstime

**Return type**

float

gnssrefl.spline\_functions.**define\_inputfile**(station, year, doy, snr\_ending)

**Parameters**

- **station** (string) – 4 ch name of station
- **year** (integer) –
- **doy** (integer) – day of year
- **snr\_ending** (integer) – file ending, e.g. 66, 99

**Returns**

- **snrfile** (string) – name of snrfile
- **snrdir** (string) – name of output directory
- **yyyy** (string) – four character year
- **cdoy** (string) – three character day of year

gnssrefl.spline\_functions.**freq\_out**(x, ofac, hifac)

inputs: x ofac: oversampling factor hifac outputs: two sets of frequencies arrays

gnssrefl.spline\_functions.**get\_ofac\_hifac**(elevAngles, cf, maxH, desiredPrec)

computes two factors - ofac and hifac - that are inputs to the Lomb-Scargle Periodogram code. We follow the terminology and discussion from Press et al. (1992) in their LSP algorithm description.

**Parameters**

- **elevAngles** (numpy array) – satellite elevation angles in degrees
- **cf** (float) – L-band wavelength/2 in meters
- **maxH** (float) – maximum LSP grid frequency in meters
- **desiredPrec** (float) – the LSP frequency grid spacing in meters

**Returns**

- **ofac** (float) – oversampling factor
- **hifac** (float) – high-frequency factor

gnssrefl.spline\_functions.**glonasswlen**(prn, signal)

Given PRN, returns glonass wavelength

**Parameters**



- **prn** (*integer*) – satellite number
- **signal** (*string*) – L1 or L2 for glonass

**Returns**

**wavelength** – wavelength for the given signal

**Return type**

float

`gnssrefl.spline_functions.gps2datenum(gt)`

needs documentation

**Parameters**

**gt** (*float*) – gps time

**Returns**

dn

**Return type**

datetime?

`gnssrefl.spline_functions.gps2datetime(gt)`

needs documentation

`gnssrefl.spline_functions.invsnr_header(xdir, outfile_type, station, outfile_name)`

Makes header for output of invsnr analysis

**Parameters**

- **xdir** (*str*) – directory for the output file
- **outfile\_type** (*str*) – csv or txt
- **station** (*str*) – 4 character name
- **outfile\_name** (*str*) – name of output - if empty string, it uses default

**Returns**

- **fileID** (*file*) – used for writing to file
- **usetxt** (*bool*) – boolean for the code calling this function to use if you write out special files, they go in the working directory

`gnssrefl.spline_functions.kristine_dictionary(allid, sat, xsignal)`

22feb09 added beidou

`gnssrefl.spline_functions.l2c_15_list(year, doy)`

for given year and day of year, returns a satellite list of L2C and L5 transmitting satellites

to update this numpy array, the data are stored in a simple triple of PRN number, launch year, and launch date.  
author: kristine larson date: march 27, 2021 june 24, 2021: updated for SVN78

this should point to gps.py

`gnssrefl.spline_functions.loadsnrfile(snrfile, thedir)`

loads the snr file , but does not pick out the signal. using two functions will make it easier to use more than one frequency

do time modification here now. column 4 is time since GPS began, in seconds

**Parameters**

- **snrfile** (*str*) – name of the SNR file

- **thedir** (*str*) – location of the SNR file

**Returns**

**snrdata** – floats. Time (python col 3) is converted to fake gps time

**Return type**

numpy array

`gnssrefl.spline_functions.make_wavelength_column(nr, snrdata, signal)`

NEEDS DOCUMENTATION

**Parameters**

- **nr** (*integer*) – number of rows in snrdata
- **snrdata** (*numpy array*) – snrfile array
- **signal** (*string*) – frequency ‘L1’, ‘L2’, etc

**Returns**

**onecolumn** – snr data for the requested signal

**Return type**

one-d numpy array

`gnssrefl.spline_functions.plot_tracks(rh_arr, rh_dn)`

send the array of LSP results (rh\_arr) with time variable for plotting (rh\_dn) kl feb09 adding beidou

**Parameters**

- **rh\_arr** (*numpy array*) – data used by inverse code. Need to add desc
- **rh\_dn** (*numpy array*) – data used by inverse code. Need to add desc

`gnssrefl.spline_functions.readklsnrtxt(snrfile, thedir, signal)`

parses the contents of a snrfile. The file itself is read in a separate function now; if SNR data are zero for a given signal, the row is eliminated

**Parameters**

- **snrfile** (*str*) – variable with the file contents
- **thedir** (*str*) – directory where it is located
- **signal** (*str*) – ‘L1’, ‘L2’ etc.

**Returns**

**snrdata** – 0 : satellite, usual (100 added for glonass, 200 added for galileo) 1 : elev angle, deg 2 : azimuth angle, deg 3 : time in seconds since GPS began 4 : SNR data in db-Hz 5 : new column with wavelength in it, in meters.

**Return type**

numpy array of floats . Columns defined as:

`gnssrefl.spline_functions.residuals_cubspl_js(inparam, knots, satconsts, signal, snrdt_arr, final_list, Nfreq)`

function needed for snr-fitting inverse analysis js must stand for joakim strandberg ???

this has to be modified for multi-frequency fspecdict and Nfreq 22feb09 added beidou

**Parameters**

- **inparam** –
- **knots** –

- **satconsts** –
- **signal** –
- **snrdt\_arr** –
- **final\_list** –
- **Nfreq** –

`gnssrefl.spline_functions.residuals_cubspl_spectral(kval, knots, rh_arr)`

function needed for inverse analysis

#### Parameters

- **kval** –
- **knots** (*numpy array*) –
- **rh\_arr** (*numpy array*) – reflector heights in meters

`gnssrefl.spline_functions.satfreq2waveL(satc, xsignal, fsatnos)`

given satellite constellation ('G', 'E' ...) xsignal ('L1', 'L2' ...) satnos (satellite numbers) 2022feb09 added Beidou.

`gnssrefl.spline_functions.save_lsp_results(datet, maxind, reflh_sub, sat, elvt, azit, pgram_sub, snrdt, pktn, isignal)`

just cleaning up - move the temp\_arr definition to a function each column is defined below.

#### Parameters

- **datet** (*float*) – seconds in GPSish time
- **reflh\_sub** (*numpy of floats?*) – windowed rh estimates
- **sat** (*int*) – satellite number
- **elvt** (*numpy array of floats*) – elevation angles(deg)
- **azit** (*numpy array of floats*) – azimuth angles (deg)
- **snrdt** (*numpy array of floats*) – detrended SNR data (DC component removed)
- **pktn** (*float*) – peak 2 noise via Dave Purnell's definition
- **isignal** (*int*) – frequency, 1,2, or 5

#### Returns

**tmp\_arr**

#### Return type

*numpy array* (12 columns)

`gnssrefl.spline_functions.set_refraction_model(station, dmjd, lsp, imodel)`

imodel is 1 for simple refraction model eventually will add other refraction models

#### Parameters

- **station** (*str*) – 4 ch station name
- **dmjd** (*float*) – modified julian date
- **lsp** (*dictionary*) – station information including latitude and longitude
- **imodel** (*integer*) – set to 1 (time varying off) or 0 (time varying on)

#### Returns

- **p** (*float*) – pressure (units?)
- **T** (*float*) – temperature in deg C
- **irefr** (*int*) – number value written to output files to keep track of refraction model

`gnssrefl.spline_functions.signal2list(signal)`

turns signal input (e.g. L1+L2) to a list 22feb09 tried to add more frequencies ...

**Returns**

**signal\_list**

**Return type**

str

`gnssrefl.spline_functions.simpleLSP(rhlims, lcar, precision, elvt, sinelvt, snrdt, sat, xsignal, screenstats, fout, pktnlim)`

**Parameters**

- **input** –
- **rhmax** (*rhlims from dave's code (rhmin and)*) –
- **lcar** (*is gnss wavelength in m*) –
- **periodogram** (*precision of the*) –
- **meters** (*in*) –
- **degrees** (*elvt - elevation angles in*) –
- **sinelvt** –
- **angle** (*sine elevation*) –
- **data** (*snrdt - detrended snr*) –

`gnssrefl.spline_functions.smarterWay(a)`

just want to know how many true values there are in the a dictionary and then write them to a list, as in ['G1','G2']  
sure to be a better way - but this works for now

`gnssrefl.spline_functions.snr2arcs(station, snrdata, azilims, elvlims, rhlims, precision, year, doy, signal='L1', normalize=False, snrfigs=False, lspfigs=False, polydeg=2, gaptlim=300, pktnlim=4, savefile=False, screenstats=False, l2c_only=False, satconsts=['G', 'R', 'E'], **kwargs)`

reads an array of snr data (output from readklsnrtxt) and organises into: reflector height estimates, stats and detrended snr data for inverse analysis

**Parameters**

- **station** (*str*) – 4 ch station name
- **snrdata** (*numpy array*) – contents of SNR datafile
- **azilims** (*list of floats*) – azimuth angle limits (e.g., [90, 270])
- **elvlims** (*list of floats*) – elevation angle limits (e.g., [5, 30])
- **rhlims** (*list of floats*) – upper and lower reflector height limits (in metres) for quality control
- **signal** (*str*) – default 'L1' (C/A), can also use L2... if want to use L5 or whatever else you need to make some edits
- **normalize** (*bool*) – if you want to normalize the arcs so that they have the same amplitude

- **snrfigs** (*bool*) – if you want to produce some figures of SNR arcs
- **lspfigs** (*bool*) – if you want to produce some figures of Lomb-Scargle Periodograms
- **polydeg** (*float*) – degree of polynomial for DC
- **gaptlim** (*float*) – if there is a gap in time bigger than [gaptlim] seconds in a particular arc then it will be ignored
- **pktnlim** (*float*) – peak to noise ratio qc condition = the peak of the LSP / mean of LSP within the range [rhlms]
- **savefile** (*bool*) – if you want to save the output to a pickle file then use this parameter as the name (string)
- **kwargs** (*see below*) –
- **tempres** (*int*) – if want to use different temporal resolution to input data (in seconds)
- **satconsts** (*default use all given, otherwise specify from ['G', 'R', 'E'] (gps / glonass / galileo)*) –

#### Returns

- **rh\_arr** (*numpy array*) – reflector height estimates and stats
- **snrdt\_arr** (*numpy array*) – detrended SNR data for inverse analysis

`gnssrefl.spline_functions.snr2spline(station, year, doy, azilims, elvlms, rhlms, precision, kdt, snrfit=True, signal='L1', savefile=False, doplot=True, rough_in=0.1, **kwargs)`

function analyzes a SNR file and outputs a fitted spline

note that the file must be 24 hours long or it will not work

#### Parameters

- **station** (*str*) – 4 ch station name
- **year** (*int*) – full year
- **doy** (*int*) – day of year
- **azilims** (*list of floats*) – azimuth angle limits (e.g., [90, 270])
- **elvlms** (*list of floats*) – elevation angle limits (e.g., [5, 30])
- **rhlms** (*list of floats*) – upper and lower reflector height limits (in metres) for quality control e.g., [5, 10] is 5 and 10 m
- **precision** (*float*) – precision of the periodogram (m)
- **kdt** (*float*) – spline knot spacing in seconds
- **day** (*knots are spaced evenly except for at the start and end of the*) –
- **spline** (*The idea is that you would ignore the first and last knots and then you could have a continuous*) –
- **hours** (*if kdt = 2 \* 60 \* 60 (2)*) –
- **0h** (*then knots at*) –
- **1h** –
- **3h** –
- **21h** (*...*) –

- **23h** –
- **24h** –
- **spline** –
- **days** (*with knots every 2 hours over multiple*) –
- **snrfit** (*True or False if you want to do inverse modelling of the SNR data*) –
- **signal** ('L1', 'L2', *currently under development*) –
- **savefile** (*set True if you want to save the output to a file*) –
- **doplot** (*set True if you want to produce a plot with the output from the analysis*) –
- **rough\_in** (*'roughness' parameter in the inverse modelling of SNR data (see Strandberg et al., 2016)*) –
- **kwargs** (*see below*) –
- **tempres** (*if want to use different temporal resolution to input data (in seconds)*) –
- **satconsts** (*default use all given, otherwise specify from ['G', 'R', 'E'] (gps / glonass / galileo)*) –

#### Returns

- **invout** (*dictionary*) – outputs from inverse analysis
- *This documentation was provided by the original author, David Purnell*

### gnssrefl.subdaily module

`gnssrefl.subdaily.apply_new_constraints(tv, azim1, azim2, ampl, peak2noise, d1, d2, h1, h2)`

cleaning up the main code. this sorts data and applies various “commandline” constraints tv is the full set of results from gnssrefl

#### Parameters

- **tv** (*numpy array*) – lsp results
- **azim1** (*float*) – min azimuth (deg)
- **azim2** (*float*) – max azimuth (deg)
- **ampl** (*float*) – required amplitude for periodogram
- **peak2noise** (*float*) – require peak2noise criterion
- **d1** (*int*) – min day of year
- **d2** (*int*) – max day of year
- **h1** (*float*) – min reflector height (m)
- **h2** (*float*) – max reflector height (m)

#### Returns

- **tv** (*numpy array*) – edited from input
- **t** (*numpy of floats*) – crude time for obs, in fractional days

- **rh** (*numpy of floats*) – reflector heights (m)
- **firstdoy** (*int*) – first day of year
- **lastdoy** (*int*) – last day of year

`gnssrefl.subdaily.flipit(tvd, col)`

take RH values from the first and last day and attaches them as fake data to make the spline fit stable. Also fill the temporal gaps with fake data

#### Parameters

- **tvd** (*numpy array of floats*) – output of LSP runs
- **col** (*integer*) – column number (in normal speak) of the RH results

#### Returns

- **tnew** (*numpy array of floats*) – time in days of year
- **ynew** (*numpy array*) – RH in meters

`gnssrefl.subdaily.fract_to_obstimes(spl_x)`

this does not seem to be used

#### Parameters

- **spl\_x** (*numpy array*) – fractional time
- **obstimes** (*numpy array*) – datetime format

`gnssrefl.subdaily.mirror_plot(tnew, ynew, spl_x, spl_y, txt_dir, station, beginT, endT)`

Makes a plot of the spline fit to the mirrored RH data Plot is saved to txt\_dir as station\_rhdot1.png

#### Parameters

- **tnew** (*numpy of floats*) – time in days of year, including the faked data, used for splines
- **ynew** (*numpy of floats*) – RH in meters
- **spl\_t** (*numpy of floats*) – time in days of year
- **spl\_y** (*numpy of floats*) – smooth RH, meters
- **station** (*str*) – name of station for title
- **beginT** (*float*) – first time (day of year) real RH measurement
- **endT** (*float*) – last time (day of year) for first real RH measurement
- **extension** (*str*) – name of testing strategy (used in gnssir)

`gnssrefl.subdaily.my_percentile(rh, p1, p2)`

numpy percentile was crashing docker build this is a quick work around

#### Parameters

- **rh** (*numpy array*) – reflector heights, but could be anything really
- **p1** (*float*) – low percentage (from 0-1)
- **p2** (*float*) – high percentage (from 0-1)

#### Returns

- **low** (*float*) – low value (using input percentile)
- **highv** (*float*) – high value (using input percentile)

`gnssrefl.subdaily.numsats_plot(station, tval, nval, Gval, Rval, Eval, Cval, txt_dir, fs, hires_figs)`  
makes the plot that summarizes the number of satellites in each constellation per epoch

**Parameters**

- **station** (*str*) – name of the station
- **tval** (*numpy array*) – datetime objects?
- **nval** (*numpy array*) – number of total satellites at a given epoch
- **Gval** (*numpy array*) – number of galileo satellites at an epoch
- **Rval** (*numpy array*) – number of glonass satellites at an epoch
- **Eval** (*numpy array*) – number of galileo satellites at an epoch
- **Cval** (*numpy array*) – number of beidou satellites at an epoch
- **txt\_dir** (*str*) – where results are stored
- **fs** (*int*) – fontsize for the plots
- **hires\_figs** (*bool*) – try to plot high resolution

`gnssrefl.subdaily.output_names(txt_dir, txtfile, csvfile, jsonfile)`  
figures out what the names of the outputs are going to be

**Parameters**

- **txt\_dir** (*str*) – the directory where the results should be written out
- **txtfile** (*str*) – name of the output file
- **csvfile** (*bool*) – cl input whether the output file should be csv format
- **jsonfile** (*bool*) – cl input for whether the output file should be in the json format

**Returns**

- **writetxt** (*bool*) – whether output should be plain txt
- **writecsv** (*bool*) – whether output should be csv format
- **writejson** (*bool*) – whether output should be json format
- **outfile** (*str*) – output filename

`gnssrefl.subdaily.print_badpoints(t, outliersize, txt_dir, real_residuals)`  
prints outliers to a file.

**Parameters**

- **t** (*numpy array*) – lomb scargle result array of “bad points”. Format given below
- **outliersize** (*float*) – outlier criterion, in meters

**Return type**

writes to a file called outliers.txt in the Files/station area

`gnssrefl.subdaily.quickTr(year, doy, frachours)`

takes timing from lomb scargle code (year, doy) and UTC hour (fractional) and returns a date string

**Parameters**

- **year** (*int*) – full year
- **doy** (*int*) – day of year



- **frachours** (*float*) – real-valued UTC hour

#### Returns

**datestring** – date ala YYYY-MM-DD HH-MM-SS

#### Return type

str

`gnssrefl.subdaily.readin_and_plot(station, year, d1, d2, plt2screen, extension, sigma, writecsv, azim1, azim2, ampl, peak2noise, txtfile, h1, h2, kplt, txt_dir, default_usage, hires_figs)`

Reads in RH results and makes various plots to help users assess the quality of the solution

This is basically “section 1” of the code

#### Parameters

- **station** (*str*) – 4 character station name
- **year** (*int*) – full year
- **d1** (*int*) – first day of year evaluated
- **d2** (*int*) – last day of year evaluated
- **plt2screen** (*bool*) – if True plots are displayed to the screen
- **extension** (*str*) – allow user to specify an extension for results (i.e. gnssir was run using extension string)
- **sigma** (*float*) – how many standard deviations away from mean you allow.
- **writecsv** (*bool*) – whether output is written in csv format.
- **azim1** (*float*) – minimum azimuth value (degrees)
- **azim2** (*float*) – maximum azimuth value (degrees)
- **ampl** (*float*) – minimum LSP amplitude allowed
- **peak2noise** (*float*) – minim peak2noise value to set solution good
- **txtfile** (*str*) – name of plain text output file
- **h1** (*float*) – minimum reflector height (m)
- **h2** (*float*) – maximum reflector height (m)
- **kplt** (*bool*) – special plot made
- **txt\_dir** (*str*) – directory where the results will be written
- **default\_usage** (*bool*) – flat as to whether you are using this code for subdaily or for rh\_plot. this changes the plots a bit.
- **hires\_figs** (*bool*) – whether to switch from png to eps

#### Returns

- **tv** (*numpy array*) – LSP results (augmented)
- **otimes** (*datetime object*) – times of observations
- **fname** (*str*) – initial result file - collated
- **fname\_new** (*str*) – result file with outliers removed

`gnssrefl.subdaily.rh_plots(otimes, tv, station, txt_dir, year, d1, d2, percent99)`

overview plots for rh\_plot

#### Parameters

- **otimes** (*numpy array of datetime objects*) – observations times
- **tv** (*numpy array*) – gnssrefl results written into this variable using loadtxt
- **station** (*str*) – station name, only used for the title
- **txt\_dir** (*str*) – where the plots will be written to
- **year** (*int*) – what year is being analyzed
- **d1** (*int*) – minimum day of year
- **d2** (*int*) – maximum day of year
- **percent99** (*bool*) – whether you want only the 1-99 percentile plotted

`gnssrefl.subdaily.rhdot_correction2(station, fname, fname_new, pltit, outlierV, outlierV2, **kwargs)`

Improved code to compute rhdot correction and bias correction for subdaily

#### Parameters

- **station** (*str*) – 4 char station name
- **fname** (*str*) – input filename for results
- **fname\_new** (*str*) – output filename for results
- **pltit** (*bool*) – whether you want plots to the screen
- **outlierV** (*float*) – outlier criterion, in meters used in first go thru if None, then use 3 sigma (which is the default)
- **outlierV2** (*float*) – outlier criterion, in meters used in second go thru if None, then use 3 sigma (which is the default)
- **delta\_out** (*float, optional*) – seconds for smooth output
- **txt\_dir** (*str*) – if wanting to set your own output directory
- **apply\_if\_corr** (*bool, optional*) – whether you want to apply the IF correction default is true
- **apply\_rhdot** (*bool, optional*) – whether you want to apply the rhdot correction default is true

`gnssrefl.subdaily.rhdot_plots(th, correction, rhdot_at_th, tvel, yvel, fs, station, txt_dir, hires_figs)`

make rhdot correction plots

#### Parameters

- **th** (*numpy array*) – time of obs, day of year
- **correction** (*numpy array*) – rhcorrections in meters
- **rhdot\_at\_th** (*numpy array of floats*) – spline fit for rhdot in meters
- **tvel** (*numpy array of floats*) – time for surface velocity in days of year
- **yvel** (*numpy array of floats*) – surface velocity in m/hr
- **fs** (*integer*) – fontsize
- **station** (*str*) – station name

- **txtmdir** (*str*) – file directory for output
- **hires\_figs** (*bool*) – whether you want eps instead of png

`gnssrefl.subdaily.spline_in_out(x, y, knots_per_day)`

#### Parameters

- **x** (*numpy of floats*) – time of observations in fractional days
- **y** (*numpy of floats*) – reflector heights in meters
- **knots\_per\_day** (*int*) – number of knots per day

#### Returns

- **xx** (*numpy of floats*) – regularly spaced observations
- **spline(xx)** (*numpy of floats*) – spline value at those times

`gnssrefl.subdaily.stack_two_more(otimes, tv, ii, jj, stats, station, txtmdir, sigma, kplt, hires_figs)`

makes a plot of the reflector heights before and after minimal editing

#### Parameters

- **otimes** (*numpy array of datetime objects*) – observation times
- **tv** (*numpy array*) – variable with the gnssrefl LSP results
- **ii** (*numpy array*) – indices of good data
- **jj** (*numpy array*) – indices of bad data
- **station** (*str*) – station name
- **txtmdir** (*str*) – directory where plots will be written
- **sigma** (*float*) – what kind of standard deviation is used for outliers (3sigma, 2.5 sigma etc)
- **kplt** (*bool*) – make extra plot for kristine

`gnssrefl.subdaily.two_stacked_plots(otimes, tv, station, txtmdir, year, d1, d2, hires_figs)`

This actually makes three stacked plots - not two, LOL It gives an overview for quality control

#### Parameters

- **otimes** (*numpy array of datetime objects*) – observations times
- **tv** (*numpy array*) – gnssrefl results written into this variable using loadtxt
- **station** (*str*) – station name, only used for the title
- **txtmdir** (*str*) – where the plots will be written to
- **year** (*int*) – what year is being analyzed
- **d1** (*int*) – minimum day of year
- **d2** (*int*) – maximum day of year
- **hires\_figs** (*bool*) – true for eps instead of png

`gnssrefl.subdaily.write_out_header(fout, station, extraline, **kwargs)`

writes out header for results file ...

#### Parameters

- **fout** (*fileID*) –

- **station** (*str*) – 4 character station name
- **extraline** (*bool*) – not sure why this is here

`gnssrefl.subdaily.write_subdaily(outfile, station, ntv, writecsv, extraline, **kwargs)`

writes out the subdaily results. currently only works for plain txt

#### Parameters

- **input** (*str*) – output filename
- **station** (*str*) – 4 character station name, lowercase
- **ntv** (*numpy multi-dimensional*) – the variable with the LSP results read via `np.loadtxt`
- **writecsv** (*bool*) – whether the file output is csv
- **extraline** (*bool*) – whether the header has an extra line

`gnssrefl.subdaily.writejsonfile(ntv, station, outfile)`

subdaily RH values written out in json format

#### Parameters

- **ntv** (*numpy of floats*) – LSP results
- **station** (*str*) – 4 ch station name
- **outfile** (*str*) – filename for output

`gnssrefl.subdaily.writeout_spline_outliers(tvd_bad, txt_dir, residual, filename)`

Write splinefit outliers to a text file.

#### Parameters

- **tvd\_bad** (*numpy array*) – output of the lomb scargle calculations
- **txt\_dir** (*str*) – directory for the output, i.e. `$REFL_CODE/FiLes/station`
- **residual** (*numpy array*) – outlier in units of meters (!)
- **filename** (*str*) – name of file being written

### gnssrefl.subdaily\_cl module

`gnssrefl.subdaily_cl.main()`

`gnssrefl.subdaily_cl.parse_arguments()`

`gnssrefl.subdaily_cl.subdaily(station: str, year: int, txtfile_part1: str = "", txtfile_part2: str = None, csvfile: bool = False, plt: bool = True, spline_outlier1: float = None, spline_outlier2: float = None, knots: int = 8, sigma: float = 2.5, extension: str = "", rhdot: bool = True, doy1: int = 1, doy2: int = 366, testing: bool = True, ampl: float = 0, h1: float = 0.4, h2: float = 300.0, azim1: int = 0, azim2: int = 360, peak2noise: float = 0, kplt: bool = False, sub_dir: str = None, delta_out: int = 1800, if_corr: bool = True, knots_test: int = 0, hires_figs: bool = False, apply_rhdot: bool = True)`

Subdaily combines multiple day gnssir solutions and applies relevant corrections. It only works for one year at a time; you can restrict time periods within a year with `-doy1` and `-doy2`

WARNING: this code is meant to be used at sites with tidal signals. If you have a site without it, you should probably use `daily_avg` instead. If you insist on using this code on such sites (rivers and lakes), you should think

about how this code is implemented - it is using splines with 8 knots as the default (i.e. knot every three hours). This is very unlikely to be acceptable for a lake or non-tidal river. You should change the knot setting.

WARNING: this code calculates and applies various corrections. New Reflector Height values are added to the output files as new columns. If you run the code but continue to assume the “good answers” are in column 2, you are essentially not using the code at all.

## Examples

### **subdaily at01 2023 -plt F**

for station at01, all solutions in 2023 but no plots to the screen

### **subdaily at01 2023 -doy1 15 -doy2 45**

for all solutions in 2023 between days of year 15 through 45

### **subdaily at01 2023 -h2 14 -if\_corr F**

for all solutions in 2023 but with max RH set to 14 meters and interfrequency correction not applied

The code has two sections.

I. Summarize the retrievals (how many retrievals per constellation), identify and remove gross outliers. provide plots to allow a user to evaluate Quality Control parameters. The solutions can further be edited from the command line (i.e. restrict the RH using -h1 and -h2, in meters, or azimuths using -azim1 and -azim2)

II. This section has the following goals:

- removes more outliers based on a spline fit to the RH retrievals
- calculates and applies RHdot
- removes an interfrequency (IF) bias. All solutions are then relative to GPS L1.

txtfile\_part1 is optional input if you want to skip part 1 and use your own file (but in the same format).

txtfile\_part2 is optional input to the second part of the code.

### Parameters

- **station** (*str*) – 4 character id of the station.
- **year** (*int*) – full year
- **txtfile\_part1** (*str*, *optional*) – input File name.
- **txtfile\_part2** (*str*, *optional*) – Input filename for rhdot/spline fitting
- **csvfile** (*boolean*, *optional*) – Set to True if you prefer csv to plain txt. default is False.
- **plt** (*bool*, *optional*) – To print plots to screen or not. default is TRUE.
- **spline\_outlier1** (*float*, *optional*) – Outlier criterion used in first splinefit, before RHdot (m)
- **spline\_outlier2** (*float*, *optional*) – Outlier criterion used in second splinefit, after IF & RHdot (meters)
- **knots** (*integer*, *optional*) – Knots per day, spline fit only. default is 8.
- **sigma** (*float*, *optional*) – Simple sigma outlier criterion (e.g. 1 for 1sigma, 3 for 3sigma) default is 2.5
- **extension** (*str*, *optional*) – Solution subdirectory. default is empty string.

- **rhdot** (*bool, optional*) – Set to True to turn on spline fitting for RHdot correction. default is True.
- **doy1** (*int, optional*) – Initial day of year, default is 1.
- **doy2** (*int, optional*) – End day of year. Default is 366.
- **testing** (*bool, optional*) – Set to False for older code. default is now True.
- **ampl** (*float, optional*) – New amplitude constraint. Default is 0.
- **azim1** (*int, optional*) – minimum azimuth. Default is 0.
- **azim2** (*int, optional*) – Max azimuth. Default is 360.
- **h1** (*float, optional*) – lowest allowed reflector height in meters. Default is 0.4
- **h2** (*float, optional*) – highest allowed reflector height in meters. Default is 300
- **peak2noise** (*float, optional*) – New peak to noise constraint. Default is 0.
- **kplt** (*bool, optional*) – plot for kristine
- **subdir** (*str, optional*) – name for output subdirectory in REFL\_CODE/Files
- **delta\_out** (*int, optional*) – how frequently - in seconds - you want smooth spline model output written default is 1800 seconds
- **if\_corr** (*bool, option*) – whether you want the inter-frequency removed default is true
- **hires\_figs** (*bool, optional*) – whether high resolution figures are made
- **apply\_rhdot** (*bool, optional*) – whether you want the RH dot correction applied for a lake or river you would not want it to be.

## gnssrefl.utils module

```
class gnssrefl.utils.FileManagement(station, file_type: FileTypes, year: int = None, doy: int = None,
                                     file_not_found_ok: bool = False)
```

Bases: object

FileManagement is designed to easily read the files that this package relies on. Required parameters include station and file\_type from FileTypes class. Optional parameters are year, doy, and file\_not\_found\_ok.

**get\_file\_path()**

Get the path of a specific file from the FileTypes class. Returns file paths requested as a string

**read\_file**(*transpose=False, \*\*kwargs*)

Reads the requested file and returns results of file as an array. Can use transpose parameter to transpose the results.

**xdir** = PosixPath('/gnssrefl/refl\_code')

```
class gnssrefl.utils.FileTypes(value, names=None, *, module=None, qualname=None, type=None,
                                start=1, boundary=None)
```

Bases: str, Enum

Files to either read from or save to.

**apriori\_rh\_file** = 'apriori\_rh\_file'

**daily\_avg\_phase\_results** = 'daily\_avg\_phase\_results'

```

directory = 'directory'

make_json = 'make_json'

phase_file = 'phase_file'

volumetric_water_content = 'volumetric_water_content'

```

`gnssrefl.utils.read_files_in_dir(directory, transpose=False)`

Read all files in a given directory. Directory given must be an absolute path. Returns an n-d array of results. Can use optional parameter transpose to transpose the results.

`gnssrefl.utils.str2bool(args, expected_bools)`

`gnssrefl.utils.validate_input_datatypes(obj, **kwargs)`

## gnssrefl.veg\_multiyr module

kristine larson combine multiple years of teqc multipath metrics, write a file, and make a plot

`gnssrefl.veg_multiyr.in_winter(d)`

(td testing autodoc api generation)

pretty silly winter screen tool

### Parameters

**d** (*int*) – day of year

### Returns

True if doy is in winter, False if not considered “winter”.

### Return type

bool

`gnssrefl.veg_multiyr.main()`

command line interface for download\_rinex

`gnssrefl.veg_multiyr.newvegplot(vegout, station)`

send the file name and try to make a plot segregating for changes in teqc metric and receiver type

`gnssrefl.veg_multiyr.vegoutfile(station)`

make sure directories exist for prelim veg output file returns name of the otuput file

## gnssrefl.vwc module

`gnssrefl.vwc.main()`

`gnssrefl.vwc.parse_arguments()`

`gnssrefl.vwc.vwc(station: str, year: int, year_end: int = None, fr: int = 20, plt: bool = True, screenstats: bool = False, min_req_pts_track: int = 50, polyorder: int = -99, minvalperday: int = 10, snow_filter: bool = False, circles: bool = False, subdir: str = None, tmin: str = None, tmax: str = None, warning_value: float = 5.5, auto_removal: bool = False)`

Computes VWC from GNSS-IR phase estimates. It concatenates previously computed phase results, makes plots for the four geographic quadrants, computes daily average phase files before converting to volumetric water content (VWC).

## Examples

### **vwc p038 2017**

one year for station p038

### **vwc p038 2015 -year\_end 2017**

three years for station p038

### **vwc p038 2015 -year\_end 2017 -warning\_value 6**

warns you about tracks greater than 6 degrees rms

### **vwc p038 2015 -year\_end 2017 -warning\_value 6 -auto\_removal**

makes new list of tracks based on your new warning value

## Parameters

- **station** (*str*) – 4 character ID of the station
- **year** (*int*) – full Year
- **year\_end** (*int*, *optional*) – last year for analysis
- **fr** (*integer*, *optional*) – GNSS frequency. Currently only supports l2c. Default is 20 (l2c)
- **plt** (*bool*, *optional*) – Whether to produce plots to the screen. Default is True
- **min\_req\_pts\_track** (*int*, *optional*) – how many points needed to keep a satellite track default is 50
- **polyorder** (*int*) – polynomial order used for leveling. Usually the code picks it but this allows to users to override. Default is -99 which means let the code decide
- **minvalperday** (*integer*) – how many phase measurements are needed for each daily measurement default is 10
- **snow\_filter** (*boolean*) – whether you want to attempt to remove points contaminated by snow default is False
- **circles** (*boolean*) – whether you want circles in the final plot (lines are default)
- **subdir** (*str*) – subdirectory in \$REFL\_CODE/Files for plots and text file outputs
- **tmin** (*str*) – minimum soil texture value, e.g. 0.05
- **tmax** (*str*) – maximum soil texture value, e.g. 0.45
- **warning\_value** (*float*) – screen warning about bad tracks (phase rms, in degrees). default is 5.5
- **auto\_removal** (*boolean*, *optional*) – whether to automatically remove tracks that hit your bad track threshold default value is false

## Returns

- *Daily phase results in a file at \$REFL\_CODE/<year>/phase/<station>\_phase.txt* – with columns: Year DOY Ph Phsig NormA MM DD
- *VWC results in a file at \$\$REFL\_CODE/<year>/phase/<station>\_vwc.txt* – with columns: FracYr Year DOY VWC Month Day



## gnssrefl.vwc\_cl module

`gnssrefl.vwc_cl.main()`

`gnssrefl.vwc_cl.parse_arguments()`

`gnssrefl.vwc_cl.vwc(station: str, year: int, year_end: int = None, fr: int = 20, plt: bool = True, screenstats: bool = False, min_req_pts_track: int = 50, polyorder: int = -99, minvalperday: int = 10, snow_filter: bool = False, circles: bool = False, subdir: str = None, tmin: str = None, tmax: str = None, warning_value: float = 5.5, auto_removal: bool = False, hires_figs: bool = False)`

The goal of this code is to compute volumetric water content (VWC) from GNSS-IR phase estimates. It concatenates previously computed phase results, makes plots for the four geographic quadrants, computes daily average phase files before converting to volumetric water content (VWC). It uses the simple vegetation model from Clara Chew's dissertation. For the more advanced vegetation model, we will need a volunteer to convert it from Matlab. It is not a difficult port - but it will require care be taken that it is checked carefully.

## Examples

### **vwc p038 2017**

one year for station p038

### **vwc p038 2015 -year\_end 2017**

three years of analysis for station p038

### **vwc p038 2015 -year\_end 2017 -warning\_value 6**

warns you about tracks with phase RMS greater than 6 degrees rms

### **vwc p038 2015 -year\_end 2017 -warning\_value 6 -auto\_removal T**

makes new list of tracks based on your new warning value

## Parameters

- **station** (*str*) – 4 character ID of the station
- **year** (*int*) – full Year
- **year\_end** (*int*, *optional*) – last year for analysis
- **fr** (*int*, *optional*) – GNSS frequency. Currently only supports l2c. Default is 20 (l2c)
- **plt** (*bool*, *optional*) – Whether to produce plots to the screen. Default is True
- **min\_req\_pts\_track** (*int*, *optional*) – how many points needed to keep a satellite track default is 50
- **polyorder** (*int*) – polynomial order used for leveling. Usually the code picks it but this allows to users to override. Default is -99 which means let the code decide
- **minvalperday** (*integer*) – how many phase measurements are needed for each daily measurement default is 10
- **snow\_filter** (*bool*) – whether you want to attempt to remove points contaminated by snow default is False
- **circles** (*bool*) – whether you want circles in the final plot (lines are default)
- **subdir** (*str*) – subdirectory in \$REFL\_CODE/Files for plots and text file outputs
- **tmin** (*str*) – minimum soil texture value, e.g. 0.05

- **tmax** (*str*) – maximum soil texture value, e.g. 0.45
- **warning\_value** (*float*) – screen warning about bad tracks (phase rms, in degrees). default is 5.5
- **auto\_removal** (*boolean, optional*) – whether to automatically remove tracks that hit your bad track threshold default value is false
- **hires\_figs** (*boolean, optional*) – whether to make eps instead of png files default value is false

#### Returns

- *Daily phase results in a file at \$REFL\_CODE/<year>/phase/<station>\_phase.txt* – with columns: Year DOY Ph Phsig NormA MM DD
- *VWC results in a file at \$\$REFL\_CODE/<year>/phase/<station>\_vwc.txt* – with columns: FracYr Year DOY VWC Month Day

### gnssrefl.vwc\_input module

`gnssrefl.vwc_input.main()`

`gnssrefl.vwc_input.parse_arguments()`

`gnssrefl.vwc_input.vwc_input(station: str, year: int, fr: int = 20, min_tracks: int = 100)`

Starts the analysis for volumetric water content. Picks up reflector height (RH) results for a given station and year-year end range and computes the RH mean values and writes them to a file. These will be used to compute a consistent set of phase estimates.

#### Examples

##### **vwc\_input p038 2018**

standard usage, station and year inputs

##### **vwc\_input p038 2018 -min\_tracks 50**

allow fewer values to accept a satellite track default is 100

#### Parameters

- **station** (*str*) – 4 character ID of the station
- **year** (*int*) – full year
- **fr** (*int, optional*) – GPS frequency. Currently only supports l2c, which is frequency 20.
- **min\_tracks** (*int, optional*) – number of minimum tracks needed in order to keep the average RH

#### Returns

- *File with columns*
- *index, mean reflector\_heights, satellite, average\_azimuth, number of reflector heights in average, min azimuth, max azimuth*
- *Saves to \$REFL\_CODE/input/<station>\_phaseRH.txt*

### gnssrefl.xyz2llh module

`gnssrefl.xyz2llh.main()`

Converts Cartesian coordinates to latitude, longitude, ellipsoidal height. Prints to screen

#### Example

`xyz2llh -1283634.1615 -4726427.8931 4074798.0429`

returns 39.949492042 -105.194266387 1728.856

#### Parameters

- **x** (*float*) – X coordinate (m)
- **y** (*float*) – Y coordinate (m)
- **z** (*float*) – Z coordinate (m)

### gnssrefl.ydoy module

`gnssrefl.ydoy.main()`

converts year/day of year to month and day. prints to the screen

#### Parameters

- **year** (*int*) – full year
- **doy** (*int*) – day of year

#### Returns

- **month** (*int*)
- **day** (*int*)

### gnssrefl.ymd module

converts ymd to doy Updated: April 3, 2019

`gnssrefl.ymd.main()`

converts year month day to day of year and prints it to the screen Also does MJD for fun.

#### Parameters

- **year** (*int*) –
- **month** (*int*) –
- **day** (*int*) –

#### Returns

**doy** – three character day of the year

#### Return type

str

---

**Note:** These docs are still under development; feedback is appreciated.

---



## PYTHON MODULE INDEX

### g

- `gnssrefl`, 51
- `gnssrefl.check_rinex_file`, 51
- `gnssrefl.computemplp2`, 52
- `gnssrefl.daily_avg`, 53
- `gnssrefl.daily_avg_cl`, 56
- `gnssrefl.decipher_argt`, 58
- `gnssrefl.download_ioc`, 58
- `gnssrefl.download_noaa`, 59
- `gnssrefl.download_orbits`, 61
- `gnssrefl.download_psm1`, 63
- `gnssrefl.download_rinex`, 63
- `gnssrefl.download_teqc`, 65
- `gnssrefl.download_tides`, 65
- `gnssrefl.download_unr`, 66
- `gnssrefl.download_wsv`, 66
- `gnssrefl.EGM96`, 51
- `gnssrefl.filesizes`, 67
- `gnssrefl.gnssir`, 67
- `gnssrefl.gnssir_cl`, 69
- `gnssrefl.gnssir_input`, 71
- `gnssrefl.gnssir_v2`, 73
- `gnssrefl.gps`, 77
- `gnssrefl.gpsweek`, 111
- `gnssrefl.highrate`, 111
- `gnssrefl.installexe_cl`, 112
- `gnssrefl.invsnr_cl`, 113
- `gnssrefl.invsnr_input`, 115
- `gnssrefl.karnak_libraries`, 115
- `gnssrefl.kelly`, 119
- `gnssrefl.llh2xyz`, 120
- `gnssrefl.make_meta`, 120
- `gnssrefl.nmea2snr`, 122
- `gnssrefl.nmea2snr_cl`, 125
- `gnssrefl.nyquist_cl`, 126
- `gnssrefl.nyquist_libs`, 127
- `gnssrefl.phase_functions`, 127
- `gnssrefl.pickle_dilemma`, 132
- `gnssrefl.prn2gps`, 132
- `gnssrefl.query_unr`, 132
- `gnssrefl.quicklib`, 139
- `gnssrefl.quickLook_cl`, 133

- `gnssrefl.quickLook_function`, 134
- `gnssrefl.quickLook_function2`, 136
- `gnssrefl.quickPhase`, 138
- `gnssrefl.quickplt`, 139
- `gnssrefl.read_snr_files`, 140
- `gnssrefl.refl_zones`, 141
- `gnssrefl.refl_zones_cl`, 145
- `gnssrefl.refraction`, 146
- `gnssrefl.rh_plot`, 148
- `gnssrefl.rinex2snr`, 148
- `gnssrefl.rinex2snr_cl`, 153
- `gnssrefl.rinex3_rinex2`, 156
- `gnssrefl.rinex3_snr`, 156
- `gnssrefl.rinpy`, 156
- `gnssrefl.rt_rinex3_snr`, 159
- `gnssrefl.smoosh`, 159
- `gnssrefl.smoosh_snr`, 159
- `gnssrefl.snow_functions`, 160
- `gnssrefl.snowdepth_cl`, 162
- `gnssrefl.spline_functions`, 163
- `gnssrefl.subdaily`, 170
- `gnssrefl.subdaily_cl`, 176
- `gnssrefl.utils`, 178
- `gnssrefl.veg_multiyr`, 179
- `gnssrefl.vwc`, 179
- `gnssrefl.vwc_cl`, 181
- `gnssrefl.vwc_input`, 182
- `gnssrefl.xyz2llh`, 183
- `gnssrefl.ydoy`, 183
- `gnssrefl.ymd`, 183



## A

gnssrefl.gps.wgs84 attribute), 106  
 angle\_range\_positive() (in module *gnss-refl.nmea2snr*), 122  
 apply\_new\_constraints() (in module *gnss-refl.subdaily*), 170  
 apply\_refraction\_corr() (in module *gnss-refl.gnssir*), 67  
 apply\_refraction\_corr() (in module *gnss-refl.gnssir\_v2*), 73  
 apriori\_file\_exist() (in module *gnss-refl.phase\_functions*), 127  
 apriori\_rh\_file (*gnssrefl.utils.FileTypes attribute*), 178  
 arc\_plots() (in module *gnssrefl.spline\_functions*), 163  
 arc\_scaleF() (in module *gnssrefl.gps*), 78  
 avoid\_cddis() (in module *gnssrefl.gps*), 78  
 azimuth\_angle() (in module *gnssrefl.gps*), 78  
 azimuth\_diff() (in module *gnssrefl.nmea2snr*), 122  
 azimuth\_diff1() (in module *gnssrefl.nmea2snr*), 123  
 azimuth\_diff2() (in module *gnssrefl.nmea2snr*), 123  
 azimuth\_mean() (in module *gnssrefl.nmea2snr*), 123

## B

back2thefuture() (in module *gnssrefl.gps*), 79  
 bei\_L2 (*gnssrefl.gps.constants attribute*), 82  
 bei\_L5 (*gnssrefl.gps.constants attribute*), 82  
 bei\_L6 (*gnssrefl.gps.constants attribute*), 82  
 bei\_L7 (*gnssrefl.gps.constants attribute*), 82  
 bfg\_data() (in module *gnssrefl.gps*), 79  
 bfg\_password() (in module *gnssrefl.gps*), 79  
 big\_Disk\_in\_DC\_hourly() (in module *gnssrefl.gps*), 79  
 big\_Disk\_work\_hard() (in module *gnssrefl.gps*), 79  
 binary() (in module *gnssrefl.gps*), 80  
 bkg\_highrate() (in module *gnssrefl.highrate*), 111

## C

c (*gnssrefl.gps.constants attribute*), 82  
 c (*gnssrefl.rinex2snr.constants attribute*), 148  
 calcAzEl\_new() (in module *gnssrefl.refl\_zones*), 142

calcAzEl\_newish() (in module *gnssrefl.refl\_zones*), 142  
 cdate2nums() (in module *gnssrefl.gps*), 80  
 cdate2yday() (in module *gnssrefl.gps*), 80  
 cddis\_download\_2022B() (in module *gnssrefl.gps*), 80  
 cddis\_download\_2022B\_new() (in module *gnss-refl.gps*), 80  
 cddis\_highrate() (in module *gnssrefl.highrate*), 111  
 cddis\_password() (in module *gnssrefl.gps*), 80  
 cddis\_restriction() (in module *gnssrefl.gps*), 80  
 char\_month\_converter() (in module *gnssrefl.gps*), 81  
 check\_azim\_compliance() (in module *gnss-refl.gnssir\_v2*), 73  
 check\_directories() (in module *gnss-refl.computemp1mp2*), 52  
 check\_envron\_variables() (in module *gnss-refl.gps*), 81  
 check\_inputs() (in module *gnssrefl.gps*), 81  
 check\_l2() (in module *gnssrefl.check\_rinex\_file*), 51  
 check\_navexistence() (in module *gnssrefl.gps*), 82  
 check\_offsets() (in module *gnssrefl.make\_meta*), 120  
 check\_rinex\_file() (in module *gnss-refl.check\_rinex\_file*), 51  
 checkEGM() (in module *gnssrefl.gps*), 81  
 checkexist() (in module *gnssrefl.installexe\_cl*), 112  
 checkFiles() (in module *gnssrefl.gps*), 81  
 colorful() (in module *gnssrefl.quickLook\_function2*), 136  
 compress\_snr\_files() (in module *gnss-refl.read\_snr\_files*), 140  
 confused\_obstimes() (in module *gnssrefl.gps*), 82  
 constants (class in *gnssrefl.gps*), 82  
 constants (class in *gnssrefl.rinex2snr*), 148  
 conv2snr() (in module *gnssrefl.rinex2snr*), 148  
 convert\_phase() (in module *gnssrefl.phase\_functions*), 127  
 corr\_el\_angles() (in module *gnssrefl.refraction*), 146

## D

daily\_avg() (in module *gnssrefl.daily\_avg\_cl*), 56  
 daily\_avg\_phase\_results (*gnssrefl.utils.FileTypes attribute*), 178

- daily\_avg\_stat\_plots() (in module gnss-refl.daily\_avg), 53
- daily\_phase\_plot() (in module gnss-refl.phase\_functions), 128
- datetime2gps() (in module gnssrefl.spline\_functions), 164
- dec31() (in module gnssrefl.gps), 83
- decipher\_argt() (in module gnssrefl.decipher\_argt), 58
- define\_and\_xz\_snr() (in module gnssrefl.gps), 83
- define\_inputfile() (in module gnss-refl.spline\_functions), 164
- define\_quick\_filename() (in module gnssrefl.gps), 83
- diffraction\_correction() (in module gnssrefl.gps), 84
- directory (gnssrefl.utils.FileTypes attribute), 178
- download\_chmod\_move() (in module gnss-refl.installexe\_cl), 112
- download\_ioc() (in module gnssrefl.download\_ioc), 58
- download\_noaa() (in module gnssrefl.download\_noaa), 59
- download\_orbits() (in module gnss-refl.download\_orbits), 61
- download\_prn\_gps() (in module gnssrefl.prn2gps), 132
- download\_psmsl() (in module gnss-refl.download\_psmsl), 63
- download\_rinex() (in module gnss-refl.download\_rinex), 63
- download\_teqc() (in module gnssrefl.download\_teqc), 65
- download\_tides() (in module gnss-refl.download\_tides), 65
- download\_unr() (in module gnssrefl.download\_unr), 66
- download\_wsv() (in module gnssrefl.download\_wsv), 66
- doy2ymd() (in module gnssrefl.gps), 84
- ## E
- e (gnssrefl.gps.wgs84 attribute), 106
- EGM96geoid (class in gnssrefl.EGM96), 51
- elev\_angle() (in module gnssrefl.gps), 84
- elev\_limits() (in module gnssrefl.nmea2snr), 123
- elev\_limits() (in module gnssrefl.rinex2snr), 149
- extract\_snr() (in module gnssrefl.rinex2snr), 149
- ## F
- f (gnssrefl.gps.wgs84 attribute), 106
- fbias\_daily\_avg() (in module gnssrefl.daily\_avg), 54
- fdoy2mjd() (in module gnssrefl.gps), 85
- FileManagement (class in gnssrefl.utils), 178
- filename\_plus() (in module gnss-refl.karnak\_libraries), 115
- FileTypes (class in gnssrefl.utils), 178
- filter\_out\_snow() (in module gnss-refl.phase\_functions), 128
- final\_gfz\_orbits() (in module gnssrefl.gps), 85
- find\_mgnss\_satlist() (in module gnssrefl.gnssir\_v2), 73
- find\_satlist\_wdate() (in module gnssrefl.gps), 85
- find\_start\_stop() (in module gnss-refl.download\_ioc), 59
- findConstell() (in module gnssrefl.gps), 85
- fix\_angle\_azimuth() (in module gnssrefl.nmea2snr), 123
- fL1 (gnssrefl.gps.constants attribute), 82
- fL2 (gnssrefl.gps.constants attribute), 82
- fL5 (gnssrefl.gps.constants attribute), 82
- flipit() (in module gnssrefl.subdaily), 171
- fract\_to\_obstimes() (in module gnssrefl.subdaily), 171
- freq\_out() (in module gnssrefl.gps), 86
- freq\_out() (in module gnssrefl.spline\_functions), 164
- FresnelZone() (in module gnssrefl.refl\_zones), 141
- ftitle() (in module gnssrefl.gps), 86
- ## G
- ga\_highrate() (in module gnssrefl.gps), 86
- ga\_stuff() (in module gnssrefl.karnak\_libraries), 116
- ga\_stuff\_highrate() (in module gnss-refl.karnak\_libraries), 116
- gal\_L1 (gnssrefl.gps.constants attribute), 82
- gal\_L5 (gnssrefl.gps.constants attribute), 82
- gal\_L6 (gnssrefl.gps.constants attribute), 82
- gal\_L7 (gnssrefl.gps.constants attribute), 82
- gal\_L8 (gnssrefl.gps.constants attribute), 82
- gbm\_orbits\_direct() (in module gnssrefl.gps), 86
- geoidCorrection() (in module gnssrefl.gps), 87
- get\_cddis\_navfile() (in module gnssrefl.gps), 87
- get\_coords() (in module gnssrefl.make\_meta), 120
- get\_es\_sdk\_headers() (in module gnss-refl.make\_meta), 120
- get\_esa\_navfile() (in module gnssrefl.gps), 87
- get\_file\_path() (gnssrefl.utils.FileManagement method), 178
- get\_files() (in module gnssrefl.computemp1mp2), 52
- get\_local\_rinexfile() (in module gnss-refl.rinex2snr), 149
- get\_noaa\_obstimes() (in module gnssrefl.gps), 88
- get\_noaa\_obstimes\_plus() (in module gnssrefl.gps), 88
- get\_obstimes() (in module gnssrefl.gps), 88
- get\_obstimes\_plus() (in module gnssrefl.gps), 88
- get\_ofac\_hifac() (in module gnssrefl.gps), 88
- get\_ofac\_hifac() (in module gnss-refl.spline\_functions), 164
- get\_orbits\_setexe() (in module gnssrefl.gps), 89
- get\_sopac\_navfile() (in module gnssrefl.gps), 89



---

```

get_sopac_navfile_cron() (in module gnssrefl.gps),
    89
getMJD() (in module gnssrefl.gps), 87
getnavfile() (in module gnssrefl.gps), 89
getnavfile_archive() (in module gnssrefl.gps), 90
getrinexversion() (in module gnssrefl.rinpy), 156
getseries() (in module gnssrefl.gps), 90
getsp3file() (in module gnssrefl.gps), 90
getsp3file_flex() (in module gnssrefl.gps), 90
getsp3file_mgx() (in module gnssrefl.gps), 91
gfz_version() (in module gnssrefl.gps), 91
glonass_channels() (in module gnssrefl.gps), 91
glonasswlen() (in module gnssrefl.spline_functions),
    164
gnssir() (in module gnssrefl.gnssir_cl), 69
gnssir_guts() (in module gnssrefl.gnssir), 67
gnssir_guts_v2() (in module gnssrefl.gnssir_v2), 73
gnssrefl
    module, 51
gnssrefl.check_rinex_file
    module, 51
gnssrefl.computemplp2
    module, 52
gnssrefl.daily_avg
    module, 53
gnssrefl.daily_avg_cl
    module, 56
gnssrefl.decipher_argt
    module, 58
gnssrefl.download_ioc
    module, 58
gnssrefl.download_noaa
    module, 59
gnssrefl.download_orbits
    module, 61
gnssrefl.download_psm1
    module, 63
gnssrefl.download_rinex
    module, 63
gnssrefl.download_teqc
    module, 65
gnssrefl.download_tides
    module, 65
gnssrefl.download_unr
    module, 66
gnssrefl.download_wsv
    module, 66
gnssrefl.EGM96
    module, 51
gnssrefl.filesizes
    module, 67
gnssrefl.gnssir
    module, 67
gnssrefl.gnssir_cl
    module, 69
gnssrefl.gnssir_input
    module, 71
gnssrefl.gnssir_v2
    module, 73
gnssrefl.gps
    module, 77
gnssrefl.gpsweek
    module, 111
gnssrefl.highrate
    module, 111
gnssrefl.installexe_cl
    module, 112
gnssrefl.invsnr_cl
    module, 113
gnssrefl.invsnr_input
    module, 115
gnssrefl.karnak_libraries
    module, 115
gnssrefl.kelly
    module, 119
gnssrefl.llh2xyz
    module, 120
gnssrefl.make_meta
    module, 120
gnssrefl.nmea2snr
    module, 122
gnssrefl.nmea2snr_cl
    module, 125
gnssrefl.nyquist_cl
    module, 126
gnssrefl.nyquist_libs
    module, 127
gnssrefl.phase_functions
    module, 127
gnssrefl.pickle_dilemma
    module, 132
gnssrefl.prn2gps
    module, 132
gnssrefl.query_unr
    module, 132
gnssrefl.quicklib
    module, 139
gnssrefl.quickLook_cl
    module, 133
gnssrefl.quickLook_function
    module, 134
gnssrefl.quickLook_function2
    module, 136
gnssrefl.quickPhase
    module, 138
gnssrefl.quickplt
    module, 139
gnssrefl.read_snr_files

```

module, 140  
 gnssrefl.refl\_zones  
   module, 141  
 gnssrefl.refl\_zones\_cl  
   module, 145  
 gnssrefl.refraction  
   module, 146  
 gnssrefl.rh\_plot  
   module, 148  
 gnssrefl.rinex2snr  
   module, 148  
 gnssrefl.rinex2snr\_cl  
   module, 153  
 gnssrefl.rinex3\_rinex2  
   module, 156  
 gnssrefl.rinex3\_snr  
   module, 156  
 gnssrefl.rinpy  
   module, 156  
 gnssrefl.rt\_rinex3\_snr  
   module, 159  
 gnssrefl.smoosh  
   module, 159  
 gnssrefl.smoosh\_snr  
   module, 159  
 gnssrefl.snow\_functions  
   module, 160  
 gnssrefl.snowdepth\_cl  
   module, 162  
 gnssrefl.spline\_functions  
   module, 163  
 gnssrefl.subdaily  
   module, 170  
 gnssrefl.subdaily\_cl  
   module, 176  
 gnssrefl.utils  
   module, 178  
 gnssrefl.veg\_multiyr  
   module, 179  
 gnssrefl.vwc  
   module, 179  
 gnssrefl.vwc\_cl  
   module, 181  
 gnssrefl.vwc\_input  
   module, 182  
 gnssrefl.xyz2llh  
   module, 183  
 gnssrefl.ydoy  
   module, 183  
 gnssrefl.ymd  
   module, 183  
 gnssSNR\_version() (in module gnssrefl.gps), 91  
 go\_from\_crxgz\_to\_rnx() (in module gnss-  
   refl.rinex2snr), 149

gogetit() (in module gnssrefl.karnak\_libraries), 116  
 goodbad() (in module gnssrefl.quickLook\_function), 134  
 goodbad() (in module gnssrefl.quickLook\_function2),  
   136  
 gps2datenum() (in module gnssrefl.spline\_functions),  
   165  
 gps2datetime() (in module gnssrefl.spline\_functions),  
   165  
 gpsSNR\_version() (in module gnssrefl.gps), 91  
 gpt2\_1w() (in module gnssrefl.refraction), 146  
 gsi\_data() (in module gnssrefl.karnak\_libraries), 116

## H

hatanaka\_version() (in module gnssrefl.gps), 92  
 hatanaka\_warning() (in module gnssrefl.gps), 92  
 height() (gnssrefl.EGM96.EGM96geoid method), 51  
 highrate\_nz() (in module gnssrefl.gps), 92

## I

ign\_orbits() (in module gnssrefl.gps), 92  
 ign\_rinex3() (in module gnssrefl.gps), 92  
 igsname() (in module gnssrefl.gps), 93  
 in\_winter() (in module gnssrefl.veg\_multiyr), 179  
 inout() (in module gnssrefl.gps), 93  
 installexe() (in module gnssrefl.installexe\_cl), 112  
 invsnr() (in module gnssrefl.invsnr\_cl), 113  
 invsnr\_header() (in module gnssrefl.spline\_functions),  
   165  
 invsnr\_input() (in module gnssrefl.invsnr\_input), 115  
 is\_it\_legal() (in module gnssrefl.gps), 93

## J

just\_bkg() (in module gnssrefl.karnak\_libraries), 117

## K

kgpsweek() (in module gnssrefl.gps), 93  
 kgpsweekCC() (in module gnssrefl.gps), 94  
 kristine\_dictionary() (in module gnss-  
   refl.spline\_functions), 165

## L

l2c\_l5\_list() (in module gnssrefl.gps), 94  
 l2c\_l5\_list() (in module gnssrefl.spline\_functions),  
   165  
 llh2xyz() (in module gnssrefl.gps), 94  
 load\_avg\_phase() (in module gnss-  
   refl.phase\_functions), 128  
 load\_sat\_phase() (in module gnss-  
   refl.phase\_functions), 129  
 loadrinexfromnpz() (in module gnssrefl.rinpy), 156  
 loadsnrfile() (in module gnssrefl.spline\_functions),  
   165  
 local\_update\_plot() (in module gnssrefl.gnssir), 67

`local_update_plot()` (in module `gnssrefl.gnssir_v2`), 74  
`look_for_pickle_file()` (in module `gnssrefl.refraction`), 147  
`low_pct()` (in module `gnssrefl.phase_functions`), 129  
`LSPresult_name()` (in module `gnssrefl.gps`), 77

## M

`main()` (in module `gnssrefl.check_rinex_file`), 52  
`main()` (in module `gnssrefl.computemp1mp2`), 52  
`main()` (in module `gnssrefl.daily_avg_cl`), 57  
`main()` (in module `gnssrefl.download_orbits`), 62  
`main()` (in module `gnssrefl.download_rinex`), 64  
`main()` (in module `gnssrefl.download_teqc`), 65  
`main()` (in module `gnssrefl.download_tides`), 66  
`main()` (in module `gnssrefl.download_unr`), 66  
`main()` (in module `gnssrefl.download_wsv`), 66  
`main()` (in module `gnssrefl.filesizes`), 67  
`main()` (in module `gnssrefl.gnssir_cl`), 70  
`main()` (in module `gnssrefl.gnssir_input`), 71  
`main()` (in module `gnssrefl.gpsweek`), 111  
`main()` (in module `gnssrefl.installexe_cl`), 113  
`main()` (in module `gnssrefl.invsnr_cl`), 114  
`main()` (in module `gnssrefl.invsnr_input`), 115  
`main()` (in module `gnssrefl.llh2xyz`), 120  
`main()` (in module `gnssrefl.make_meta`), 121  
`main()` (in module `gnssrefl.nmea2snr_cl`), 125  
`main()` (in module `gnssrefl.nyquist_cl`), 126  
`main()` (in module `gnssrefl.pickle_dilemma`), 132  
`main()` (in module `gnssrefl.prn2gps`), 132  
`main()` (in module `gnssrefl.query_unr`), 132  
`main()` (in module `gnssrefl.quickLook_cl`), 133  
`main()` (in module `gnssrefl.quickPhase`), 138  
`main()` (in module `gnssrefl.quickplt`), 139  
`main()` (in module `gnssrefl.refl_zones_cl`), 145  
`main()` (in module `gnssrefl.rh_plot`), 148  
`main()` (in module `gnssrefl.rinex2snr_cl`), 153  
`main()` (in module `gnssrefl.rinex3_rinex2`), 156  
`main()` (in module `gnssrefl.rinex3_snr`), 156  
`main()` (in module `gnssrefl.rt_rinex3_snr`), 159  
`main()` (in module `gnssrefl.smoosh`), 159  
`main()` (in module `gnssrefl.smoosh_snr`), 159  
`main()` (in module `gnssrefl.snowdepth_cl`), 162  
`main()` (in module `gnssrefl.subdaily_cl`), 176  
`main()` (in module `gnssrefl.veg_multiyr`), 179  
`main()` (in module `gnssrefl.vwc`), 179  
`main()` (in module `gnssrefl.vwc_cl`), 181  
`main()` (in module `gnssrefl.vwc_input`), 182  
`main()` (in module `gnssrefl.xyz2llh`), 183  
`main()` (in module `gnssrefl.ydoy`), 183  
`main()` (in module `gnssrefl.ymd`), 183  
`make_azim_choices()` (in module `gnssrefl.gps`), 94  
`make_FZ_kml()` (in module `gnssrefl.refl_zones`), 143  
`make_gnssir_input()` (in module `gnssrefl.gnssir_input`), 71  
`make_json` (`gnssrefl.utils.FileTypes` attribute), 179  
`make_meta()` (in module `gnssrefl.make_meta`), 121  
`make_nav_dirs()` (in module `gnssrefl.gps`), 95  
`make_rinex2_ofiles()` (in module `gnssrefl.karnak_libraries`), 117  
`make_snow_filter()` (in module `gnssrefl.phase_functions`), 129  
`make_snrdir()` (in module `gnssrefl.gps`), 95  
`make_wavelength_column()` (in module `gnssrefl.spline_functions`), 166  
`makeEllipse_latlon()` (in module `gnssrefl.refl_zones`), 142  
`makeFresnelEllipse()` (in module `gnssrefl.refl_zones`), 143  
`mergerinexfiles()` (in module `gnssrefl.rinpy`), 157  
`meta_man_input()` (in module `gnssrefl.make_meta`), 121  
`mirror_plot()` (in module `gnssrefl.subdaily`), 171  
`mjd()` (in module `gnssrefl.gps`), 95  
`mjd_more()` (in module `gnssrefl.gps`), 95  
`mjd_to_date()` (in module `gnssrefl.gps`), 95  
module  
  `gnssrefl`, 51  
  `gnssrefl.check_rinex_file`, 51  
  `gnssrefl.computemp1mp2`, 52  
  `gnssrefl.daily_avg`, 53  
  `gnssrefl.daily_avg_cl`, 56  
  `gnssrefl.decipher_argt`, 58  
  `gnssrefl.download_ioc`, 58  
  `gnssrefl.download_noaa`, 59  
  `gnssrefl.download_orbits`, 61  
  `gnssrefl.download_psms1`, 63  
  `gnssrefl.download_rinex`, 63  
  `gnssrefl.download_teqc`, 65  
  `gnssrefl.download_tides`, 65  
  `gnssrefl.download_unr`, 66  
  `gnssrefl.download_wsv`, 66  
  `gnssrefl.EGM96`, 51  
  `gnssrefl.filesizes`, 67  
  `gnssrefl.gnssir`, 67  
  `gnssrefl.gnssir_cl`, 69  
  `gnssrefl.gnssir_input`, 71  
  `gnssrefl.gnssir_v2`, 73  
  `gnssrefl.gps`, 77  
  `gnssrefl.gpsweek`, 111  
  `gnssrefl.highrate`, 111  
  `gnssrefl.installexe_cl`, 112  
  `gnssrefl.invsnr_cl`, 113  
  `gnssrefl.invsnr_input`, 115  
  `gnssrefl.karnak_libraries`, 115  
  `gnssrefl.kelly`, 119  
  `gnssrefl.llh2xyz`, 120

gnssrefl.make\_meta, 120  
 gnssrefl.nmea2snr, 122  
 gnssrefl.nmea2snr\_cl, 125  
 gnssrefl.nyquist\_cl, 126  
 gnssrefl.nyquist\_libs, 127  
 gnssrefl.phase\_functions, 127  
 gnssrefl.pickle\_dilemma, 132  
 gnssrefl.prn2gps, 132  
 gnssrefl.query\_unr, 132  
 gnssrefl.quicklib, 139  
 gnssrefl.quickLook\_cl, 133  
 gnssrefl.quickLook\_function, 134  
 gnssrefl.quickLook\_function2, 136  
 gnssrefl.quickPhase, 138  
 gnssrefl.quickplt, 139  
 gnssrefl.read\_snr\_files, 140  
 gnssrefl.refl\_zones, 141  
 gnssrefl.refl\_zones\_cl, 145  
 gnssrefl.refraction, 146  
 gnssrefl.rh\_plot, 148  
 gnssrefl.rinex2snr, 148  
 gnssrefl.rinex2snr\_cl, 153  
 gnssrefl.rinex3\_rinex2, 156  
 gnssrefl.rinex3\_snr, 156  
 gnssrefl.rinpy, 156  
 gnssrefl.rt\_rinex3\_snr, 159  
 gnssrefl.smoosh, 159  
 gnssrefl.smoosh\_snr, 159  
 gnssrefl.snow\_functions, 160  
 gnssrefl.snowdepth\_cl, 162  
 gnssrefl.spline\_functions, 163  
 gnssrefl.subdaily, 170  
 gnssrefl.subdaily\_cl, 176  
 gnssrefl.utils, 178  
 gnssrefl.veg\_multiyr, 179  
 gnssrefl.vwc, 179  
 gnssrefl.vwc\_cl, 181  
 gnssrefl.vwc\_input, 182  
 gnssrefl.xyz2llh, 183  
 gnssrefl.ydoy, 183  
 gnssrefl.ymd, 183  
 month\_converter() (in module gnssrefl.gps), 96  
 more\_confused\_obstimes() (in module gnssrefl.gps), 96  
 mpfile\_unavco() (in module gnssrefl.download\_teqc), 65  
 mu (gnssrefl.gps.constants attribute), 83  
 mu (gnssrefl.rinex2snr.constants attribute), 148  
 multimonthdownload() (in module gnssrefl.download\_noaa), 59  
 my\_percentile() (in module gnssrefl.subdaily), 171  
 myfavoritegpsobs() (in module gnssrefl.gps), 96  
 myfavoriteobs() (in module gnssrefl.gps), 96  
 myfindephem() (in module gnssrefl.gps), 96

myreadnav() (in module gnssrefl.gps), 96

myscan() (in module gnssrefl.gps), 96

## N

nav\_name() (in module gnssrefl.gps), 96

navfile\_retrieve() (in module gnssrefl.gps), 97

navorbis() (in module gnssrefl.rinex2snr), 149

new\_azel() (in module gnssrefl.decipher\_argt), 58

new\_rinex3\_rinex2() (in module gnssrefl.gps), 97

new\_rise\_set() (in module gnssrefl.gnssir\_v2), 75

new\_rise\_set\_again() (in module gnssrefl.gnssir\_v2), 75

newchip\_gfzrn() (in module gnssrefl.installexe\_cl), 113

newchip\_hatanaka() (in module gnssrefl.installexe\_cl), 113

newvegplot() (in module gnssrefl.veg\_multiyr), 179

nextdoy() (in module gnssrefl.gps), 97

nicerTime() (in module gnssrefl.gps), 97

NMEA2SNR() (in module gnssrefl.nmea2snr), 122

noaa2me() (in module gnssrefl.download\_noaa), 60

noaa\_command() (in module gnssrefl.download\_noaa), 60

norm() (in module gnssrefl.gps), 98

normAmp() (in module gnssrefl.phase\_functions), 130

numsats\_plot() (in module gnssrefl.subdaily), 171

ny\_plot() (in module gnssrefl.nyquist\_libs), 127

nyquist() (in module gnssrefl.nyquist\_cl), 126

nyquist\_simple() (in module gnssrefl.refl\_zones), 143

## O

omegaEarth (gnssrefl.gps.constants attribute), 83

omegaEarth (gnssrefl.rinex2snr.constants attribute), 148

onesat\_freq\_check() (in module gnssrefl.gnssir), 68

onesat\_freq\_check() (in module gnssrefl.gnssir\_v2), 75

open\_outputfile() (in module gnssrefl.gps), 98

open\_plot() (in module gnssrefl.gps), 98

orbfile\_cddis() (in module gnssrefl.gps), 98

output\_names() (in module gnssrefl.subdaily), 172

## P

parse\_arguments() (in module gnssrefl.daily\_avg\_cl), 57

parse\_arguments() (in module gnssrefl.download\_orbits), 62

parse\_arguments() (in module gnssrefl.download\_rinex), 64

parse\_arguments() (in module gnssrefl.download\_teqc), 65

parse\_arguments() (in module gnssrefl.download\_tides), 66

parse\_arguments() (in module gnssrefl.download\_unr), 66



- parse\_arguments() (in module gnssrefl.download\_wsv), 67  
 parse\_arguments() (in module gnssrefl.gnssir\_cl), 70  
 parse\_arguments() (in module gnssrefl.gnssir\_input), 72  
 parse\_arguments() (in module gnssrefl.installexe\_cl), 113  
 parse\_arguments() (in module gnssrefl.invsnr\_cl), 114  
 parse\_arguments() (in module gnssrefl.invsnr\_input), 115  
 parse\_arguments() (in module gnssrefl.make\_meta), 122  
 parse\_arguments() (in module gnssrefl.nyquist\_cl), 126  
 parse\_arguments() (in module gnssrefl.quickLook\_cl), 133  
 parse\_arguments() (in module gnssrefl.quickPhase), 138  
 parse\_arguments() (in module gnssrefl.refl\_zones\_cl), 145  
 parse\_arguments() (in module gnssrefl.rh\_plot), 148  
 parse\_arguments() (in module gnssrefl.rinex2snr\_cl), 153  
 parse\_arguments() (in module gnssrefl.snowdepth\_cl), 162  
 parse\_arguments() (in module gnssrefl.subdaily\_cl), 176  
 parse\_arguments() (in module gnssrefl.vwc), 179  
 parse\_arguments() (in module gnssrefl.vwc\_cl), 181  
 parse\_arguments() (in module gnssrefl.vwc\_input), 182  
 phase\_file(gnssrefl.utils.FileTypes attribute), 179  
 phase\_tracks() (in module gnssrefl.phase\_functions), 130  
 pickup\_files\_nyquist() (in module gnssrefl.nyquist\_libs), 127  
 pickup\_from\_noaa() (in module gnssrefl.download\_noaa), 60  
 plot2screen() (in module gnssrefl.gnssir), 68  
 plot2screen() (in module gnssrefl.gnssir\_v2), 76  
 plot\_tracks() (in module gnssrefl.spline\_functions), 166  
 prevdoy() (in module gnssrefl.gps), 99  
 print\_archives() (in module gnssrefl.rinex2snr), 150  
 print\_badpoints() (in module gnssrefl.subdaily), 172  
 print\_file\_stats() (in module gnssrefl.gps), 99  
 processrinexfile() (in module gnssrefl.rinpy), 157  
 propagate() (in module gnssrefl.gps), 99
- ## Q
- queryUNR\_modern() (in module gnssrefl.gps), 99  
 quick\_plot() (in module gnssrefl.gps), 99  
 quick\_raw() (in module gnssrefl.daily\_avg), 54  
 quickazel() (in module gnssrefl.gps), 99  
 quicklook() (in module gnssrefl.quickLook\_cl), 133  
 quickLook\_function() (in module gnssrefl.quickLook\_function), 134  
 quickLook\_function() (in module gnssrefl.quickLook\_function2), 136  
 quickname() (in module gnssrefl.nmea2snr), 123  
 quickname() (in module gnssrefl.rinex2snr), 150  
 quickp() (in module gnssrefl.gps), 99  
 quickphase() (in module gnssrefl.quickPhase), 138  
 quickTr() (in module gnssrefl.subdaily), 172
- ## R
- rapid\_gfz\_orbits() (in module gnssrefl.gps), 99  
 read\_4by5() (in module gnssrefl.refraction), 147  
 read\_apriori\_rh() (in module gnssrefl.phase\_functions), 130  
 read\_file() (gnssrefl.utils.FileManagement method), 178  
 read\_files() (in module gnssrefl.gps), 100  
 read\_files\_in\_dir() (in module gnssrefl.utils), 179  
 read\_jpl\_file() (in module gnssrefl.prn2gps), 132  
 read\_json\_file() (in module gnssrefl.gnssir), 68  
 read\_json\_file() (in module gnssrefl.gnssir\_v2), 76  
 read\_nmea() (in module gnssrefl.nmea2snr), 124  
 read\_one\_snr() (in module gnssrefl.read\_snr\_files), 140  
 read\_simon\_williams() (in module gnssrefl.gps), 100  
 read\_snr() (in module gnssrefl.gnssir\_v2), 76  
 read\_snr\_multiday() (in module gnssrefl.read\_snr\_files), 141  
 read\_snr\_simple() (in module gnssrefl.quickLook\_function), 135  
 read\_sp3() (in module gnssrefl.gps), 100  
 read\_sp3file() (in module gnssrefl.gps), 100  
 read\_the\_orbits() (in module gnssrefl.nyquist\_libs), 127  
 readheader() (in module gnssrefl.rinpy), 158  
 readin\_and\_plot() (in module gnssrefl.subdaily), 173  
 readin\_plot\_daily() (in module gnssrefl.daily\_avg), 54  
 readklsnrtxt() (in module gnssrefl.spline\_functions), 166  
 readoutmp() (in module gnssrefl.computemp1mp2), 52  
 ReadRecAnt() (in module gnssrefl.computemp1mp2), 52  
 readSNRval() (in module gnssrefl.rinex2snr), 150  
 readWrite\_gpt2\_1w() (in module gnssrefl.refraction), 147  
 reflzones() (in module gnssrefl.refl\_zones\_cl), 145  
 removeDC() (in module gnssrefl.gps), 100  
 residuals\_cubspl\_js() (in module gnssrefl.spline\_functions), 166  
 residuals\_cubspl\_spectral() (in module gnssrefl.spline\_functions), 167  
 result\_directories() (in module gnssrefl.gps), 101

rewrite\_azel() (in module gnssrefl.gnssir\_v2), 76  
 rewrite\_tseries() (in module gnssrefl.gps), 101  
 rewrite\_tseries\_igs() (in module gnssrefl.gps), 101  
 rewrite\_tseries\_wrapids() (in module gnssrefl.gps), 101  
 rewrite\_UNR\_highrate() (in module gnssrefl.gps), 101  
 rh\_plot() (in module gnssrefl.rh\_plot), 148  
 rh\_plots() (in module gnssrefl.subdaily), 173  
 rhdot\_correction2() (in module gnssrefl.subdaily), 174  
 rhdot\_plots() (in module gnssrefl.subdaily), 174  
 rinex2\_highrate() (in module gnssrefl.karnak\_libraries), 117  
 rinex2names() (in module gnssrefl.karnak\_libraries), 117  
 rinex2snr() (in module gnssrefl.rinex2snr\_cl), 153  
 rinex3\_nav() (in module gnssrefl.gps), 102  
 rinex\_ga\_highrate() (in module gnssrefl.gps), 102  
 rinex\_jp() (in module gnssrefl.gps), 102  
 rinex\_name() (in module gnssrefl.gps), 102  
 rinex\_nrcan\_highrate() (in module gnssrefl.gps), 102  
 rinex\_unavco() (in module gnssrefl.gps), 102  
 rinex\_unavco\_highrate() (in module gnssrefl.gps), 103  
 RinexError, 156  
 rising\_setting\_new() (in module gnssrefl.refl\_zones), 143  
 rnex2snr() (in module gnssrefl.rinex2snr), 151  
 rot3() (in module gnssrefl.gps), 103  
 run\_nmea2snr() (in module gnssrefl.nmea2snr), 124  
 run\_rinex2snr() (in module gnssrefl.rinex2snr), 151  
 run\_teqc() (in module gnssrefl.computemp1mp2), 52

## S

satfreq2waveL() (in module gnssrefl.spline\_functions), 167  
 satorb() (in module gnssrefl.rinex2snr), 152  
 satorb\_prop() (in module gnssrefl.rinex2snr), 152  
 satorb\_prop\_sp3() (in module gnssrefl.rinex2snr), 152  
 save\_lsp\_results() (in module gnssrefl.spline\_functions), 167  
 save\_plot() (in module gnssrefl.gps), 103  
 save\_reflzone\_orbits() (in module gnssrefl.refl\_zones), 144  
 saverinextonpz() (in module gnssrefl.rinpy), 158  
 separateobservables() (in module gnssrefl.rinpy), 158  
 serial\_cddis\_files() (in module gnssrefl.karnak\_libraries), 118  
 set\_azlist\_multi\_regions() (in module gnssrefl.refl\_zones), 144

set\_final\_azlist() (in module gnssrefl.refl\_zones), 144  
 set\_labels() (in module gnssrefl.quickLook\_function2), 137  
 set\_refraction\_model() (in module gnssrefl.spline\_functions), 167  
 set\_refraction\_params() (in module gnssrefl.gnssir), 68  
 set\_refraction\_params() (in module gnssrefl.gnssir\_v2), 76  
 set\_subdir() (in module gnssrefl.gps), 103  
 set\_system() (in module gnssrefl.refl\_zones), 144  
 sfilename() (in module gnssrefl.computemp1mp2), 53  
 signal2list() (in module gnssrefl.spline\_functions), 168  
 simpleLSP() (in module gnssrefl.spline\_functions), 168  
 smarterWay() (in module gnssrefl.spline\_functions), 168  
 snow\_azimuthal() (in module gnssrefl.snow\_functions), 160  
 snow\_simple() (in module gnssrefl.snow\_functions), 160  
 snowdepth() (in module gnssrefl.snowdepth\_cl), 162  
 snowplot() (in module gnssrefl.snow\_functions), 161  
 snr2arcs() (in module gnssrefl.spline\_functions), 168  
 snr2spline() (in module gnssrefl.spline\_functions), 169  
 snr\_exist() (in module gnssrefl.gps), 103  
 snr\_name() (in module gnssrefl.gps), 104  
 sp3\_name() (in module gnssrefl.gps), 104  
 spline\_in\_out() (in module gnssrefl.subdaily), 175  
 stack\_two\_more() (in module gnssrefl.subdaily), 175  
 store\_orbitfile() (in module gnssrefl.gps), 104  
 store\_snrfile() (in module gnssrefl.gps), 104  
 str2bool() (in module gnssrefl.utils), 179  
 strip\_compute() (in module gnssrefl.gps), 105  
 strip\_rinexfile() (in module gnssrefl.karnak\_libraries), 118  
 subdaily() (in module gnssrefl.subdaily\_cl), 176  
 swapRS() (in module gnssrefl.karnak\_libraries), 118

## T

teqc\_version() (in module gnssrefl.gps), 105  
 test\_func() (in module gnssrefl.phase\_functions), 131  
 test\_func\_new() (in module gnssrefl.phase\_functions), 131  
 the\_kelly\_simple\_way() (in module gnssrefl.kelly), 119  
 the\_makan\_option() (in module gnssrefl.rinex2snr), 153  
 time\_limits() (in module gnssrefl.snow\_functions), 161  
 trans\_time() (in module gnssrefl.quicklib), 139  
 translate\_dates() (in module gnssrefl.gps), 105

`two_stacked_plots()` (in module *gnssrefl.subdaily*), 175

## U

`ultra_gfz_orbits()` (in module *gnssrefl.gps*), 105  
`universal()` (in module *gnssrefl.karnak\_libraries*), 118  
`universal_all()` (in module *gnss-refl.karnak\_libraries*), 118  
`universal_rinex2()` (in module *gnss-refl.karnak\_libraries*), 119  
`UNR_highrate()` (in module *gnssrefl.gps*), 78  
`up()` (in module *gnssrefl.gps*), 106  
`update_plot()` (in module *gnssrefl.gps*), 106  
`update_quick_plot()` (in module *gnssrefl.gps*), 106

## V

`validate_input_datatypes()` (in module *gnss-refl.utils*), 179  
`variableArchives()` (in module *gnssrefl.highrate*), 112  
`vegoutfile()` (in module *gnssrefl.veg\_multiyr*), 179  
`vegplt()` (in module *gnssrefl.computemp1mp2*), 53  
`volumetric_water_content` (*gnssrefl.utils.FileTypes* attribute), 179  
`vwc()` (in module *gnssrefl.vwc*), 179  
`vwc()` (in module *gnssrefl.vwc\_cl*), 181  
`vwc_input()` (in module *gnssrefl.vwc\_input*), 182  
`vwc_plot()` (in module *gnssrefl.phase\_functions*), 131

## W

`warn_and_exit()` (in module *gnssrefl.gps*), 106  
`wbL2` (*gnssrefl.gps.constants* attribute), 83  
`wbL5` (*gnssrefl.gps.constants* attribute), 83  
`wbL6` (*gnssrefl.gps.constants* attribute), 83  
`wbL7` (*gnssrefl.gps.constants* attribute), 83  
`wgL1` (*gnssrefl.gps.constants* attribute), 83  
`wgL5` (*gnssrefl.gps.constants* attribute), 83  
`wgL6` (*gnssrefl.gps.constants* attribute), 83  
`wgL7` (*gnssrefl.gps.constants* attribute), 83  
`wgL8` (*gnssrefl.gps.constants* attribute), 83  
`wgs84` (class in *gnssrefl.gps*), 106  
`whichquad()` (in module *gnssrefl.quickLook\_function2*), 137  
`window_data()` (in module *gnssrefl.gps*), 107  
`window_new()` (in module *gnssrefl.gnssir\_v2*), 76  
`wL1` (*gnssrefl.gps.constants* attribute), 83  
`wL2` (*gnssrefl.gps.constants* attribute), 83  
`wL5` (*gnssrefl.gps.constants* attribute), 83  
`write_avg_phase()` (in module *gnss-refl.phase\_functions*), 131  
`write_coords()` (in module *gnssrefl.refl\_zones*), 145  
`write_out_all()` (in module *gnssrefl.daily\_avg*), 55  
`write_out_data()` (in module *gnss-refl.download\_noaa*), 61

`write_out_header()` (in module *gnssrefl.subdaily*), 175

`write_out_RH_file()` (in module *gnssrefl.daily\_avg*), 55

`write_QC_fails()` (in module *gnssrefl.gps*), 108  
`write_subdaily()` (in module *gnssrefl.subdaily*), 176  
`writejsonfile()` (in module *gnssrefl.subdaily*), 176  
`writeout_azim()` (in module *gnssrefl.snow\_functions*), 161  
`writeout_snowdepth_v0()` (in module *gnss-refl.snow\_functions*), 162  
`writeout_spline_outliers()` (in module *gnss-refl.subdaily*), 176

## X

`xdir` (*gnssrefl.utils.FileManagement* attribute), 178  
`xyz21lh()` (in module *gnssrefl.gps*), 108  
`xyz21lhd()` (in module *gnssrefl.gps*), 108

## Y

`yday2useful()` (in module *gnssrefl.gps*), 108  
`yday2ymd()` (in module *gnssrefl.gps*), 109  
`ydoych()` (in module *gnssrefl.gps*), 109  
`ymd2ch()` (in module *gnssrefl.gps*), 109  
`ymd2doy()` (in module *gnssrefl.gps*), 109  
`ymd_hhmmss()` (in module *gnssrefl.gps*), 110

## Z

`zenithdelay()` (in module *gnssrefl.gps*), 110